

Welcome to the Prosper Planning & Zoning Commission Meeting.

Citizens may watch the meeting live by using the following link: www.prospertx.gov/livemeetings

Addressing the Planning & Zoning Commission:

Those wishing to address the Planning & Zoning Commission must complete the Public Comment Request Form located on the Town's website or in the Council Chambers.

If you are attending in person, please submit this form to the Town Secretary or the person recording the minutes for the Board/Commission prior to the meeting. When called upon, please come to the podium, and state your name and address for the record.

If you are watching online, please submit this form to the Town Secretary prior to 4:00 p.m. on the day of the meeting in order for your comments to be read into the record. The Town assumes no responsibility for technical issues beyond our control.

In compliance with the Texas Open Meetings Act, the Town Council/Board/ Commission may not deliberate or vote on any matter that does not appear on the agenda. The Council/Board/Commission, however, may provide statements of fact regarding the topic, request the topic be included as part of a future meeting, and/or refer the topic to Town Staff for further assistance.

Citizens and other visitors attending Planning & Zoning Commission meetings shall observe the same rules of propriety, decorum, and good conduct applicable to members of the Commission. Any person making personal, impertinent, profane or slanderous remarks or who becomes boisterous while addressing the Commission or while attending the meeting shall be removed from the room, if so directed by the Mayor or presiding officer, and the person shall be barred from further audience before the Commission during that session of the meeting. Disruption of a public meeting could constitute a violation of Section 42.05 of the Texas Penal Code.

- 1. Call to Order / Roll Call.
- 2. Pledge of Allegiance.

CONSENT AGENDA:

Items placed on the Consent Agenda are considered routine in nature and are considered noncontroversial. The Consent Agenda can be acted upon in one motion. Items may be removed from the Consent Agenda by the request of a Commission Member or staff.

- <u>3a.</u> Consider and act upon the minutes from the February 20, 2024, Planning & Zoning Commission work session meeting.
- <u>3b.</u> Consider and act upon the minutes from the February 20, 2024, Planning & Zoning Commission regular meeting.

- <u>3c.</u> Consider and act upon a request for a Final Plat for Star Trail, Phase 17, Block U, Lots 7-27, Block V, Lots 1-12, and Block W, Lots 10-24, on 26.9± acres, located 900± feet north of First Street and 1,200± feet west of Legacy Drive. (DEVAPP-23-0169)
- <u>3d.</u> Consider and act upon a request for a Site Plan for Frontier Retail Center, Block A, Lot 6, on 16.9± acres, located on the south side of Frontier Parkway and 250± feet east of Dallas Parkway. (DEVAPP-23-0182)
- <u>3e.</u> Consider and act upon a request for a Final Plat for Frontier Retail Center, Block A, Lot 6, on 16.9± acres, located on the south side of Frontier Parkway and 250± feet east of Dallas Parkway. (DEVAPP-23-0179)
- <u>3f.</u> Consider and act upon a request for a Façade Plan for Frontier Retail Center, Block A, Lot 6, on 16.9± acres, located on the south side of Frontier Parkway and 250± feet east of Dallas Parkway. (DEVAPP-23-0180)
- <u>3g.</u> Consider and act upon a request for a Site Plan for Parvin Addition, Block 22, Lot 7R, on 0.3± acres, 202 South Parvin Street, located on the northwest corner of Parvin Street and Second Street. (DEVAPP-24-0002)
- <u>3h.</u> Consider and act upon a request for a Site Plan for Prosper High School, 301 Eagle Drive, and Reynolds Middle School, 700 North Coleman Street, Additions, Block 1, Lot 1R-1, on 73.8± acres, located on the southeast corner of Coleman Street and Eagle Lane. (DEVAPP-24-0012)
- <u>3i.</u> Consider and act upon a request for a Replat for Prosper High School, 301 Eagle Drive, and Reynolds Middle School, 700 North Coleman Street, Addition, Block 1, Lot 1R-1, on 73.8± acres, located on the southeast corner of Coleman Street and Eagle Lane. (DEVAPP-24-0014)
- <u>3j.</u> Consider and act upon a request for an Amending Plat for St. Martin de Porres Addition, Block A, Lot 2, on 22.7± acres, located 800± north of University Drive and the east side of Windsong Parkway. (DEVAPP-24-0020)

CITIZEN COMMENTS

The public is invited to address the Commission on any topic. However, the Commission is unable to discuss or take action on any topic not listed on this agenda. Please complete a "Public Comment Request Form" and present it to a Staff member prior to the meeting.

REGULAR AGENDA:

If you wish to address the Commission, please fill out a "Public Comment Request Form" and present it to the Chair, preferably before the meeting begins. Pursuant to Section 551.007 of the Texas Government Code, individuals wishing to address the Planning & Zoning Commission for items listed as public hearings will be recognized when the public hearing is opened. For individuals wishing to speak on a non-public hearing item, they may either address the Commission during the Citizen Comments portion of the meeting or when the item is considered by the Planning & Zoning Commission.

4. Conduct a Public Hearing and consider and act upon a request to rezone 0.3± acres on Prosper Central Addition, Block 1, Lot 1 from Single Family-15 to Planned Development–Downtown Office to allow multifamily, office, and retail uses. (ZONE-23-0029)

- 5. Conduct a Public Hearing and consider and act upon a request to amend the number of contiguous units that constitute a row of Townhomes in Planned Development-111 (PD-111), Ordinance No. 2021-52, located north of US 380 (University Drive) and west of Lakewood Drive. (ZONE-24-0003)
- 6. Review actions taken by the Town Council and possibly direct Town Staff to schedule topic(s) for discussion at a future meeting.
- 7. Adjourn.

CERTIFICATION

I, the undersigned authority, do hereby certify that this Notice of Meeting was posted at Prosper Town Hall, located at 250 W. First Street, Prosper, Texas 75078, a place convenient and readily accessible to the general public at all times, and said Notice was posted by 5:00 p.m., on Friday, March 1, 2024, and remained so posted at least 72 hours before said meeting was convened.

Michelle Lewis Sirianni, Town Secretary

Date Notice Removed

Pursuant to Section 551.071 of the Texas Government Code, the Town Council reserves the right to consult in closed session with its attorney and to receive legal advice regarding any item listed on this agenda.

<u>NOTICE</u>

Pursuant to Town of Prosper Ordinance No. 13-63, all speakers other than Town of Prosper staff are limited to three (3) minutes per person, per item, which may be extended for an additional two (2) minutes with approval of a majority vote of the Town Council.

NOTICE OF ASSISTANCE AT PUBLIC MEETINGS: The Prosper Town Council meetings are wheelchair accessible. For special services or assistance, please contact the Town Secretary's Office at (972) 569-1011 at least 48 hours prior to the meeting time.

MINUTES

PROSPER A Place Where Everyone Matters Prosper Planning & Zoning Commission Work Session Prosper Town Hall Executive Conference Room 250 W. First Street, Prosper, Texas Tuesday, February 20, 2024, 5:30 p.m.

Call to Order / Roll Call

The meeting was called to order at 5:30 p.m.

Commissioners Present: Chair Brandon Daniel, Vice-Chair Damon Jackson, Secretary Cameron Reeves, Sekou Harris, John Hamilton, and Glen Blanscet.

Staff Present: David Hoover, AICP (Director of Development Services), Suzanne Porter, AICP (Planning Manager), Dakari Hill (Senior Planner), and Jerron Hicks (Planner).

Items for Individual Consideration:

- 1. Discuss agenda items on the February 20, 2024, Planning & Zoning Commission agenda.
- 2. Discuss the Work Session format and future discussion topics.

Mrs. Porter and Mr. Hill presented the agenda items for the regular meeting and discussion topics for future work sessions.

The Planning & Zoning Commission discussed the agenda items and discussion topics for future work sessions.

Adjourn.

The meeting was adjourned at 6:00 p.m.

Dakari Hill, Senior Planner

Josh Carson, Secretary

PROSPER A Place Where Everyone Matters

MINUTES Regular Meeting of the Prosper Planning & Zoning Commission Prosper Town Hall Council Chambers 250 W. First Street, Prosper, Texas Tuesday, February 20, 2024, 6:00 p.m.

1. Call to Order / Roll Call

The meeting was called to order at 6:00 p.m.

Commissioners Present: Chair Brandon Daniel, Vice-Chair Damon Jackson, Secretary Josh Carson (arrived at 6:09 p.m.), Cameron Reeves, Sekou Harris, John Hamilton, and Glen Blanscet.

Staff Present: David Hoover, AICP (Director of Development Services), Suzanne Porter, AICP (Planning Manager), Dakari Hill (Senior Planner), and Jerron Hicks (Planner).

2. Recitation of the Pledge of Allegiance.

3. Election of Officers

Commissioner Harris made a motion to nominate Commissioner Carson for Secretary of the Planning & Zoning Commission. The motion was seconded by Vice-Chair Jackson. The motion was carried unanimously by a vote of 6-0.

4. CONSENT AGENDA

- 4a. Consider and act upon the minutes from the January 16, 2024, Planning & Zoning Commission work session.
- 4b. Consider and act upon the minutes from the February 6, 2024, Planning & Zoning Commission work session.
- 4c. Consider and act upon the minutes from the February 6, 2024, Planning & Zoning Commission regular meeting.
- 4d. Consider and act upon a request for a Site Plan for The Offices at Prosper Trail, Phase 2, Block A, Lot 1, on 3.7± acres, located on the northwest corner of Shawnee Trail and Prosper Trail. (DEVAPP-23-0127)
- 4e. Consider and act upon a request for a Final Plat for The Offices at Prosper Trail, Block A, Lot 1, on 7.5± acres, located on the northwest corner of Shawnee Trail and Prosper Trail. (DEVAPP-24-0009)
- 4f. Consider and act upon a request for a Site Plan for Raymond Community Park, Block 1, Lot 1, on 69.5± acres, located on the northwest corner of Coit Road and First Street. (DEVAPP-23-0205)

- 4g. Consider and act upon a request for a Final Plat for Raymond Community Park, Block 1, Lot 1, on 69.5± acres, located on the northwest corner of Coit Road and First Street. (DEVAPP-23-0204)
- 4h. Consider and act upon a request for a Site Plan for Prosper Middle School No. 2 Addition, Block 1, Lot 1R, on 35.0± acres, located on the northeast corner of Coit Road and Richland Boulevard. (DEVAPP-24-0010)

Commissioner Blanscet requested that Item 4g be pulled from the Consent Agenda for further review. Commissioner Hamilton made a motion to approve Items 4a, 4b, 4c, 4d, 4e, 4f, and 4h on the Consent Agenda. The motion was seconded by Commissioner Reeves. The motion was carried unanimously by a vote of 6-0.

Mrs. Porter explained that a deceleration lane on Coit Road for Raymond Community Park would be provided in the future expansion of Coit Road and would not need to be reflected on the plat.

Commissioner Blanscet made a motion to approve Item 4g. The motion was seconded by Vice-Chair Jackson. The motion was carried unanimously by a vote of 6-0.

CITIZEN COMMENTS

No comments were made.

REGULAR AGENDA

5. Conduct a Public Hearing and consider and act upon a request for a Specific Use Permit for a Child Care Center, Licensed use on 9.7± acres, on Collin County School Land Survey, Abstract 147, Tracts 145, 168, and 172, located 305' south of First Street and 0' east of Church Street. (ZONE-23-0035)

Commissioner Carson arrived at 6:09 p.m.

Commissioner Blanscet asked Town Staff about the Specific Use Permit being for a licensed child care center and the difference between a temporary building being for public use versus private use.

Chair Daniel opened the public hearing.

The applicant, Casey McBroom, answered questions from the Commission regarding the timeline for First Baptist Church's proposed addition, the new addition being used for childcare center, and the Church's assessment of the conditions of the Specific Use Permit.

Chair Daniel closed the public hearing.

Town Staff answered questions from the Commission regarding the connection between First Baptist Church's property and the residential development, Starview, to the south.

Commissioner Harris stated that the second condition of the Specific Use Permit, "*The temporary building will be removed once the permanent building is constructed*," was not relevant to the request.

Chair Daniel concurred with Commissioner Harris's proposition of removing the second condition of the Specific Use Permit.

Commissioner Blanscet stated that he was concerned with putting conditions for the temporary building in the Specific Use Permit due to the request being for the use.

Commissioner Carson stated that he would like to proceed with only the first condition, "*The Specific Use Permit will expire two years after Town Council approval*," and remove both the second condition and third condition, which stated, "*Upon expiration of the Specific Use Permit, a one-year extension may be granted by the Planning & Zoning Commission if progress has been made.*"

Town Staff answered questions from the Commission regarding the church's ability to come back and ask for another Specific Use Permit or extension upon the expiration of the proposed Specific Use Permit.

Commissioner Blanscet made a motion to approve Item 5 with the condition that the Specific Use Permit will expire two years after Town Council approval. The motion was seconded by Commissioner Carson. The motion was carried unanimously by a vote of 7-0.

6. Review actions taken by the Town Council and possibly direct Town Staff to schedule topic(s) for discussion at a future meeting.

7. Adjourn.

The meeting was adjourned at 6:50 p.m.

Dakari Hill, Senior Planner

Josh Carson, Secretary

PLANNING



То:	Planning & Zoning Commission	Item No. 3c
From:	Jerron Hicks, Planner	
Through:	David Hoover, AICP, Director of Development Services	
Cc:	Suzanne Porter, AICP, Planning Manager	
Re:	Planning & Zoning Commission Meeting – March 5, 2024	

Agenda Item:

Consider and act upon a request for a Final Plat for Star Trail, Phase 17, Block U, Lots 7-27, Block V, Lots 1-12, and Block W, Lots 10-24, on 26.9± acres, located 900± feet north of First Street and 1,200± feet west of Legacy Drive. (DEVAPP-23-0169)

Future Land Use Plan:

The Future Land Use Plan designates this area as Low Density Residential.

Zoning:

The property is zoned Planned Development-66-Single Family (Star Trail).

Conformance:

The Final Plat conforms to the development standards of Planned Development-66.

Description of Agenda Item:

The purpose of the Final Plat is to create Phase 17 of Star Trail with 48 residential lots and three common area lots.

Companion Item:

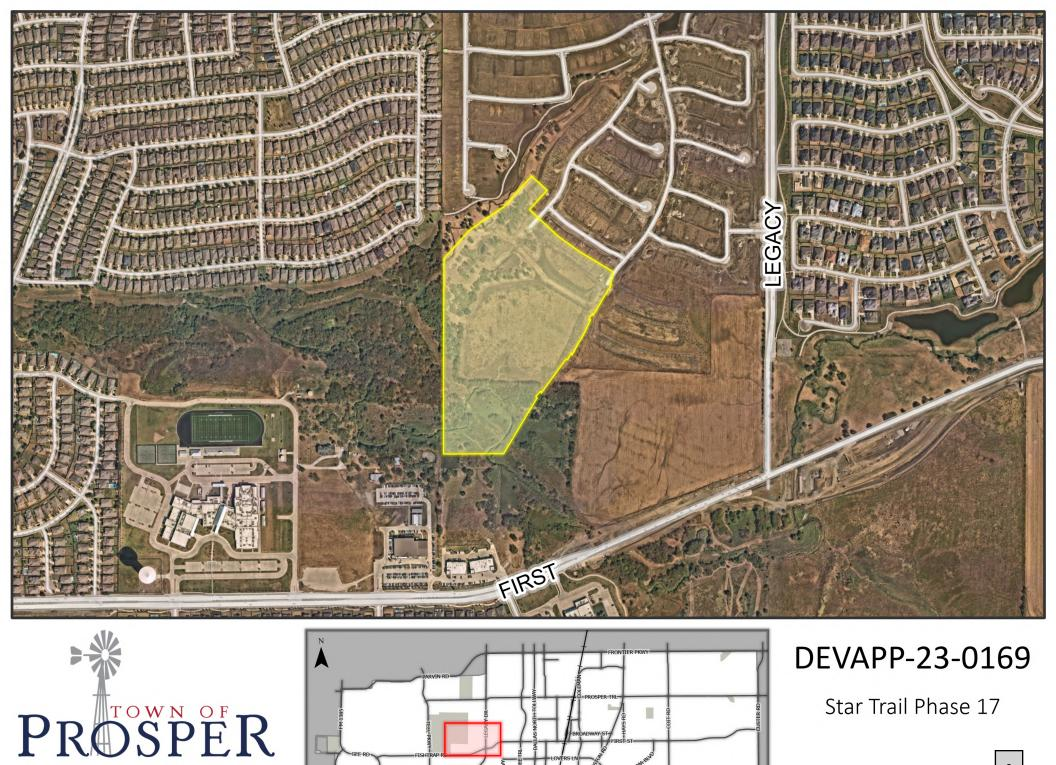
There is no companion item for this case.

Attached Documents:

- 1. Location Map
- 2. Final Plat

Town Staff Recommendation:

Town Staff recommends approval of the Final Plat.



Star Trail Phase 17

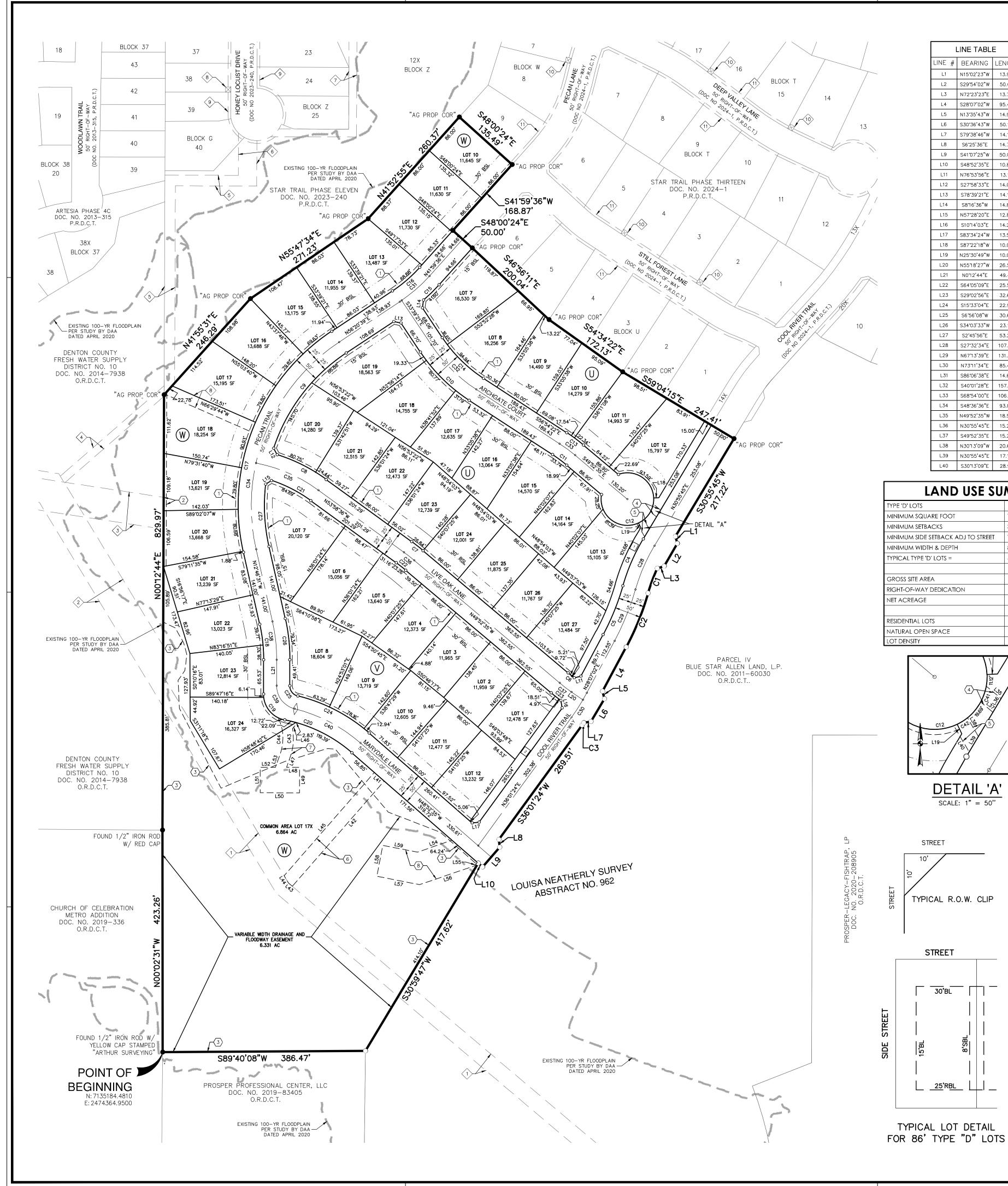
9

1,500 Feet

375

0

750



		INE TABL	E				l	LINE TAB
	LINE #	BEARING	LEN	IGTH		LINE	#	BEARING
	L1	N15°02'23"W	13	.90'		L41		S48 52 35"E
	L2	S29*54'02"W	50).01'		L42		S41'07'25"V
	L3	N72*23'23"E		.74'		L43		N49*47'04"V
	L4 L5	S28'07'02"W		.48' .93'		L44 L45		N31°11'18"W
	L6	S30*36'43"W				L40		S41°05'37"V
	L7	S79*38'46"W	14	.13'		L47		S19 * 55'27"V
	L8	S6*25'36"E	14	.76'		L48		S89*47'16"E
	L9	S41'07'25"W		0.00'		L49		S0'11'10"W
	L10 L11	S48 [•] 52'35"E N76 [•] 53'56"E		.89' 5.11'		L50 L51		N89'47'16"V N0'11'09"E
	L12	S27*58'33"E		.04'		L52		N90°00'00"E
	L13	S78*39'21"E	14	.14'		L53		N19*55'27"E
	L14	S816'36"W	14	.88'		L54		S71 ° 07'25"V
	L15	N57*28'20"E		.89'		L55		N41*07'25"E
	L16 L17	S10°14'03"E S83°34'24"W		.24'		L56 L57		N71°07'25"E S78°52'35"E
	L18	S87*22'18"W		.00'		L58		S11°07'25"W
	L19	N25'30'49"W	10	.00'		L59		N78 * 52'35"V
	L20	N55*18'27"W	26	.58'				
	L21	N0*12'44"E		9.41'				
	L22 L23	S64°05'09"E S29°02'56"E		5.52' 2.68'				
	L24	S15*33'04"E						
	L25	S6 * 56'08"W	30	.60'				
	L26	S34°O3'33"W	23	5.19'				
	L27	S2*45'56"E		5.25'				
	L28 L29	S27'32'34"E N67'13'39"E		7.99' 1.60'				
	L30	N7311'34"E		5.45'				
	L31	S86*06'38"E	14	.67'				
	L32	S40°01'28"E		7.00'				
	L33	S68*54'00"E		3.45'				
	L34 L35	S48 [•] 36'36"E N49 [•] 52'35"W		5.80' 5.50'				
	L36	N30'55'45"E		.20'				
	L37	S49*52'35"E	15	.24'				
	L38	N3013'09"W		.65'				
	L39 L40	N30°55'45"E S30°13'09"E		'.13' 3.91'				
	2.0	00010002			l			
		USE S	:11		۸ /		/	
	AND	USLS						
				11,61	0 5 6	:		
IM SETBA							DF.	25' REAR
		DJ TO STREE	T					ER LOT
IM WIDTI	H & DEPTH	ł		86' X	135	ı		
L TYPE 'D	' LOTS =			48				
						26.94		
REAGE	DEDICATI	JN				4.454		
					LOT		_	ACREAGE
ITIAL LO	TS				48			15.336
AL OPEN	SPACE				3			7.154
VSITY					1.7	781 LO	TS/.	ACRE
	C12 L19	(1) (1) (1) (1) (1) (1) (1) (1) (1) (1)					Г	
L		<u>∕ </u>					-	LC 14 15 COMMON AR
STI 10'	REET				1. 2.	ALL	ļ	OPER TO
TYPI	CAL R.	O.W. CLIF)		3.	COM	1M(REMENTS. ON AREA ATED AS

C12 L19 B C4L (8 3) C4L (8 3) C4L (8 3)	
DETAIL 'A' SCALE: 1" = 50"	
STREET	
STREET	

	LINE #	BEARING	LENGTH
	L41	S48*52'35"E	25.00'
	L42	S41'07'25"W	266.19'
	L43	N49 * 47'04"W	9.72'
	L44	N31°11'18"W	16.04'
	L45	N41°07'25"E	261.47'
	L46	S41°05'37"W	13.79'
	L47	S19 * 55'27"W	19.11'
	L48	S89*47'16"E	24.87'
	L49	S0°11'10"W	48.72'
	L50	N89 ' 47'16"W	75.00'
	L51	N0*11'09"E	48.54'
	L52	N90°00'00"E	28.86'
	L53	N19*55'27"E	26.36'
	L54	S71'07'25"W	69.84'
	L55	N41°07'25"E	8.74'
	L56	N71⁰07'25"E	110.47'
	L57	S78*52'35"E	83.04'

S11°07'25"W 60.00'

N78*52'35"W 66.96'

LOT

14X

15X

COMMON AREA LOT

LINE TABLE

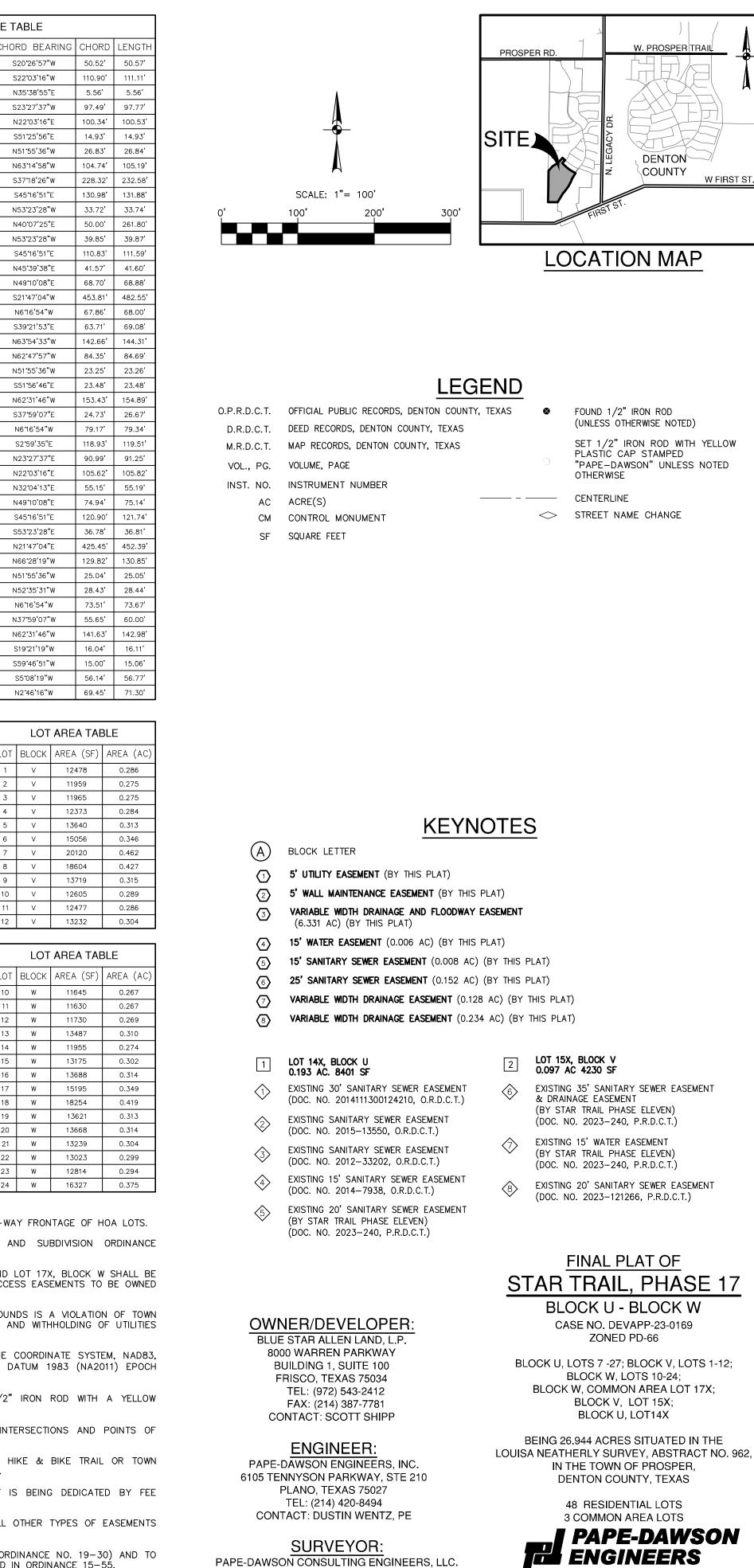
		CUR	VE TABLE
CURVE #	RADIUS	DELTA	CHORD BE
C1	325.00'	8 * 54'54"	S20 ° 26'57
C2	525.00'	12 ° 07'32"	S22'03'16
C3	425.00'	0*44'58"	N35 ' 38'55
C4	375.00'	14 ° 56'15"	S23 ' 27'37
C5	475.00'	12 ° 07'32"	N22 ° 03'16
C6	275.00'	3*06'42"	S51*25'56
C7	375.00'	4°06'01"	N51*55'36
C8	325.00'	18•32'43"	N63°14'58
C9	350.00'	38'04'26"	S3718'26
C10	325.00'	23"15'01"	S45'16'51
C11	275.00'	7 ° 01'47"	N53 ' 23'28
C12	50.00'	300°00'00"	N40'07'25
C13	325.00'	7 ° 01'47"	N53 ' 23'28
C14	275.00'	23*15'01"	S45'16'51
C15	325.00'	7 ° 20'04"	N45 ' 39'38
C16	275.00'	14 ° 21'03"	N49'10'08
C17	400.00'	69 ° 07'10 "	S21 ' 47'04
C18	300.00'	12 * 59'15"	N6"16'54"
C19	50.00'	79 ° 09'17"	S39 * 21'53
C20	275.00'	30'03'57"	N63 * 54'33
C21	275.00'	17 ' 38'41"	N62 ' 47'57
C22	325.00'	4°06'01"	N51*55'36
C23	325.00'	4'08'23"	S51 * 56'46
C24	325.00'	27*18'23"	N62 ° 31'46
C25	20.00'	76 ° 23'42"	S37 · 59'07
C26	350.00'	12 * 59'15"	N6'16'54'
C27	350.00'	19 ' 33'51"	S2 ' 59'35'
C28	350.00'	14 * 56'15"	N23 ' 27'37
C29	500.00'	12*07'32"	N22 ' 03'16
C30	400.00'	7 * 54'22"	N32'04'13
C31	300.00'	14'21'03"	N49'10'08
C32	300.00'	2315'01"	S45*16'51
C33	300.00'	7°01'47"	S53 ' 23'28
C34	375.00'	69 ° 07'10"	N21°47'04
C35	300.00'	24 * 59'26"	N66*28'19
C36	350.00'	4 ° 06'01"	N51*55'36
C37	300.00'	5 ° 25'52"	N52 * 35'31
C38	325.00'	12 ' 59'15"	N6'16'54'
C39	45.00'	76'23'42"	N37 ' 59'07
C40	300.00'	27*18'23"	N62*31'46
C41	50.00'	18*27'47"	S19*21'19
C42	50.00'	17 ° 15'14"	S59 * 46'51
C43	110.00'	29*34'16"	S5*08'19"
C44	90.00'	45'23'26"	N2 ' 46'16'

-						
			LOT	AREA TAE	BLE	
		LOT	BLOCK	AREA (SF)	AREA (AC)	LOT
		7	U	16530	0.379	1
		8	U	16256	0.373	2
		9	U	14490	0.333	3
		10	U	14279	0.328	4
1		11	U	14993	0.344	5
		12	U	15797	0.363	6
		13	U	15105	0.347	7
-		14	U	14164	0.325	8
_		15	U	14570	0.334	9
		16	U	13064	0.300	10
		17	U	12635	0.290	11
		18	U	14755	0.339	12
		19	U	18563	0.426	
		20	U	14280	0.328	
		21	U	12515	0.287	
		22	U	12473	0.286	LOT
		23	U	12739	0.292	10
		24	U	12001	0.275	11
		25	U	11875	0.273	12
		26	U	11767	0.270	13
		27	U	13484	0.310	14
	-					15
	нс)A L(OT ARE	A TABLE		16
						17
Т			BLOCK	AREA (SF)	AREA (AC)	18
<			U	8401	0.193	19
<			V	4230	0.097	20
A	LOT	17X	W	299006	6.864	21
						22

NOTES

- VELOPER TO INSTALL ALL SIDEWALKS ALONG RIGHT-OF-WAY FRONTAGE OF HOA LOTS.
- DEVELOPMENT WILL COMPLY WITH ALL ZONING AND SUBDIVISION ORDINANCE QUIREMENTS.
- MMON AREA LOT 15X, BLOCK V, LOT 14X, BLOCK U AND LOT 17X, BLOCK W SHALL BE DEDICATED AS LANDSCAPING, TRAILS, AND PEDESTRIAN ACCESS EASEMENTS TO BE OWNED AND MAINTAINED BY THE HOA.
- 4. SELLING A PORTION OF THIS ADDITION BY METES AND BOUNDS IS A VIOLATION OF TOWN ORDINANCE AND STATE LAW AND IS SUBJECT TO A FINE AND WITHHOLDING OF UTILITIES AND BUILDING PERMITS.
- 5. BASIS OF BEARINGS BASED ON THE TEXAS STATE PLANE COORDINATE SYSTEM, NAD83, TEXAS NORTH CENTRAL ZONE (4202) NORTH AMERICAN DATUM 1983 (NA2011) EPOCH 2010.00. 6. ALL LOT CORNERS SHALL BE MONUMENTED WITH A 1/2" IRON ROD WITH A YELLOW
- PLASTIC CAP.
- 7. "X" CUTS SET IN CONCRETE STREET PAVING AT ALL INTERSECTIONS AND POINTS OF CURVATURE.
- 8. ALL LOTS SIDING OR BACKING A PUBLIC PARK, PUBLIC HIKE & BIKE TRAIL OR TOWN THOROUGHFARE SHALL HAVE A DECORATIVE METAL FENCE.
- 9. 4.454 ACRES (194,018 SF) OF STREET RIGHT-OF-WAY IS BEING DEDICATED BY FEE SIMPLE TO THE TOWN OF PROSPER.
- 10. LANDSCAPE EASEMENTS SHALL REMAIN EXCLUSIVE OF ALL OTHER TYPES OF EASEMENTS UNLESS APPROVED BY TOWN COUNCIL.
- 11. THIS PLAT IS SUBJECT TO PLANNED DEVELOPMENT-66 (ORDINANCE NO. 19-30) AND TO THE ADDITIONAL RESIDENTIAL ZONING STANDARDS OUTLINED IN ORDINANCE 15-55.
- 12. LOTS IN THIS PHASE ARE SUBJECT TO IMPACT FEES ORDINANCE 17-14.
- 13. EXISTING 100-YR FULLY DEVELOPED FLOODPLAIN PER STUDY BY DOWDEY, ANDERSON AND
- ASSOCIATES, INC. DATED APRIL 2020.

W FIRST ST.



6105 TENNYSON PARKWAY, STE 210

PLANO, TEXAS 75024

TEL: (214) 420-8494

CONTACT: MARCOS A. MADRID, RPLS

6105 TENNYSON PKWY, STE 210 I PLANO, TX 75024 I 214.420.8494 TEXAS ENGINEERING FIRM #470 | TEXAS SURVEYING FIRM #10194390 DATE OF PREPARATION: MARCH 1, 2024

SHEET 1 OF 2

OWNERS CERTIFICATE

STATE OF TEXAS §

COUNTY OF DENTON §

BEING A TRACT OF LAND, LOCATED IN THE LOUISA NEATHERLY SURVEY, ABSTRACT NO. 962, DENTON COUNTY, TEXAS, AND BEING PART OF THAT TRACT OF LAND CONVEYED AS PARCEL IV IN DEED TO BLUE STAR ALLEN LAND, L.P., ACCORDING TO THE DOCUMENT OF RECORD FILED IN DOCUMENT NUMBER 2011-60030, OFFICIAL RECORDS, DENTON COUNTY, TEXAS, AND BEING MORE PARTICULARLY DESCRIBED AS FOLLOWS:

BEGINNING AT A 1/2" IRON ROD WITH A YELLOW CAP STAMPED "ARTHUR SURVEYING FOUND IN THE EAST LINE OF BOCK A, LOT 2, PROSPER SCHOOL CHURCH ADDITION, BLOCK A, LOTS 1, 2 & 3, AN ADDITION TO THE TOW OF PROSPER, DENTON COUNTY, TEXAS ACCORDING TO THE PLAT OF RECORD FILED IN DOCUMENT NUMBER 2019-336, OFFICIAL RECORDS, DENTON COUNTY, TEXAS, FOR THE MOST WESTERLY SOUTHWEST CORNER OF SAID PARCEL IV TRACT, AND THE NORTHWEST CORNER OF THAT TRACT OF LAND CONVEYED IN DEED TO PROSPER PROFESSIONAL CENTER, LLC, ACCORDING TO THE DOCUMENT OF RECORD FILED IN DOCUMENT NUMBER 2019-83405, OFFICIAL RECORDS, DENTON COUNTY, TEXAS;

THENCE N 00°02'31" W, ALONG THE COMMON WEST LINE OF SAID PARCEL IV, AND THE EAST LINE OF SAID BLOCK A, LOT 2, PROSPER SCHOOL ADDITION, A DISTANCE OF 423.26 FEET TO A DISTURBED 1/2" IRON ROD WITH RED CAP FOUND, IN THE WEST LINE OF SAID PARCEL IV, FOR THE COMMON NORTHEAST CORNER OF SAID BLOCK A, LOT 2, PROSPER SCHOOL ADDITION AND THE SOUTHEAST CORNER OF THAT TRACT OF LAND CONVEYED IN DEED TO DENTON COUNTY FRESH WATER SUPPLY DISTRICT NO. 10, ACCORDING TO THE DOCUMENT OF RECORD FILED IN DOCUMENT NUMBER 2014-7938, OFFICIAL RECORDS, DENTON COUNT, TFXAS:

THENCE N 00°12'44" E, ALONG THE COMMON WEST LINE OF SAID PARCEL IV, THE EAST LINE OF SAID DENTON COUNTY FRESH WATER SUPPLY DISTRICT NO. 10 TRACT, AND THE SOUTH LINE OF STAR TRAIL PHASE ELEVEN, AN ADDITION TO THE TOWN OF PROSPER, DENTON COUNTY, TEXAS, ACCORDING TO THE DOCUMENT OF RECORD FILED ON DOCUMENT NUMBER 2023-240, PLAT RECORDS, DENTON COUNTY, TEXAS, A DISTANCE OF 829.97 FEET TO A 1/2" IRON ROD WITH CAP STAMPED "AG PROP COR"

THENCE LEAVING THE COMMON WEST LINE OF SAID PARCEL IV TRACT, THE EAST LINE OF SAID DENTON COUNTY FRESH WATER SUPPLY DISTRICT NO. 10 TRACT , AND THE SOUTH LINE OF SAID STAR TRAIL PHASE ELEVEN TRACT, THE FOLLOWING COURSES AND DISTANCES:

N 41°55'31" E, A DISTANCE OF 246.29 FEET TO A 1/2" IRON ROD WITH CAP STAMPED "AG PROP COR" FOUND;

N 55°47'34" E, A DISTANCE OF 271.23 FEET TO A 1/2" IRON ROD WITH CAP STAMPED "AG PROP COR" FOUND;

N 41°52'55" E, A DISTANCE OF 260.37 FEET TO A 1/2" IRON ROD WITH CAP STAMPED "AG PROP COR" FOUND;

THENCE LEAVING THE COMMON SOUTH LINE OF SAID STAR TRAIL PHASE ELEVEN TRACT, THE SOUTH LINE OF STAR TRAIL PHASE THIRTEEN, AN ADDITION TO THE TOWN OF PROSPER, DENTON COUNTY, TEXAS, ACCORDING TO THE DOCUMENT OF RECORD FILED ON DOCUMENT NUMBER 2024-1, PLAT RECORDS, DENTON COUNTY, TEXAS, AND THE COMMON NORTH LINE OF SAID PARCEL IV TRACT, THE FOLLOWING COURSES AND DISTANCES:

S 48°00'24" E, A DISTANCE OF 135.49 FEET TO A 1/2" IRON ROD WITH CAP STAMPED "AG PROP COR" FOUND; S 41°59'36" W, A DISTANCE OF 168.87 FEET TO A 1/2" IRON ROD WITH CAP STAMPED "AG PROP COR" FOUND;

S 48°00'24" E, A DISTANCE OF 50.00 FEET TO A 1/2" IRON ROD WITH CAP STAMPED "AG PROP COR" FOUND;

S 46°56'11" E, A DISTANCE OF 200.04 FEET TO A 1/2" IRON ROD WITH CAP STAMPED "AG PROP COR" FOUND;

S 54°34'22" E, A DISTANCE OF 172.13 FEET TO A 1/2" IRON ROD WITH CAP STAMPED "AG PROP COR" FOUND;

S 59°04'15" E, A DISTANCE OF 247.41 FEET TO A 1/2" IRON ROD WITH CAP STAMPED "AG PROP COR" FOUND;

THENCE LEAVING THE COMMON SOUTH LINE OF SAID STAR TRAIL PHASE THIRTEEN TRACT AND OVER AND ACROSS SAID PARCEL IV TRACT, THE FOLLOWING COURSES AND DISTANCES:

S 30°55'45" W, A DISTANCE OF 217.22 FEET TO A 1/2" IRON ROD WITH YELLOW CAP STAMPED "PAPE-DAWSON" SET;

N 15°02'23" W, A DISTANCE OF 13.90 FEET TO A 1/2" IRON ROD WITH YELLOW CAP STAMPED "PAPE-DAWSON" SET; S 29°54'02" W, A DISTANCE OF 50.01 FEET TO A 1/2" IRON ROD WITH YELLOW CAP STAMPED "PAPE-DAWSON" SET;

N 72°23'23" E, A DISTANCE OF 13.74 FEET TO A 1/2" IRON ROD WITH YELLOW CAP STAMPED "PAPE-DAWSON" SET AT THE BEGINNING OF A NON-TANGENT CURVE TO THE LEFT HAVING A RADIUS OF 325.00 FEET, A CENTRAL ANGLE OF 08°54'54", A CHORD BEARING AND DISTANCE OF S 20°26'57" W - 50.52 FEET;

ALONG SAID CURVE TO THE LEFT, AN ARC LENGTH OF 50.57 FEET TO A 1/2" IRON ROD WITH YELLOW CAP STAMPED "PAPE-DAWSON" SET AT THE BEGINNING OF A REVERSE CURVE TO THE RIGHT HAVING A RADIUS OF 525.00 FEET, A CENTRAL ANGLE OF 12°07'32", A CHORD BEARING AND DISTANCE OF S 22°03'16" W - 110.90 FEET;

ALONG SAID CURVE TO THE RIGHT, AN ARC LENGTH OF 111.11 FEET TO A 1/2" IRON ROD WITH YELLOW CAP STAMPED "PAPE-DAWSON" SET;

S 28°07'02" W, A DISTANCE OF 95.48 FEET TO A 1/2" IRON ROD WITH YELLOW CAP STAMPED "PAPE-DAWSON" SET;

N 13°35'43" W, A DISTANCE OF 14.93 FEET TO A 1/2" IRON ROD WITH YELLOW CAP STAMPED "PAPE-DAWSON" SET;

S 30°36'43" W, A DISTANCE OF 50.13 FEET TO A 1/2" IRON ROD WITH YELLOW CAP STAMPED "PAPE-DAWSON" SET;

S 79°38'46" W, A DISTANCE OF 14.13 FEET TO A 1/2" IRON ROD WITH YELLOW CAP STAMPED "PAPE-DAWSON" SET AT THE BEGINNING OF A NON-TANGENT CURVE TO THE LEFT HAVING A RADIUS OF 425.00 FEET, A CENTRAL ANGLE OF 00°44'58", A CHORD BEARING AND DISTANCE OF S 35°38'55" W - 5.56 FEET;

ALONG SAID CURVE TO THE RIGHT, AN ARC LENGTH OF 5.56 FEET TO A 1/2" IRON ROD WITH YELLOW CAP STAMPED "PAPE-DAWSON" SET:

S 36°01'24" W, A DISTANCE OF 269.51 FEET TO A 1/2" IRON ROD WITH YELLOW CAP STAMPED "PAPE-DAWSON" SET;

S 06°25'36" E, A DISTANCE OF 14.76 FEET TO A 1/2" IRON ROD WITH YELLOW CAP STAMPED "PAPE-DAWSON" SET;

S 41°07'25" W, A DISTANCE OF 50.00 FEET TO A 1/2" IRON ROD WITH YELLOW CAP STAMPED "PAPE-DAWSON" SET;

S 48°52'35" E, A DISTANCE OF 10.89 FEET TO A 1/2" IRON ROD WITH YELLOW CAP STAMPED "PAPE-DAWSON" SET;

S 30°59'47" W, A DISTANCE OF 417.62 FEET TO A 1/2" IRON ROD WITH YELLOW CAP STAMPED "PAPE-DAWSON" SET FOR THE NORTHEAST CORNER OF THE ABOVEMENTIONED PROSPER PROFESSIONAL CENTER, LLC TRACT;

THENCE S 89°40'08" E, ALONG THE COMMON WEST LINE OF SAID PARCEL IV, AND THE NORTH LINE OF SAID PROSPER PROFESSIONAL CENTER, LLC TRACT, A DISTANCE OF 386.47 FEET TO THE POINT OF BEGINNING, AND CONTAINING 26.944 ACRES OF LAND. MORE OR LESS.

NOW THEREFORE, KNOW ALL MEN BY THESE PRESENTS:

THAT, BLUE STAR ALLEN LAND, L.P., ACTING HEREIN BY AND THROUGH IT'S DULY AUTHORIZED AGENT, DOES HEREBY ADOPT THIS PLAT, DESIGNATING THE HEREIN ABOVE DESCRIBED PROPERTY AS STAR TRAIL, PHASE 17, AN ADDITION TO THE TOWN OF PROSPER, AND DOES HEREBY DEDICATE TO THE PUBLIC USE FOREVER, THE STREETS AND ALLEYS SHOWN THEREON. THE (OWNER NAME) DOES HEREBY CERTIFY THE FOLLOWING:

- 2. ALL PUBLIC IMPROVEMENTS AND DEDICATIONS SHALL BE FREE AND CLEAR OF ALL DEBT, LIENS, AND/OR ENCUMBRANCES.
- PURPOSES INDICATED ON THIS PLAT.
- EASEMENTS CAUSED BY MAINTENANCE OR REPAIR.

- IN THE EASEMENTS
- 10. FOR LOTS ADJACENT TO A FLOODPLAIN ONLY:

- FLOODWAY MAP REVISION MAY BE REQUIRED.

ACCESS EASEMENT THE UNDERSIGNED COVENANTS AND AGREES THAT THE ACCESS EASEMENT(S) MAY BE UTILIZED BY ANY PERSON OF THE GENERAL PUBLIC FOR INGRESS AND EGRESS TO OTHER REAL PROPERTY, AND FOR THE PURPOSE OF GENERAL PUBLIC VEHICULAR USE AND ACCESS, AND FOR THE FIRE DEPARTMENT, POLICE, AND EMERGENCY USE IN ALONG, UPON, AND ACROSS SAID PREMISES, WITH THE RIGHT AND PRIVILEGE AT ALL TIME OF THE TOWN OF PROSPER, ITS AGENTS, EMPLOYEES, WORKMEN AND REPRESENTATIVES HAVING INGRESS, EGRESS, AND REGRESS IN, ALONG, UPON, AND ACROSS SAID PREMISES.

LANDSCAPE EASEMENT THE UNDERSIGNED COVENANTS AND AGREES THAT THE LANDSCAPE EASEMENT AND RESTRICTIONS HEREIN SET FORTH SHALL RUN WITH THE LAND AND BE BINDING ON THE OWNER(S) OF THE PROPERTY IN THIS SUBDIVISION, THEIR SUCCESSORS AND ASSIGNS, AND ALL PARTIES CLAIMING BY, THROUGH AND UNDER THEM. IN THE EVENT A REPLAT IS REQUESTED ON ALL OR PART OF THIS PROPERTY, THE TOWN MAY REQUIRE ANY SIMILAR OR ADDITIONAL RESTRICTIONS AT ITS SOLE DISCRETION. THE SOLE RESPONSIBILITY FOR MAINTENANCE AND REPLACEMENT OF LANDSCAPE MATERIALS THEREOF SHALL BE BORNE BY ANY 'HOMEOWNERS' ASSOCIATION HEREAFTER ESTABLISHED FOR THE OWNERS OF LOTS IN THIS SUBDIVISION AND/OR THE OWNER OF THE INDIVIDUAL LOTS WITHIN THIS SUBDIVISION. SUCH MAINTENANCE AND REPLACEMENT SHALL BE IN CONFORMANCE WITH THE REQUIREMENTS, STANDARDS, AND SPECIFICATIONS OF THE TOWN OF PROSPER, AS PRESENTLY IN EFFECT OR AS MAY BE HEREAFTER AMENDED. THIS PROVISION MAY BE ENFORCED BY SPECIFIC PERFORMANCE OR BY ANY OTHER REMEDY ALLOWED BY LAW. THIS LANDSCAPE EASEMENT SHALL BE VOID OF UTILITIES AND OTHER ELEMENTS UNLESS OTHERWISE APPROVED ON THE PLAT.

DRAINAGE AND FLOODWAY FASEMENT THIS PLAT IS HEREBY ADOPTED BY THE OWNERS AND APPROVED BY THE TOWN OF PROSPER (CALLED "TOWN") SUBJECT TO THE FOLLOWING CONDITIONS WHICH SHALL BE BINDING UPON THE OWNERS, THEIR HEIRS, GRANTEES, SUCCESSORS AND ASSIGNS: THE PORTION OF BLOCK W, AS SHOWN ON THE PLAT IS CALLED "DRAINAGE AND FLOODWAY EASEMENT" AND IS THE NATURAL DRAINAGE CHANNEL ACROSS EACH LOT. THE EXISTING CREEK OR CREEKS TRAVERSING ALONG THE DRAINAGE AND FLOODWAY FASEMENT WITHIN THE LIMITS OF THIS ADDITION, WILL REMAIN AS AN OPEN CHANNEL AT ALL TIMES AND WILL BE MAINTAINED BY THE OWNERS OF THE LOT OR LOTS THAT ARE TRAVERSED BY OR ADJACENT TO THE DRAINAGE COURSES IN THE DRAINAGE AND FLOODWAY EASEMENT. THE TOWN WILL NOT BE RESPONSIBLE FOR THE MAINTENANCE AND OPERATION OR SAID CREEK OR CREEKS OR FOR ANY DAMAGE TO PRIVATE PROPERTY OR PERSON THAT RESULTS FOR THE FLOW OF WATER ALONG SAID CREEK, OF FOR THE CONTROL OF FROSION, NO OBSTRUCTION TO THE NATURAL FLOW OF STORM WATER RUN-OFF SHALL BE PERMITTED BY CONSTRUCTION OF ANY TYPE OF BUILDING, FENCE, OR ANY OTHER STRUCTURE WITHIN THE DRAINAGE AND FLOODWAY EASEMENT OR THE NATURAL DRAINAGE CHANNELS, AS HEREIN ABOVE DEFINED. PROVIDED IT IS UNDERSTOOD THAT IN THE EVENT IT BECOMES NECESSARY FOR THE TOWN TO ERECT OR CONSIDER ERECTING ANY TYPE OF DRAINAGE STRUCTURE IN ORDER TO IMPROVE THE STORM DRAINAGE THAT MAY BE OCCASIONED BY STREETS AND ALLEYS IN OR ADJACENT TO THE SUBDIVISION, THEN IN SUCH EVENT, THE TOWN SHALL HAVE THE RIGHT TO ENTER UPON THE DRAINAGE AND FLOODWAY EASEMENT AT ANY POINT, OR POINTS, TO INVESTIGATE, SURVEY OR TO ERECT, CONSTRUCT, AND MAINTAIN ANY DRAINAGE FACILITY DEFMED NECESSARY FOR DRAINAGE PLIRPOSES FACH PROPERTY OWNER SHALL KEEP THE NATURAL DRAINAGE CHANNELS TRAVERSING OR ADJACENT TO HIS PROPERTY CLEAN AND FREE OF DEBRIS, SILT, AND ANY SUBSTANCE WHICH WOULD RESULT IN UNSANITARY CONDITIONS OR OBSTRUCT THE FLOW OF WATER, AND THE TOWN SHALL HAVE THE RIGHT OF INGRESS AND EGRESS FOR THE PURPOSE OF INSPECTION AND SUPERVISION OF MAINTENANCE WORK BY THE PROPERTY OWNER TO ALLEVIATE ANY UNDESIRABLE CONDITIONS WHICH MAY OCCUR. THE NATURAL DRAINAGE THROUGH THE DRAINAGE AND FLOODWAY EASEMENT, AS IN THE CASE OF ALL NATURAL CHANNELS, ARE SUBJECT TO STORM WATER OVERFLOW AND NATURAL BANK EROSION TO AN EXTENT WHICH CANNOT BE DEFINITELY DEFINED. THE TOWN SHALL NOT BE HELD LIABLE FOR ANY DAMAGES OF ANY NATURE RESULTING FROM THE OCCURRENCE OF THESE NATURAL PHENOMENA, OR RESULTING FROM THE FAILURE OF ANY STRUCTURE OR STRUCTURES, WITHIN THE NATURAL DRAINAGE CHANNELS. BUILDING AREAS OUTSIDE THE DRAINAGE AND FLOODWAY EASEMENT LINE SHALL BE FILLED TO A MINIMUM ELEVATION AS SHOWN ON THE PLAT. THE MINIMUM FLOOR ELEVATION FOR EACH LOT SHALL BE AS SHOWN ON THE PLAT.

 WITNESS, MY HAND, THIS THE _____ DAY OF _____, 2024.

BY: BLUE STAR ALLEN LAND, L.P. 8000 WARREN PARKWAY BUILDING 1, SUITE 100 FRISCO, TEXAS 75034

NAME: _____

STATE OF TEXAS

COUNTY OF DENTON

GIVEN UNDER MY HAND AND SEAL OF OFFICE ON THIS THE _____, DAY OF _____, 2024.

NOTARY PUBLIC IN AND FOR THE STATE OF TEXAS MY COMMISSION EXPIRES ON:

1. THE STREETS AND ALLEYS ARE DEDICATED FOR STREET AND ALLEY PURPOSES.

3. THE EASEMENTS AND PUBLIC USE AREAS, AS SHOWN ARE DEDICATED FOR THE PUBLIC USE FOREVER FOR THE 4. NO BUILDING, FENCES, TREES, SHRUBS, OR OTHER IMPROVEMENTS OR GROWTH SHALL BE CONSTRUCTED OR PLACED UPON, OVER OR ACROSS THE EASEMENTS AS SHOWN, EXCEPT THAT LANDSCAPE IMPROVEMENTS MAY BE PLACED IN

LANDSCAPE EASEMENTS IF APPROVED BY THE TOWN OF PROSPER. 5. THE TOWN OF PROSPER IS NOT RESPONSIBLE FOR REPLACING ANY IMPROVEMENTS IN, UNDER, OR OVER ANY

6. UTILITY EASEMENTS MAY ALSO BE USED FOR THE MUTUAL USE AND ACCOMMODATION OF ALL PUBLIC UTILITIES DESIRING TO USE OR USING THE SAME UNLESS THE EASEMENT LIMITS THE USE TO PARTICULAR UTILITIES, SAID USE BY THE PUBLIC UTILITIES BEING SUBORDINATE TO THE PUBLIC'S AND TOWN OF PROSPER'S USE THEREOF. 7. THE TOWN OF PROSPER AND PUBLIC UTILITIES SHALL HAVE THE RIGHT TO REMOVE AND KEEP REMOVED ALL OR PART OF ANY BUILDING, FENCES, TREES, SHRUBS, OR OTHER IMPROVEMENTS OR GROWTHS WHICH MAY IN ANY WAS ENDANGER OR INTERFERE WITH THE CONSTRUCTION, MAINTENANCE, OR EFFICIENCY OF THEIR RESPECTIVE SYSTEMS

8. THE TOWN OF PROSPER AND PUBLIC UTILITIES SHALL AT ALL TIMES HAVE THE FULL RIGHT OF INGRESS AND EGRESS TO OR FROM THEIR RESPECTIVE EASEMENTS FOR THE PURPOSE OF CONSTRUCTING, RECONSTRUCTING, INSPECTING, PATROLLING, MAINTAINING, READING METERS, AND ADDING TO OR REMOVING ALL OR PARTS OF THEIR RESPECTIVE SYSTEMS WITHOUT THE NECESSITY AT ANY TIME PROCURING PERMISSION FROM ANYONE. 9. ALL MODIFICATIONS TO THIS DOCUMENT SHALL BE BY MEANS OF PLAT AND APPROVED BY THE TOWN OF PROSPER.

A. 100 YEAR FLOODPLAIN EASEMENT RESTRICTION: CONSTRUCTION WITHIN THE FLOODPLAIN MAY NOT OCCUR UNTIL APPROVED BY THE TOWN. (A REQUEST FOR CONSTRUCTION WITHIN THE FLOODPLAIN EASEMENT MUST BE ACCOMPANIED WITH DETAILED ENGINEERING PLANS AND STUDIES INDICATING THAT NO FLOODING WILL RESULT, THAT NO OBSTRUCTION TO THE NATURAL FLOW OF WATER WILL RESULT; AND SUBJECT TO ALL OWNERS OR THE PROPERTY AFFECTED BY SUCH CONSTRUCTION BECOMING A PARTY TO THE REQUEST.) WHERE CONSTRUCTION IS APPROVED, ALL FINISHED FLOOR ELEVATIONS SHALL BE A MINIMUM OF ONE (1) FOOT ABOVE THE 100-YEAR FLOOD ELEVATION AS DETERMINED BY ANALYZING THE ULTIMATE BUILD-OUT CONDITIONS OF THE ENTIRE DRAINAGE BASIN. EXISTING CREEKS, LAKES, RESERVOIRS, OR DRAINAGE CHANNELS TRAVERSING ALONG OR ACROSS PORTIONS OF THIS ADDITION, WILL REMAIN AS AN OPEN CHANNEL AT ALL TIMES AND WILL BE MAINTAINED BY THE INDIVIDUAL OWNERS OF THE LOT OR LOTS THAT ARE TRAVERSED BY THE DRAINAGE COURSES ALONG OR ACROSS SAID LOTS. THE TOWN WILL NOT BE RESPONSIBLE FOR THE MAINTENANCE AND OPERATION OF SAID DRAINAGE WAYS OR FOR THE CONTROL OF EROSION. EACH PROPERTY OWNER SHALL KEEP THE NATURAL DRAINAGE CHANNELS TRAVERSING HIS/HER PROPERTY CLEAN AND FREE OF DEBRIS, SILT, OR ANY SUBSTANCE THAT WOULD RESULT IN UNSANITARY CONDITIONS. THE TOWN SHALL HAVE THE RIGHT OF INGRESS AND EGRESS FOR THE PURPOSE OF INSPECTION AND SUPERVISION OF MAINTENANCE WORK BY THE PROPERTY OWNER TO ALLEVIATE ANY UNDESIRABLE CONDITIONS, WHICH MAY OCCUR. THE TOWN IS NOT OBLIGATED TO MAINTAIN OR ASSISTANCE WITH MAINTENANCE OF THE AREA. THE NATURAL DRAINAGE CHANNEL, AS IN THE CASE OF ALL NATURAL DRAINAGE CHANNELS, ARE SUBJECT TO STORM WATER OVERFLOW AND NATURAL BANK EROSION. THE TOWN SHALL NOT BE LIABLE FOR DAMAGES OF ANY NATURE RESULTING FROM THE OCCURRENCE OF THESE NATURAL PHENOMENA, NOR RESULTING FROM A FAILURE OF ANY STRUCTURE(S) WITHIN THE NATURAL DRAINAGE CHANNELS. THE NATURAL DRAINAGE CHANNEL CROSSING EACH LOT IS SHOWN BY THE FLOODWAY EASEMENT LINE AS SHOWN ON THE PLAT. IF A SUBDIVISION ALTERS THE HORIZONTAL OR VERTICAL FLOODPLAIN, A FEMA

THIS APPROVED SUBJECT TO ALL PLATTING ORDINANCES, RULES, AND REGULATIONS OF THE TOWN OF PROSPER, TEXAS.

BEFORE ME, THE UNDERSIGNED AUTHORITY, A NOTARY PUBLIC IN AND FOR THE STATE OF TEXAS, ON THIS DAY PERSONALLY APPEARED, _____KNOWN TO ME TO BE THE PERSON WHOSE NAME IS SUBSCRIBED TO THE FOREGOING INSTRUMENT AND ACKNOWLEDGED TO ME THAT HE/SHE EXECUTED THE SAME FOR THE PURPOSES AND CONSIDERATION THEREIN EXPRESSED AND IN THE CAPACITY THEREIN STATED AND AS THE ACT AND DEED THEREIN STATED.

SURVEYOR'S CERTIFICATE

KNOWN ALL MEN BY THESE PRESENTS:

THAT I, MARCOS A. MADRID, DO HEREBY CERTIFY THAT I PREPARED THIS PLAT AND THE FIELD NOTES MADE A PART THEREOF FROM AN ACTUAL AND ACCURATE SURVEY OF THE LAND AND THAT THE CORNER MONUMENTS SHOWN THEREON WERE PROPERLY PLACED UNDER MY PERSONAL SUPERVISION, IN ACCORDANCE WITH THE SUBDIVISION REGULATION OF THE TOWN OF PROSPER, TEXAS.

DATED THIS THE _____ DAY OF _____ , 2024. PRELIMINARY THIS DOCUMENT SHALL NOT BE RECORDED FOR ANY PURPOSE AND SHALL NOT BE USED OR VIEWED OR RELIED UPON AS A FINAL SURVEY DOCUMENT.

MARCOS A. MADRID REGISTERED PROFESSIONAL LAND SURVEYOR TEXAS REGISTRATION NO. 6740 FIRM REGISTRATION NO. 10194390 PAPE-DAWSON CONSULTING ENGINEERS, LLC 6105 TENNYSON PARKWAY, SUITE 210 Plano, texas 75024 TELE. (214) 420-8494 EMAIL: MMADRID@PAPE-DAWSON.COM

STATE OF TEXAS

COUNTY OF DENTON

BEFORE ME, THE UNDERSIGNED AUTHORITY, A NOTARY PUBLIC IN AND FOR THE STATE OF TEXAS, ON THIS DAY PERSONALLY APPEARED. KNOWN TO ME TO BE THE PERSON WHOSE NAME IS SUBSCRIBED TO THE FOREGOING INSTRUMENT AND ACKNOWLEDGED TO ME THAT HE/SHE EXECUTED THE SAME FOR THE PURPOSES AND CONSIDERATION THEREIN EXPRESSED AND IN THE CAPACITY THEREIN STATED AND AS THE ACT AND DEED THEREIN STATED.

GIVEN UNDER MY HAND AND SEAL OF OFFICE ON THIS _____, DAY OF _____

NOTARY PUBLIC IN AND FOR THE STATE OF TEXAS

MY COMMISSION EXPIRES ON: _____

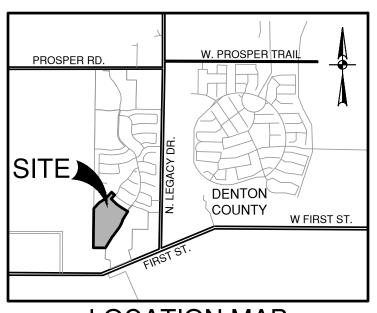
CERTIFICATE OF APPROVAL:

____, 20______ BY THE PLANNING & ZONING APPROVED THIS ______DAY OF _____ COMMISSION OF THE TOWN OF PROSPER, TEXAS

TOWN SECRETARY

ENGINEERING DEPARTMENT

DEVELOPMENT SERVICES DEPARTMENT



LOCATION MAP

STAR TRAIL, PHASE 17 **BLOCK U - BLOCK W** CASE NO. DEVAPP-23-0169 ZONED PD-66 BLOCK U, LOTS 7 -27; BLOCK V, LOTS 1-12; BLOCK W, LOTS 10-24;

FINAL PLAT OF

BLOCK W, COMMON AREA LOT 17X; BLOCK V, LOT 15X; BLOCK U, LOT14X

BEING 26.944 ACRES SITUATED IN THE LOUISA NEATHERLY SURVEY, ABSTRACT NO. 962, IN THE TOWN OF PROSPER, DENTON COUNTY, TEXAS



6105 TENNYSON PKWY, STE 210 I PLANO, TX 75024 I 214.420.8494 TEXAS ENGINEERING FIRM #470 | TEXAS SURVEYING FIRM #10194390 DATE OF PREPARATION: MARCH 1, 2024

SHEET 2 OF 2

OWNER/DEVELOPER: BLUE STAR ALLEN LAND, L.P. 8000 WARREN PARKWAY BUILDING 1, SUITE 100 FRISCO, TEXAS 75034 TEL: (972) 543-2412 FAX: (214) 387-7781

CONTACT: SCOTT SHIPP

ENGINEER: PAPE-DAWSON ENGINEERS, INC. 6105 TENNYSON PARKWAY, STE 210 PLANO, TEXAS 75027 TEL: (214) 420-8494 CONTACT: DUSTIN WENTZ, PE

SURVEYOR: PAPE-DAWSON CONSULTING ENGINEERS, LLC. 6105 TENNYSON PARKWAY, STE 210 PLANO, TEXAS 75024 TEL: (214) 420-8494 CONTACT: MARCOS A. MADRID, RPLS

PLANNING



То:	Planning & Zoning Commission	Item No. 3d
From:	Jerron Hicks, Planner	
Through:	David Hoover, AICP, Director of Development Services	
Cc:	Suzanne Porter, AICP, Planning Manager	
Re:	Planning & Zoning Commission Meeting – March 5, 2024	

Agenda Item:

Consider and act upon a request for a Site Plan for Frontier Retail Center, Block A, Lot 6, on 16.9± acres, located on the south side of Frontier Parkway and 250± feet east of Dallas Parkway. (DEVAPP-23-0182)

Future Land Use Plan:

The Future Land Use Plan designates this area as Dallas North Tollway District.

Zoning:

The property is zoned Planned Development-69-Retail (Metten Tract).

Conformance:

The Site Plan conforms to the development standards of Planned Development-69.

Description of Agenda Item:

The Site Plan consists of a 132,000 square foot Big Box and gas pumps with an associated kiosk and car wash totaling 1,139 square feet.

Access:

Access is provided from Frontier Parkway and Dallas Parkway. Connectivity will be provided to a future collector street being constructed along the east side of the property. Cross access is provided throughout the overall commercial development.

Landscaping, Open Space, and Screening:

The proposed development complies with all landscaping, open space, and screening requirements.

Companion Item:

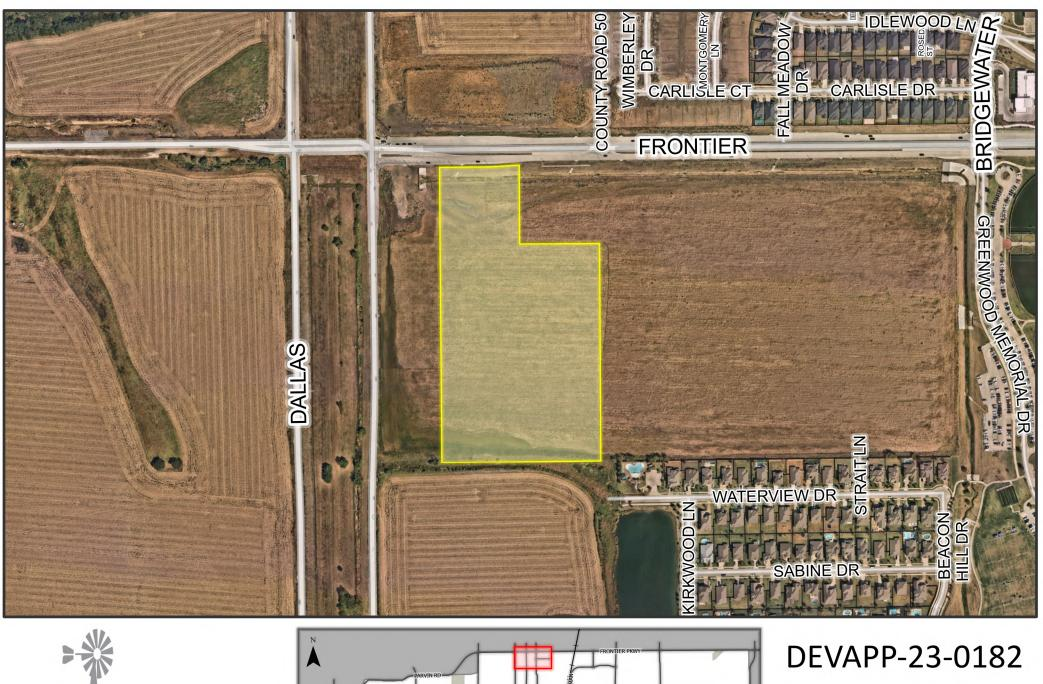
As companion items, the Final Plat (DEVAPP-23-0179) and the Façade Plan (DEVAPP-23-0180) are on this Planning & Zoning Commission agenda.

Attachments:

- 1. Location Map
- 2. Site Plan

Town Staff Recommendation:


Town Staff recommends approval of the Site Plan, subject to Town Council approval.

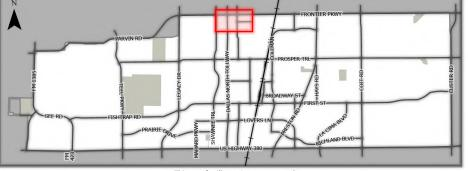


H-E-B

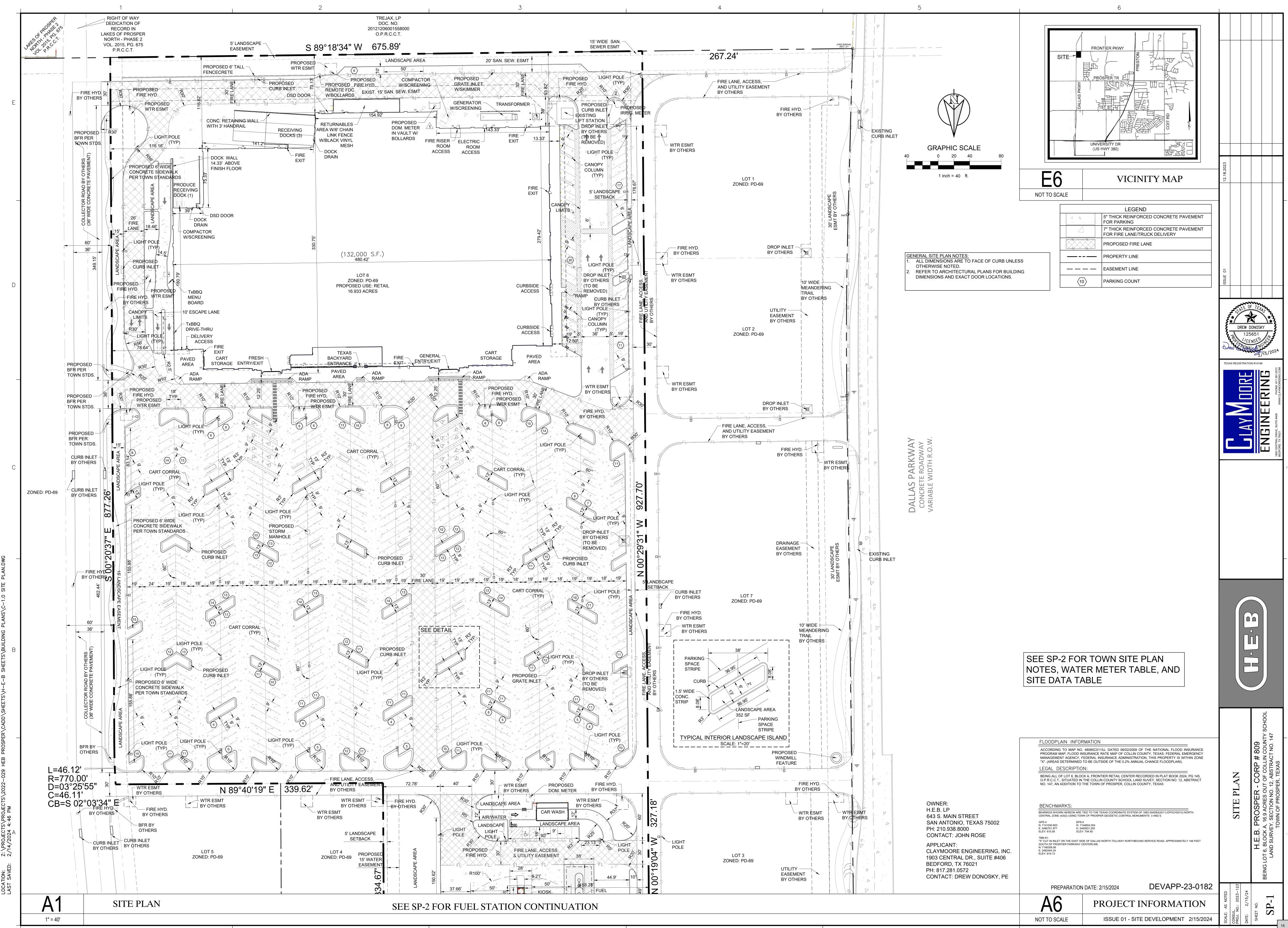
Site Plan

14

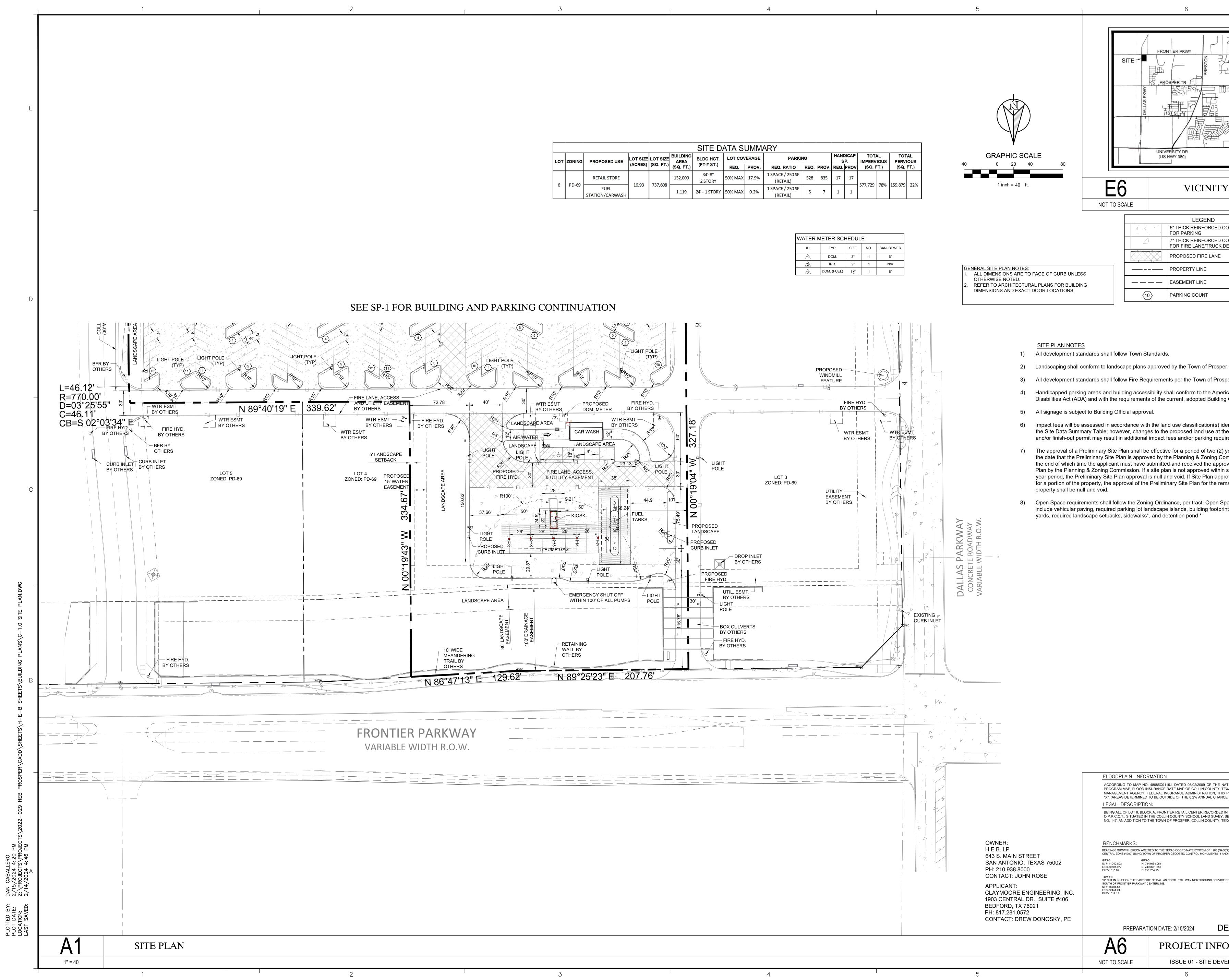




This map for illustration purposes only



DAN CABALLERO 2/15/2024 4:20 PM 2:\PROJECTS\PROJEC 2/14/2024 4:46 PM PLOTTED BY: PLOT DATE: LOCATION: LAST SAVED:



	SITE DATA SUMMARY										
LOT ZONING						BLDG HGT.	LOT COV	ERAGE	PARKING		
		(A	(ACRES) (SQ. FT.)	(FT-# ST.)		REQ.	PROV.	REQ. RATIO	REQ.	F	
6	PD-69	RETAIL STORE	16.02	707.000	132,000	34'-8" 2 STORY	50% MAX	17.9%	1 SPACE / 250 SF (RETAIL)	528	
		FUEL 16.93 73 STATION/CARWASH	737,608 1,119	24' - 1 STORY	50% MAX	0.2%	1 SPACE / 250 SF (RETAIL)	5			

WATE
ID
\triangle
2
3

Y HAP	12.18.2023 1 12.18.2023 1 1 1
CONCRETE PAVEMENT	Issue of
er. per. icans with g Code. entified on he time of CO irements. years from ommission, at oval of a Site such two (2) roval is only naining	DREW DONOSKY 125651 CENSE 2/5/2024 TEXAS REGISTRATION #14199 TEXAS REGISTRATION #14199 TEXAS REGISTRATION #14199
bace shall not nt, utility	
	SCHOOL
ATIONAL FLOOD INSURANCE EXAS, FEDERAL EMERGENCY PROPERTY IS WITHIN ZONE EFLOODPLAIN). IN PLAT BOOK 2024, PG 145, SECTION NO. 12, ABSTRACT EXAS 83(2011) EPOCH2013) NORTH ND 5:	SITE PLAN H.E.B. PROSPER - CORP # 809 BEING LOT 6, BLOCK A, 16.9 ACRES OUT OF COLLIN COUNTY SCHOOL LAND SURVEY, SECTION NO. 12, ABSTRACT NO. 147 TOWN OF PROSPER, TEXAS
EVAPP-23-0182 DRMATION ELOPMENT 2/15/2024	SCALE: AS NOTED CONSUL. PROJ. NO.: 2023-123 DATE: 2/15/24 SHEET NO. SHEET NO. BEING LO

PLANNING



Planning & Zoning Commission	Item No. 3e
Jerron Hicks, Planner	
David Hoover, Director of Development Services	
Suzanne Porter, Planning Manager	
Planning & Zoning Commission Meeting – March 5, 2024	
	Jerron Hicks, Planner David Hoover, Director of Development Services Suzanne Porter, Planning Manager

Agenda Item:

Consider and act upon a request for a Final Plat for Frontier Retail Center, Block A, Lot 6, on 16.9± acres, located on the south side of Frontier Parkway and 250± feet east of Dallas Parkway. (DEVAPP-23-0179)

Future Land Use Plan:

The Future Land Use Plan designates this area as Dallas North Tollway District.

Zoning:

The property is zoned Planned Development-69-Retail (Metten Tract).

Conformance:

The Final Plat conforms to the development standards of Planned Development-69.

Description of Agenda Item:

The purpose of this Final Plat is to dedicate easements necessary for the development of a Big Box, gas pumps, kiosk, and a car wash.

Companion Item:

As companion items, the Site Plan (DEVAPP-23-0182) and the Façade Plan (DEVAPP-23-0180) are on this Planning & Zoning Commission agenda.

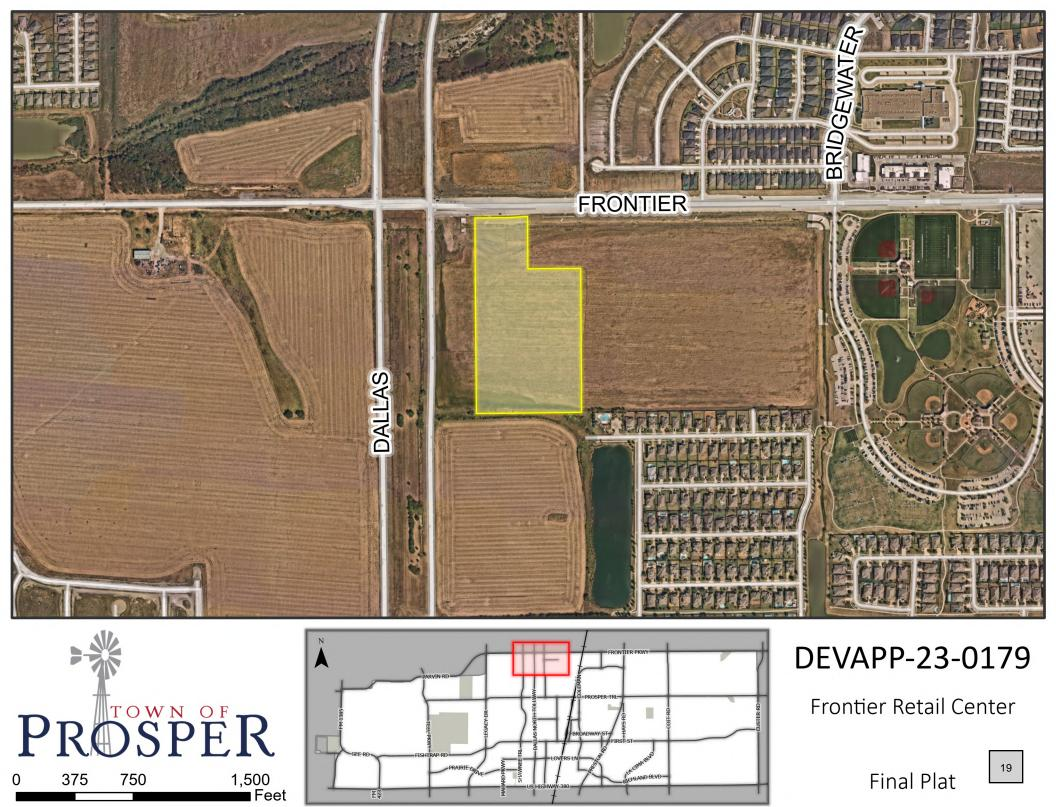
Attached Documents:

- 1. Location Map
- 2. Final Plat

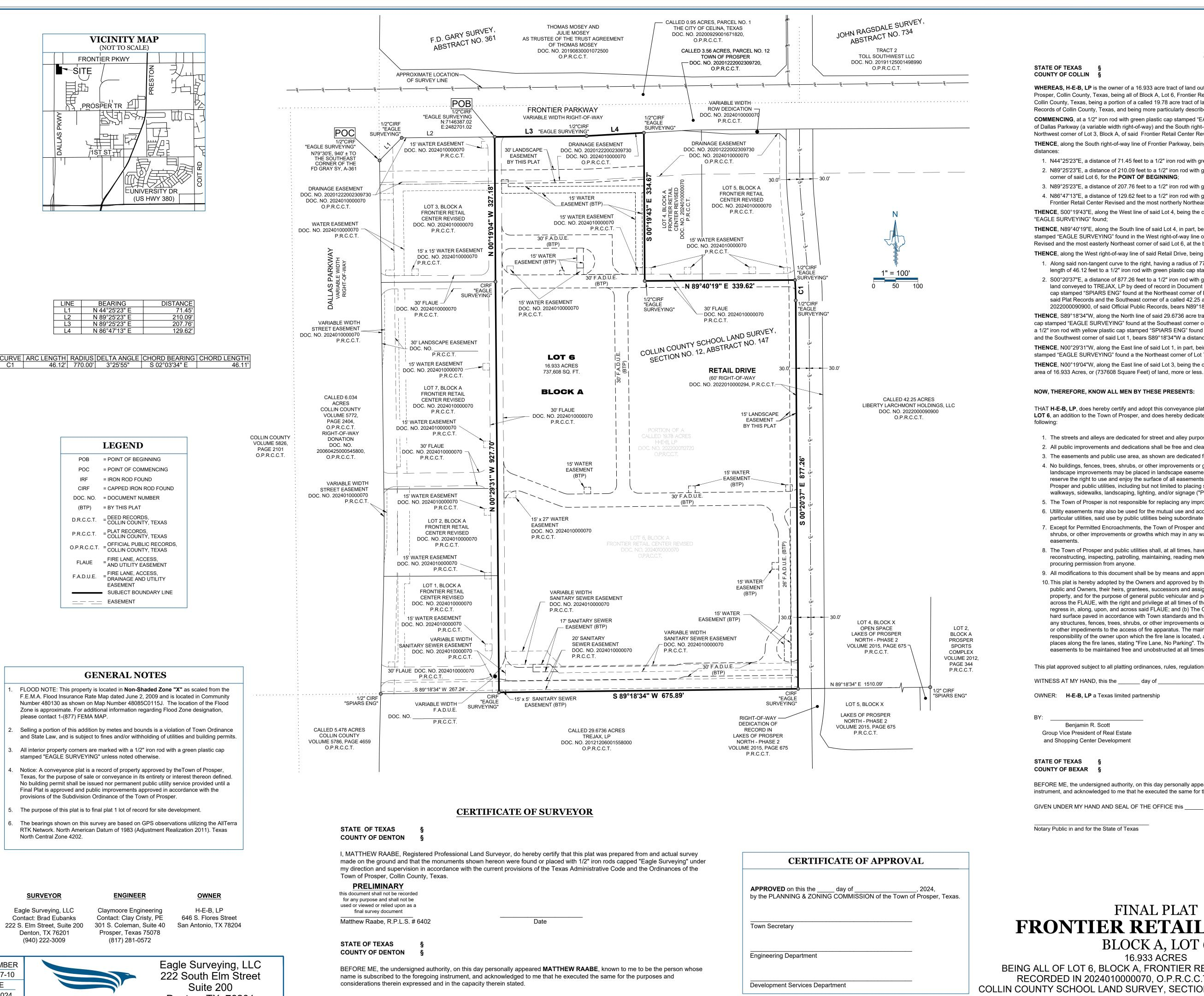
Town Staff Recommendation:

Town Staff recommends approval of the Final Plat, subject to:

- Town Council approval of the Site Plan and Façade Plan, and
 Approval of all additions and/or alterations to the easements and dedications.



s map for illustration purposes only



Notary Public in and for the State of Texas

- F.E.M.A. Flood Insurance Rate Map dated June 2, 2009 and is located in Community Number 480130 as shown on Map Number 48085C0115J. The location of the Flood Zone is approximate. For additional information regarding Flood Zone designation, please contact 1-(877) FEMA MAP.
- and State Law, and is subject to fines and/or withholding of utilities and building permits.
- All interior property corners are marked with a 1/2" iron rod with a green plastic cap stamped "EAGLE SURVEYING" unless noted otherwise.
- Notice: A conveyance plat is a record of property approved by the Town of Prosper, Texas, for the purpose of sale or conveyance in its entirety or interest thereon defined. No building permit shall be issued nor permanent public utility service provided until a Final Plat is approved and public improvements approved in accordance with the provisions of the Subdivision Ordinance of the Town of Prosper.
- The purpose of this plat is to final plat 1 lot of record for site development.
- The bearings shown on this survey are based on GPS observations utilizing the AllTerra RTK Network. North American Datum of 1983 (Adjustment Realization 2011). Texas North Central Zone 4202.

SURVEYOR

Eagle Surveying, LLC Contact: Brad Eubanks 222 S. Elm Street, Suite 200 Denton, TX 76201 (940) 222-3009

2103.017-10

DATE

02/27/2024

REVISION

DRAWN BY

BE



Denton, TX 76201 940.222.3009 www.eaglesurveying.com TX Firm # 10194177

GIVEN UNDER MY HAND AND SEAL OF THE OFFICE this _____ day of _____, 2024.

OWNERS CERTIFICATE

STATE OF TEXAS COUNTY OF COLLIN

WHEREAS, H-E-B, LP is the owner of a 16.933 acre tract of land out of the Collin County School Land Survey, Section No. 12, Abstract No. 147, situated in the Town of Prosper, Collin County, Texas, being all of Block A, Lot 6, Frontier Retail Center Revised, a subdivision of record in Document Number 2024010000070, of the Plat Records of Collin County, Texas, being a portion of a called 19.78 acre tract of land conveyed to H-E-B, LP by deed of record in Document No. 2022000112720, of the Official Public Records of Collin County, Texas, and being more particularly described by metes and bounds as follows:

COMMENCING, at a 1/2" iron rod with green plastic cap stamped "EAGLE SURVEYING" found at the South end of a corner clip at the intersection of the East right-of-way line of Dallas Parkway (a variable width right-of-way) and the South right-of-way line of Frontier Parkway (County Road No. 5, a variable width right-of-way), being the most Westerly Northwest corner of Lot 3, Block A, of said Frontier Retail Center Revised;

THENCE, along the South right-of-way line of Frontier Parkway, being the common North line of said Frontier Retail Center Revised, the following five (5) courses and

1. N44°25'23"E, a distance of 71.45 feet to a 1/2" iron rod with green plastic cap stamped "EAGLE SURVEYING" found at the North end of said corner clip:

2. N89°25'23"E, a distance of 210.09 feet to a 1/2" iron rod with green plastic cap stamped "EAGLE SURVEYING" found at Northeast corner of said Lot 3 and the Northwest corner of said Lot 6, for the **POINT OF BEGINNING**;

3. N89°25'23"E, a distance of 207.76 feet to a 1/2" iron rod with green plastic cap stamped "EAGLE SURVEYING" found;

4. N86°47'13"E, a distance of 129.62 feet to a 1/2" iron rod with green plastic cap stamped "EAGLE SURVEYING" found at the Northwest corner of Lot 4, Block A, of said Frontier Retail Center Revised and the most northerly Northeast corner of said Lot 6;

THENCE, S00°19'43"E, along the West line of said Lot 4, being the common East line of said Lot 6, a distance of 334.67 feet to a 1/2" iron rod with green plastic cap stamped "EAGLE SURVEYING" found; THENCE, N89°40'19"E, along the South line of said Lot 4, in part, being the common North line of said Lot 6, a distance of 339.62 feet to a 1/2" iron rod with green plastic cap

stamped "EAGLE SURVEYING" found in the West right-of-way line of Retail Drive (a 60' right-of-way), at the Southeast corner of Lot 5, Block A, of said Frontier Retail Center Revised and the most easterly Northeast corner of said Lot 6, at the beginning of a non-tangent curve to the right;

THENCE, along the West right-of-way line of said Retail Drive, being the common East line of said Lot 6, the following two (2) courses and distances:

1. Along said non-tangent curve to the right, having a radius of 770.00 feet, a chord bearing of S02°03'34"E, a chord length of 46.11 feet, a delta angle of 03°25'55", an arc length of 46.12 feet to a 1/2" iron rod with green plastic cap stamped "EAGLE SURVEYING" found;

2. S00°20'37"E, a distance of 877.26 feet to a 1/2" iron rod with green plastic cap stamped "EAGLE SURVEYING" found in the North line of a called 29.6736 acre tract of land conveyed to TREJAX, LP by deed of record in Document No. 20121206001558000 of said Official Public Records, from which a 1/2 inch iron rod with yellow plastic cap stamped "SPIARS ENG" found at the Northeast corner of Lot 4, Block X of Lakes of Prosper North - Phase 2, a subdivision of record in Volume 2015, Page 675 of said Plat Records and the Southeast corner of a called 42.25 acre tract of land conveyed to Liberty Larchmont Holdings, LLC by deed of record in Document Number 2022000090900, of said Official Public Records, bears N89°18'34"E, a distance of 1,510.09 feet;

THENCE, S89°18'34"W, along the North line of said 29.6736 acre tract, being the common South line of said Lot 6, a distance of 675.89 feet to a 1/2" iron rod with green plastic cap stamped "EAGLE SURVEYING" found at the Southeast corner of Lot 1, Block A, of said Frontier Retail Center Revised and the Southwest corner of said Lot 6, from which a 1/2" iron rod with yellow plastic cap stamped "SPIARS ENG" found in the East right-of-way line of said Dallas Parkway, being the Northwest corner of said 29.6736 acre tract and the Southwest corner of said Lot 1, bears S89°18'34"W a distance of 267.24 feet;

THENCE, N00°29'31"W, along the East line of said Lot 1, in part, being the common West line of said Lot 6, a distance of 927.70 feet to a 1/2" iron rod with green plastic cap stamped "EAGLE SURVEYING" found a the Northeast corner of Lot 7, Block A of said Frontier Retail Center Revised and the Southeast corner of said Lot 3; THENCE, N00°19'04"W, along the East line of said Lot 3, being the common West line of said Lot 6, a distance of 327.18 feet to the POINT OF BEGINNING and containing an

NOW, THEREFORE, KNOW ALL MEN BY THESE PRESENTS

THAT H-E-B, LP, does hereby certify and adopt this conveyance plat designating the herein described property as FRONTIER RETAIL CENTER 2ND REVISION, BLOCK A, LOT 6, an addition to the Town of Prosper, and does hereby dedicate to the public use forever, the streets and alleys shown hereon, H-E-B, LP, does herein certify the

1. The streets and alleys are dedicated for street and alley purposes.

2. All public improvements and dedications shall be free and clear of all debt, liens and/or monetary encumbrances

3. The easements and public use area, as shown are dedicated for the public use forever for the purposes indicated on this plat.

4. No buildings, fences, trees, shrubs, or other improvements or growths shall be constructed or placed upon, over or across the easements as shown, except that landscape improvements may be placed in landscape easements in approved by the Town of Prosper. Notwithstanding the foregoing, the Owners of the property hereby reserve the right to use and enjoy the surface of all easements dedicated hereby for all purposes that do not interfere with the use of said easements by the Town of Prosper and public utilities, including but not limited to placing surface materials over and across said easement and to use the same for parking areas, driveways, walkways, sidewalks, landscaping, lighting, and/or signage ("Permitted Encroachments").

5. The Town of Prosper is not responsible for replacing any improvements in, under, or over any easements caused by maintenance or repair.

6. Utility easements may also be used for the mutual use and accommodation of all public utilities desiring to use or using the same unless the easement limits the user to particular utilities, said use by public utilities being subordinate to the public's and Town of Prosper's use thereof.

7. Except for Permitted Encroachments, the Town of Prosper and public utilities shall have the tight to remove and keep removed all or part of any buildings, fences, trees, shrubs, or other improvements or growths which may in any way endanger or interfere with the construction, maintenance, or efficiency of their respective systems in the easements.

8. The Town of Prosper and public utilities shall, at all times, have the full right of ingress and egress to or from their respective easements for the purpose of constructing reconstructing, inspecting, patrolling, maintaining, reading meters, and adding or removing all or parts of their respective systems without the necessity at any time procuring permission from anyone.

9. All modifications to this document shall be by means and approved by the Town of Prosper.

10. This plat is hereby adopted by the Owners and approved by the Town of Prosper (Called "Town") subject to the following conditions which shall be binding upon the public and Owners, their heirs, grantees, successors and assigns: (a) FLAUE may be utilized by any person or the general public for ingress and egress to other real property, and for the purpose of general public vehicular and pedestrian use and access, and for the Fire Department, Police, and emergency use in along, upon, and across the FLAUE, with the right and privilege at all times of the Town of Prosper, its agents, employees, workmen, and representatives having ingress, egress, and regress in, along, upon, and across said FLAUE; and (b) The Owners covenant and agree that they shall construct upon the FLAUE, as dedicated and shown hereon, a hard surface paved in accordance with Town standards and that they shall maintain the same in a state of good repair at all times and keep the same free and clear of any structures, fences, trees, shrubs, or other improvements or obstruction, including but not limited to the parking, loading, or unloading of motor vehicles, trailers, boats, or other impediments to the access of fire apparatus. The maintenance of pavement in accordance to Town standards of the fire lane portions of the FLAUE is the responsibility of the owner upon which the fire lane is located, and each such owner shall post and maintain signage in accordance with Town standards in conspicuous places along the fire lanes, stating "Fire Lane, No Parking". The police or their duly authorized representative is hereby authorized to cause such fire lanes and utility easements to be maintained free and unobstructed at all times for fire department and emergency use.

This plat approved subject to all platting ordinances, rules, regulations and resolutions of the Town of Prosper, Texas.

WITNESS AT MY HAND, this the _____ day of _____, 2024.

OWNER: **H-E-B**, **LP** a Texas limited partnership

Benjamin R. Scott Group Vice President of Real Estate and Shopping Center Development

STATE OF TEXAS COUNTY OF BEXAR

BEFORE ME, the undersigned authority, on this day personally appeared BENJAMIN R. SCOTT, known to me to be the person whose name is subscribed to the foregoing instrument, and acknowledged to me that he executed the same for the purposes and considerations therein expressed and in the capacity therein stated.

GIVEN UNDER MY HAND AND SEAL OF THE OFFICE this _____ day of _____, 2024

Notary Public in and for the State of Texas

FINAL PLAT **FRONTIER RETAIL CENTER**

BLOCK A, LOT 6 16.933 ACRES

BEING ALL OF LOT 6, BLOCK A, FRONTIER RETAIL CENTER REVISED RECORDED IN 2024010000070, O.P.R.C.C.T., SITUATED IN THE COLLIN COUNTY SCHOOL LAND SURVEY, SECTION NO. 12, ABSTRACT No. 147, AN ADDITION TO THE TOWN OF PROSPER, COLLIN COUNTY, TEXAS PREPARATION DATE: FEBRUARY 27, 2024

CASE No. DEVAPP-23-0179

PAGE 1 OF 1

PLANNING



То:	Planning & Zoning Commission	Item No. 3f
From:	Jerron Hicks, Senior Planner	
Through:	David Hoover, AICP, Director of Development Services	
Cc:	Suzanne Porter, AICP, Planning Manager	
Re:	Planning & Zoning Commission Meeting – March 5, 2024	

Agenda Item:

Consider and act upon a request for a Façade Plan for Frontier Retail Center, Block A, Lot 6, on 16.9± acres, located on the south side of Frontier Parkway and 250± feet east of Dallas Parkway. (DEVAPP-23-0180)

Future Land Use Plan:

The Future Land Use Plan designates this area as the Dallas North Tollway District.

Zoning:

The property is zoned Planned Development-69-Retail (Metten Tract).

Conformance:

The Façade Plan conforms to the development standards of Planned Development-69.

Description of Agenda Item:

The Façade Plan is for both a big box and gas pumps with an associated kiosk and car wash.

Companion Item:

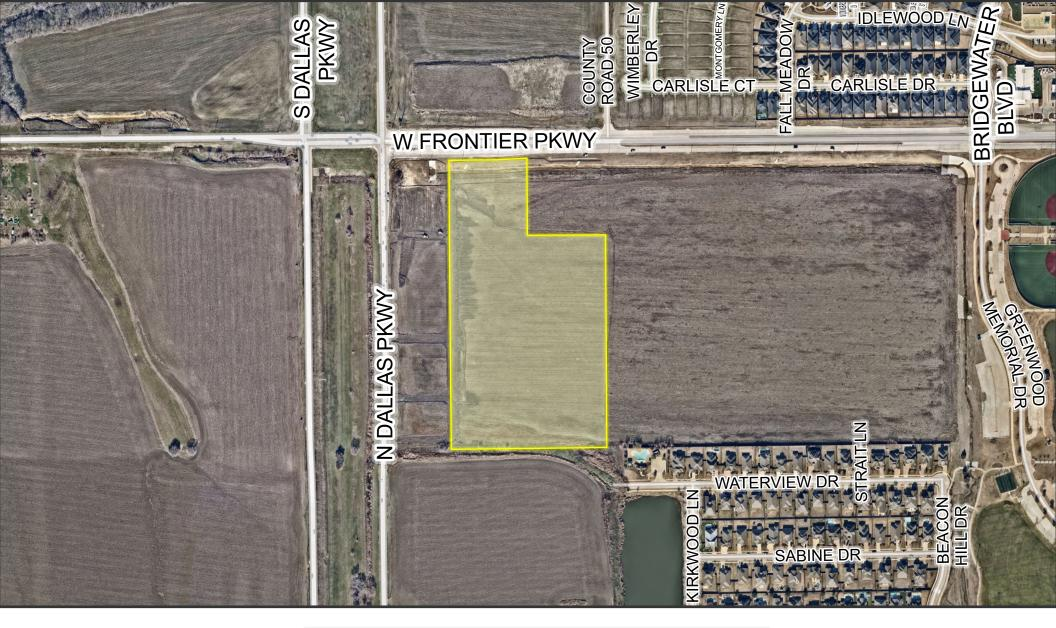
As companion items, the Site Plan (DEVAPP-23-0182) and the Final Plat (DEVAPP-23-0179) are on this Planning & Zoning Commission agenda.


Attachments:

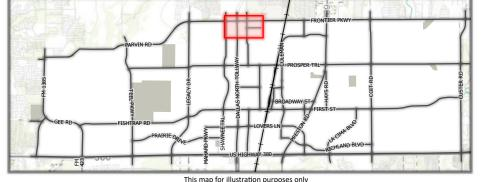
- 1. Location Map
- 2. Façade Plan

Town Staff Recommendation:

Town Staff recommends approval of the Façade Plan, subject to Town Council approval.

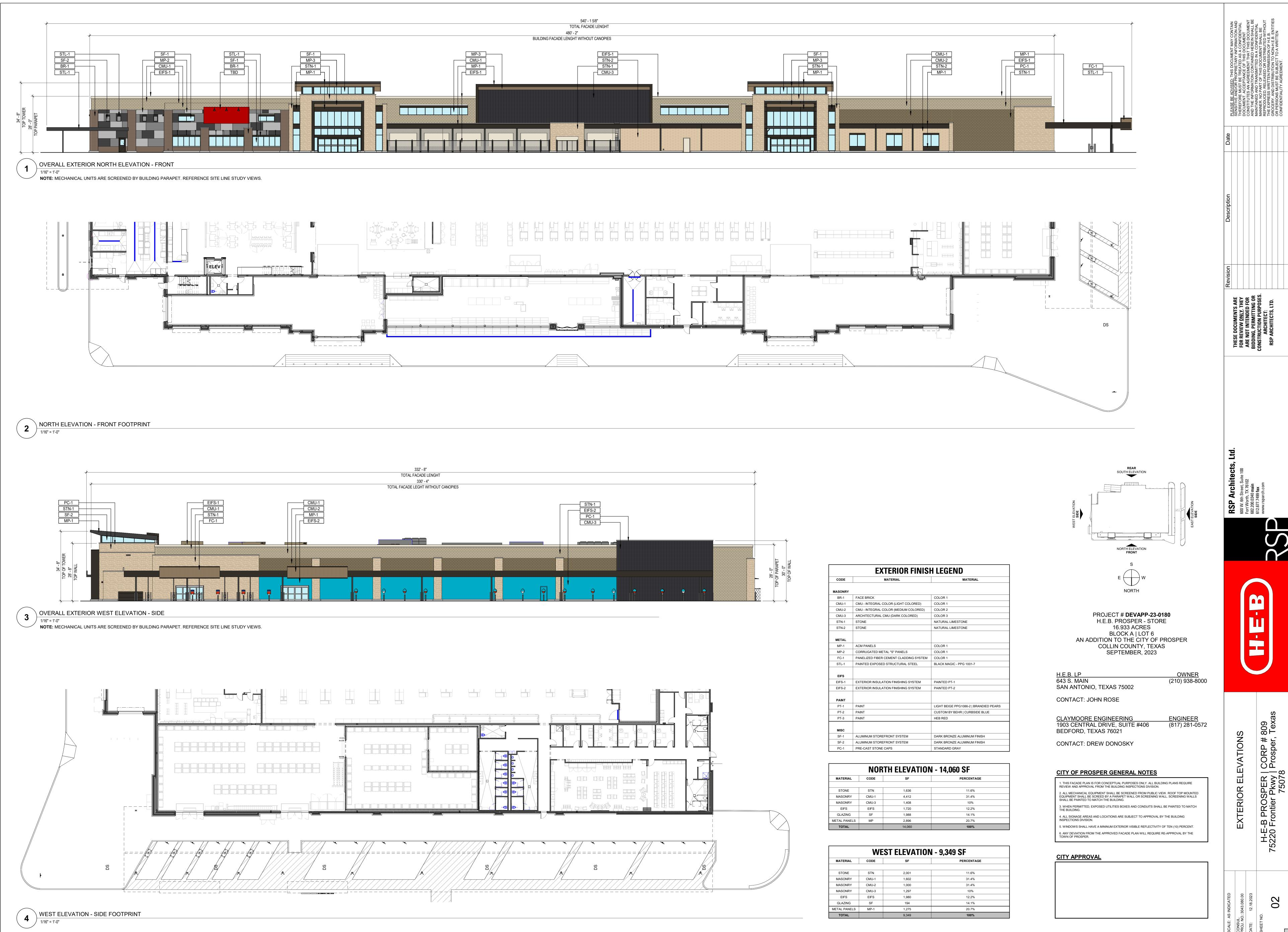






DEVAPP-23-0180

HEB Prosper Store



12/18/2023 12:32:48 PM

	EXTERIOR FINISI	H LEGEND
CODE	MATERIAL	MATERIAL
MASONRY		
BR-1	FACE BRICK	COLOR 1
CMU-1	CMU - INTEGRAL COLOR (LIGHT COLORED)	COLOR 1
CMU-2	CMU - INTEGRAL COLOR (MEDIUM COLORED)	COLOR 2
CMU-3	ARCHITECTURAL CMU (DARK COLORED)	COLOR 3
STN-1	STONE	NATURAL LIMESTONE
STN-2	STONE	NATURAL LIMESTONE
METAL		
MP-1	ACM PANELS	COLOR 1
MP-2	CORRUGATED METAL "S" PANELS	COLOR 1
FC-1	PANELIZED FIBER CEMENT CLADDING SYSTEM	COLOR 1
STL-1	PAINTED EXPOSED STRUCTURAL STEEL	BLACK MAGIC - PPG 1001-7
EIFS		
EIFS-1	EXTERIOR INSULATION FINISHING SYSTEM	PAINTED PT-1
EIFS-2	EXTERIOR INSULATION FINISHING SYSTEM	PAINTED PT-2
PAINT		
PT-1	PAINT	LIGHT BEIGE PPG1086-2 BRANDIED PEARS
PT-2	PAINT	CUSTOM BY BEHR CURBSIDE BLUE
PT-3	PAINT	HEB RED
MISC		
SF-1	ALUMINUM STOREFRONT SYSTEM	DARK BRONZE ALUMINUM FINISH
SF-2	ALUMINUM STOREFRONT SYSTEM	DARK BRONZE ALUMINUM FINISH
DO 4		

NOR	TH ELE	ATION	- '	14,060 SF	:

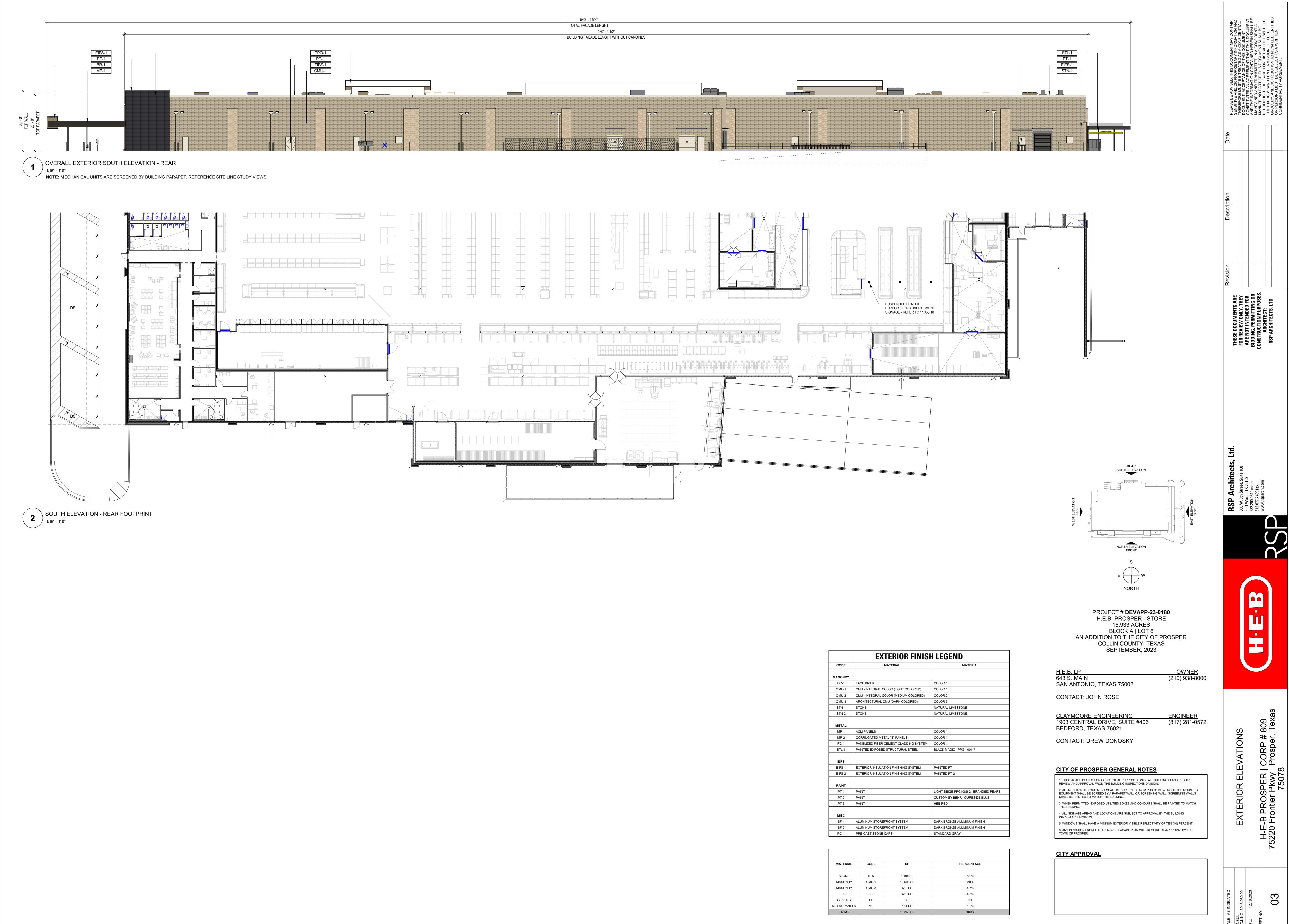
MATERIAL	CODE	SF	PERCENTAGE
STONE	STN	1,636	11.6%
MASONRY	CMU-1	4,412	31.4%
MASONRY	CMU-3	1,408	10%
EIFS	EIFS	1,720	12.2%
GLAZING	SF	1,988	14.1%
METAL PANELS	MP	2,896	20.7%
TOTAL		14,060	100%

WEST ELEVATION - 9,349 SF				
MATERIAL	CODE	SF	PERCENTAGE	
STONE	STN	2,001	11.6%	
MASONRY	CMU-1	1,602	31.4%	
MASONRY	CMU-2	1,000	31.4%	
MASONRY	CMU-3	1,297	10%	
EIFS	EIFS	1,980	12.2%	
GLAZING	SF	194	14.1%	
METAL PANELS	MP-1	1,275	20.7%	
TOTAL		9,349	100%	

CLAYMOORE ENGINEERING	
1903 CENTRAL DRIVE, SUITE #406 BEDFORD, TEXAS 76021	
CONTACT: DREW DONOSKY	

 2. ALL MECHANICAL EQUIPMENT SHALL BE SCREENED FROM PUBLIC VI EQUIPMENT SHALL BE SCREED BY A PARAPET WALL OR SCREENING W SHALL BE PAINTED TO MATCH THE BUILDING. 3. WHEN PERMITTED, EXPOSED UTILITIES BOXES AND CONDUITS SHALL THE BUILDING. 4. ALL SIGNAGE AREAS AND LOCATIONS ARE SUBJECT TO APPROVAL B INSPECTIONS DIVISION. 5. WINDOWS SHALL HAVE A MININUM EXTERIOR VISIBLE REFLECTIVITY 6. ANY DEVIATION FROM THE APPROVED FACADE PLAN WILL REQUIRE I TOWN OF PROSPER. 		THIS FACADE PLAN IS FOR CONCEPTUAL PURPOSES ONLY. ALL BUILD EVIEW AND APPROVAL FROM THE BUILDING INSPECTIONS DIVISION.
 THE BUILDING. 4. ALL SIGNAGE AREAS AND LOCATIONS ARE SUBJECT TO APPROVAL B INSPECTIONS DIVISION. 5. WINDOWS SHALL HAVE A MININUM EXTERIOR VISIBLE REFLECTIVITY 6. ANY DEVIATION FROM THE APPROVED FACADE PLAN WILL REQUIRE I 	E	QUIPMENT SHALL BE SCREED BY A PARAPET WALL OR SCREENING W
INSPECTIONS DIVISION. 5. WINDOWS SHALL HAVE A MININUM EXTERIOR VISIBLE REFLECTIVITY 6. ANY DEVIATION FROM THE APPROVED FACADE PLAN WILL REQUIRE I		
6. ANY DEVIATION FROM THE APPROVED FACADE PLAN WILL REQUIRE I		
	5.	WINDOWS SHALL HAVE A MININUM EXTERIOR VISIBLE REFLECTIVITY
	· ·	

 \sim



12/18/2023 12:33:20 PM

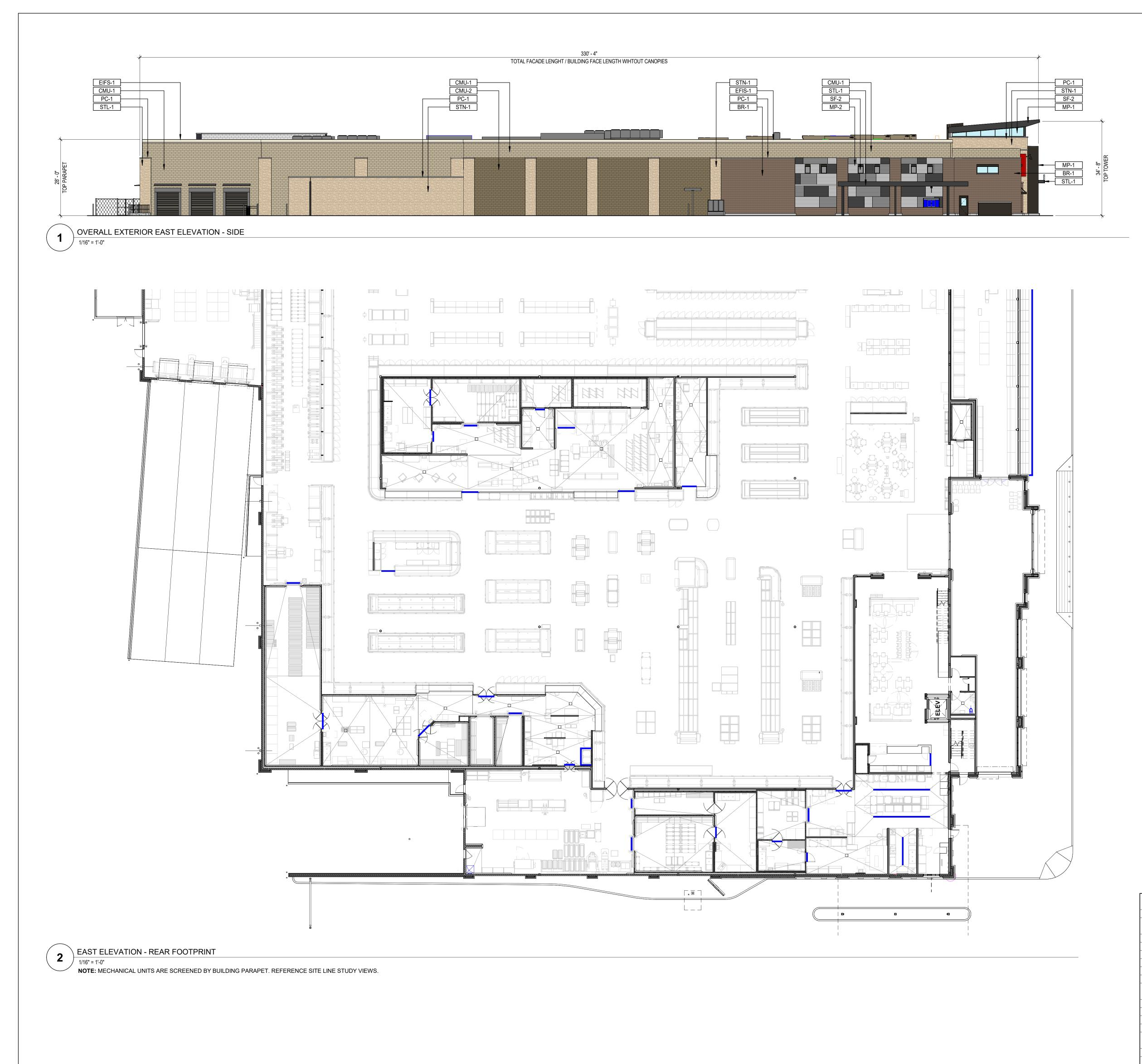
	EXTERIOR FINIS	H LEGEND
CODE	MATERIAL	MATERIAL
MASONRY		
BR-1	FACE BRICK	COLOR 1
CMU-1	CMU - INTEGRAL COLOR (LIGHT COLORED)	COLOR 1
CMU-2	CMU - INTEGRAL COLOR (MEDIUM COLORED)	COLOR 2
CMU-3	ARCHITECTURAL CMU (DARK COLORED)	COLOR 3
STN-1	STONE	NATURAL LIMESTONE
STN-2	STONE	NATURAL LIMESTONE
METAL		
MP-1	ACM PANELS	COLOR 1
MP-2	CORRUGATED METAL "S" PANELS	COLOR 1
FC-1	PANELIZED FIBER CEMENT CLADDING SYSTEM	COLOR 1
STL-1	PAINTED EXPOSED STRUCTURAL STEEL	BLACK MAGIC - PPG 1001-7
EIFS		
EIFS-1	EXTERIOR INSULATION FINISHING SYSTEM	PAINTED PT-1
EIFS-2	EXTERIOR INSULATION FINISHING SYSTEM	PAINTED PT-2
PAINT		
PT-1	PAINT	LIGHT BEIGE PPG1086-2 BRANDIED PEARS
PT-2	PAINT	CUSTOM BY BEHR CURBSIDE BLUE
PT-3	PAINT	HEB RED
MISC		
SF-1	ALUMINUM STOREFRONT SYSTEM	DARK BRONZE ALUMINUM FINISH
SF-2	ALUMINUM STOREFRONT SYSTEM	DARK BRONZE ALUMINUM FINISH
PC-1	PRE-CAST STONE CAPS	STANDARD GRAY

MATERIAL	CODE	SF	PERCENTAGE
STONE	STN	1,184 SF	8.9%
MASONRY	CMU-1	10,608 SF	80%
MASONRY	CMU-3	660 SF	4.7%
EIFS	EIFS	610 SF	4.6%
GLAZING	SF	0 SF	0 %
IETAL PANELS	MP	161 SF	1.2%
TOTAL		13,260 SF	100%

	SEPTEMBER, 202
.B. LP	
s. Main Nantonio	, TEXAS 75002

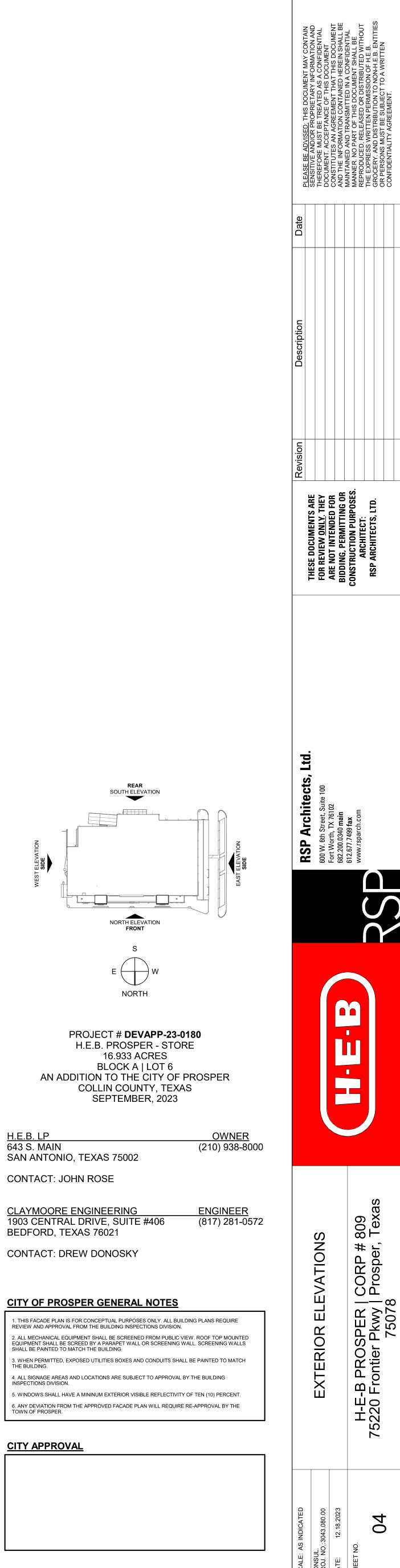
 ALL MECHANICAL EQUIPMENT SHALL BE SCREENED FROM PUBLIC EQUIPMENT SHALL BE SCREED BY A PARAPET WALL OR SCREENING SHALL BE PAINTED TO MATCH THE BUILDING. 	
3. WHEN PERMITTED, EXPOSED UTILITIES BOXES AND CONDUITS SH. THE BUILDING.	AL
4. ALL SIGNAGE AREAS AND LOCATIONS ARE SUBJECT TO APPROVAL INSPECTIONS DIVISION.	- E
5. WINDOWS SHALL HAVE A MININUM EXTERIOR VISIBLE REFLECTIVI	ΓY
6. ANY DEVIATION FROM THE APPROVED FACADE PLAN WILL REQUINTOWN OF PROSPER.	١E

24





12/18/2023 12:33:33 PM



<u>H.E.B. LP</u>
643 S. MAIN
SAN ANTONIO, TEXAS 75002
CONTACT: JOHN ROSE
CLAYMOORE ENGINEERING
1903 CENTRAL DRIVE, SUITE #4

BEDFORD, TEXAS 76021 CONTACT: DREW DONOSKY

CITY OF PROSPER GENERAL NOTES

1. THIS FACADE PLAN IS FOR CONCEPTUAL PURPOSES ONLY. ALL BUIL REVIEW AND APPROVAL FROM THE BUILDING INSPECTIONS DIVISION.
2. ALL MECHANICAL EQUIPMENT SHALL BE SCREENED FROM PUBLIC V EQUIPMENT SHALL BE SCREED BY A PARAPET WALL OR SCREENING V SHALL BE PAINTED TO MATCH THE BUILDING.
3. WHEN PERMITTED, EXPOSED UTILITIES BOXES AND CONDUITS SHAL THE BUILDING.
4. ALL SIGNAGE AREAS AND LOCATIONS ARE SUBJECT TO APPROVAL E INSPECTIONS DIVISION.
5. WINDOWS SHALL HAVE A MININUM EXTERIOR VISIBLE REFLECTIVITY
6. ANY DEVIATION FROM THE APPROVED FACADE PLAN WILL REQUIRE TOWN OF PROSPER.

CITY APPROVAL

EXTERIOR FINISH LEGEND				
CODE		MATERIAL	MATERIAL	
MASONRY				
BR-1	FACE BRICK		COLOR 1	
CMU-1	CMU - INTEGRAL (COLOR (LIGHT COLORED)	COLOR 1	
CMU-2	CMU - INTEGRAL (COLOR (MEDIUM COLORED)	COLOR 2	
CMU-3	ARCHITECTURAL	CMU (DARK COLORED)	COLOR 3	
STN-1	STONE		NATURAL LIMESTONE	
STN-2	STONE		NATURAL LIMESTONE	
METAL				
MP-1	ACM PANELS		COLOR 1	
MP-2	CORRUGATED ME	TAL "S" PANELS	COLOR 1	
FC-1	PANELIZED FIBER	CEMENT CLADDING SYSTEM	COLOR 1	
STL-1	PAINTED EXPOSE	D STRUCTURAL STEEL	BLACK MAGIC - PPG 1001-7	
EIFS				
EIFS-1	EXTERIOR INSULA	TION FINISHING SYSTEM	PAINTED PT-1	
EIFS-2	EXTERIOR INSULATION FINISHING SYSTEM		PAINTED PT-2	
PAINT				
PT-1	PAINT		LIGHT BEIGE PPG1086-2 BRANDIED PEARS	
PT-2	PAINT		CUSTOM BY BEHR CURBSIDE BLUE	
PT-3	PAINT		HEB RED	
MISC				
SF-1	ALUMINUM STORE	FRONT SYSTEM	DARK BRONZE ALUMINUM FINISH	
SF-2	ALUMINUM STORE	FRONT SYSTEM	DARK BRONZE ALUMINUM FINISH	
PC-1	PRE-CAST STONE	CAPS	STANDARD GRAY	
	EAS	ST ELEVATION	- 10,017 SF	
MATERIAL	CODE	SF	PERCENTAGE	
STONE	STN	1,798	17.9%	
MASONRY	CMU-1	3,822	38.1%	
MASONRY	CMU-2	1,593	15.9%	
MASONRY	BR-1	1,339	13.4%	
EIFS	EIFS	397	4%	
GLAZING	SF	142	1.4%	
			0.001	

926

10,017

9.3%

100%

METAL PANELS MP

TOTAL

25



12/18/2023 12:33:00 PM

 \bigcap \frown S 809 Tex: , # بر | CORP | Prospe '8 kwy 5078 PROSP ontier Pl H-E-B 75220 Fro S Ö 26



RIOR SPACE	30'- 1" TOP OF MECHANICAL UNIT	

PROJECT # **DEVAPP-23-0180** H.E.B. PROSPER - STORE 16.933 ACRES BLOCK A | LOT 6 AN ADDITION TO THE CITY OF PROSPER COLLIN COUNTY, TEXAS SEPTEMBER, 2023

SAN ANTONIO, TEXAS 75002

<u>CLAYMOORE ENGINEERING</u> 1903 CENTRAL DRIVE, SUITE #406 BEDFORD, TEXAS 76021

CITY OF PROSPER GENERAL NOTES

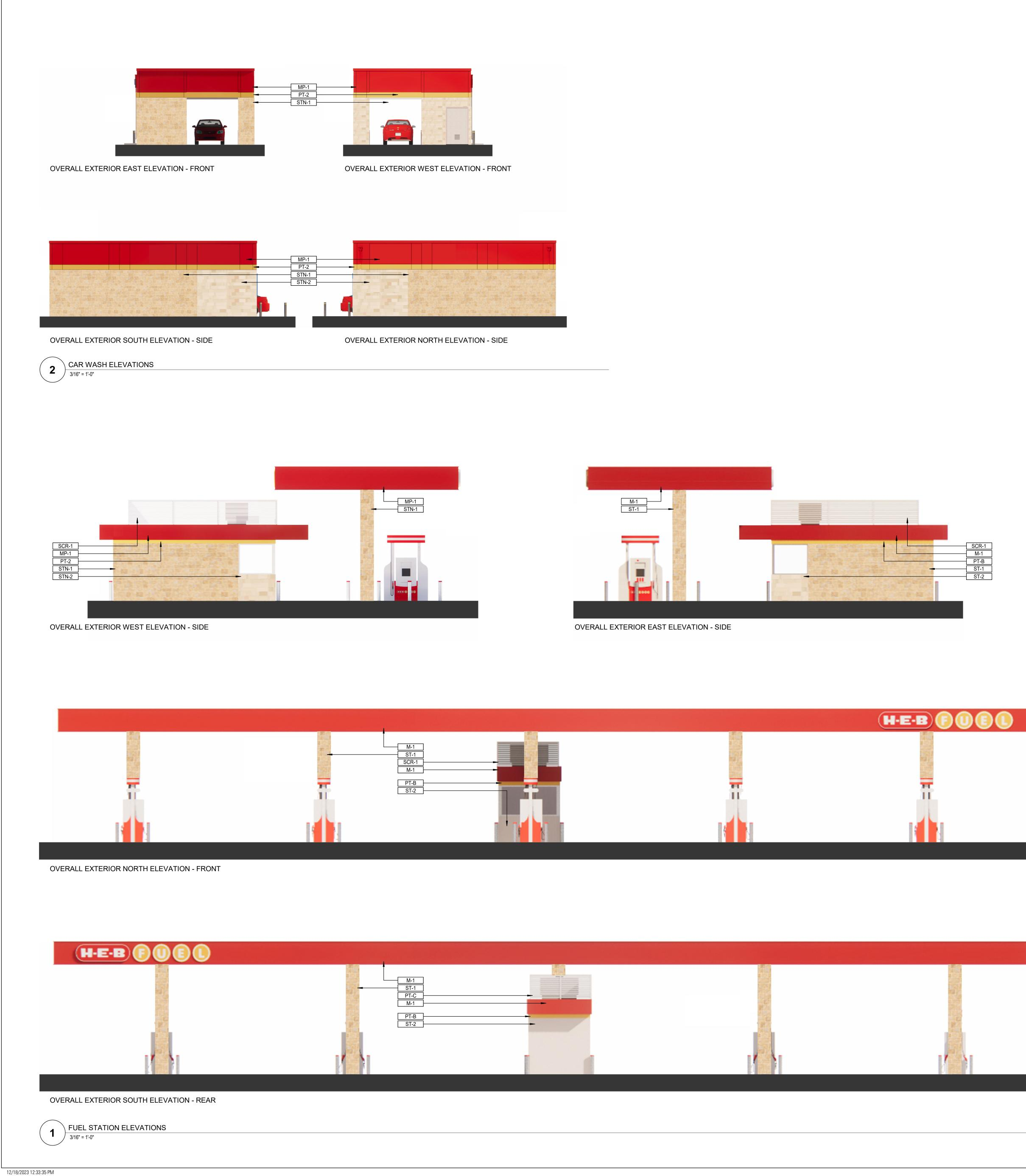
	FOR CONCEPTUAL PURPOSES ONLY. ALL BUIL FROM THE BUILDING INSPECTIONS DIVISION.
	IPMENT SHALL BE SCREENED FROM PUBLIC V CREED BY A PARAPET WALL OR SCREENING V ATCH THE BUILDING.
3. WHEN PERMITTED, EX THE BUILDING.	POSED UTILITIES BOXES AND CONDUITS SHAI
4. ALL SIGNAGE AREAS A INSPECTIONS DIVISION.	ND LOCATIONS ARE SUBJECT TO APPROVAL
5. WINDOWS SHALL HAV	E A MININUM EXTERIOR VISIBLE REFLECTIVITY
6. ANY DEVIATION FROM TOWN OF PROSPER.	THE APPROVED FACADE PLAN WILL REQUIRE



<u>OWNER</u> (210) 938-8000

<u>ENGINEER</u> (817) 281-0572

IC VIEW. ROOF TOP MOUNTED IG WALL. SCREENING WALLS HALL BE PAINTED TO MATCH AL BY THE BUILDING /ITY OF TEN (10) PERCENT. IRE RE-APPROVAL BY THE





EXTERIOR FINISH LEGEND

PROJECT # **DEVAPP-23-0180** H.E.B. PROSPER - STORE 16.933 ACRES BLOCK A | LOT 6 AN ADDITION TO THE CITY OF PROSPER COLLIN COUNTY, TEXAS SEPTEMBER, 2023

<u>H.E.B. LP</u> 643 S. MAIN SAN ANTONIO, TEXAS 75002 CONTACT: JOHN ROSE

<u>CLAYMOORE ENGINEERING</u> 1903 CENTRAL DRIVE, SUITE #406 BEDFORD, TEXAS 76021

CONTACT: DREW DONOSKY

CITY OF PROSPER GENERAL NOTES

1. THIS FACADE PLAN IS FOR CONCEPTUAL PURPOSES ONLY. ALL BUILI REVIEW AND APPROVAL FROM THE BUILDING INSPECTIONS DIVISION.
2. ALL MECHANICAL EQUIPMENT SHALL BE SCREENED FROM PUBLIC VI EQUIPMENT SHALL BE SCREED BY A PARAPET WALL OR SCREENING W SHALL BE PAINTED TO MATCH THE BUILDING.
3. WHEN PERMITTED, EXPOSED UTILITIES BOXES AND CONDUITS SHALL THE BUILDING.
4. ALL SIGNAGE AREAS AND LOCATIONS ARE SUBJECT TO APPROVAL B INSPECTIONS DIVISION.
5. WINDOWS SHALL HAVE A MININUM EXTERIOR VISIBLE REFLECTIVITY
6. ANY DEVIATION FROM THE APPROVED FACADE PLAN WILL REQUIRE TOWN OF PROSPER.

CITY APPROVAL



<u>OWNER</u> (210) 938-8000

ENGINEER (817) 281-0572

JILDING PLANS REQUIRE C VIEW. ROOF TOP MOUNTED G WALL. SCREENING WALLS HALL BE PAINTED TO MATCH L BY THE BUILDING TY OF TEN (10) PERCENT. RE RE-APPROVAL BY THE

PLANNING



То:	Planning & Zoning Commission	Item No. 3g
From:	Dakari Hill, Senior Planner	
Through:	David Hoover, AICP, Director of Development Services	
Cc:	Suzanne Porter, AICP, Planning Manager	
Re:	Planning & Zoning Commission Meeting – March 5, 2024	

Agenda Item:

Consider and act upon a request for a Site Plan for Parvin Pittman Addition, Block 22, Lot 7R, on 0.3± acres, 202 South Parvin Street, located on the northwest corner of Parvin Street and Second Street. (DEVAPP-24-0002)

Future Land Use Plan:

The Future Land Use Plan designates this area as the Old Town District.

Zoning:

The property is zoned Planned Development-125 (Downtown Office District).

Conformance:

The Site Plan conforms to the development standards of Planned Development-125.

Description of Agenda Item:

The Site Plan consists of an office building totaling 1,734 square feet.

Access:

Access is provided from Second Street.

Parking:

Five parking spaces are being provided in the improved right-of-way adjacent to the site on Second Street.

Landscaping, Open Space, and Screening:

The proposed development complies with all landscaping, open space, and screening requirements.

Companion Item:


As a companion item, the Replat (DEVAPP-23-0220) is on this Planning & Zoning Commission agenda.

- Attachments: 1. Location Map
- 2. Site Plan

Town Staff Recommendation:

Town Staff recommends approval of the Site Plan.



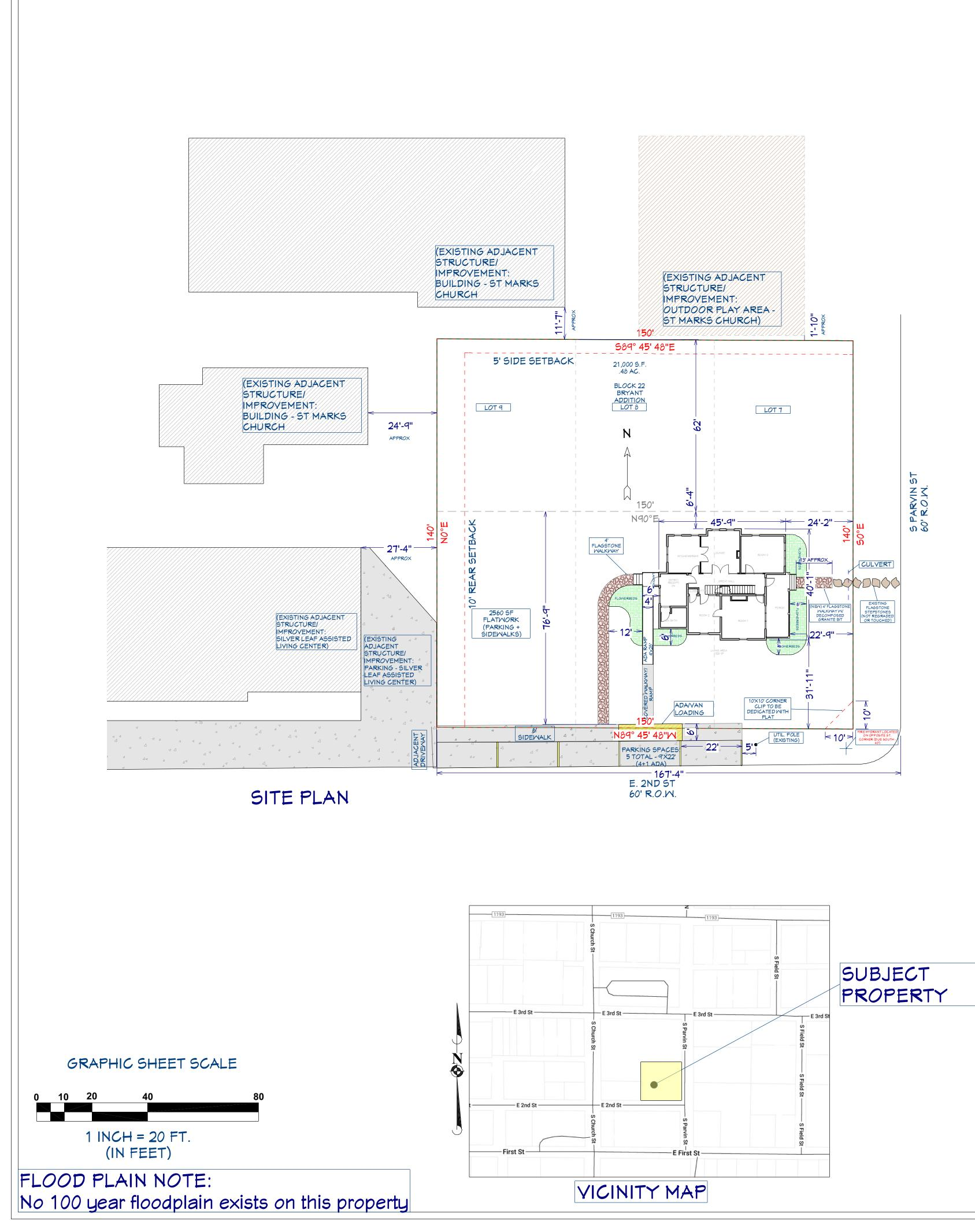




DEVAPP-24-0002

202 S Parvin St

31





SEE LANDSCAPE PLAN FOR ADDITIONAL LANDSCAPING/ HARDSCAPING INFO.

ZONING: PROPOSED LOT AREA: BUILDING A OPEN SPAC OPEN SPAC OFFICE AR BUILDING H LOT COVER FLOOR ARE TOTAL PAR TOTAL PAR HANDICAP HANDICAP SQ. FT. OF *ON-STREET P AND SHALL BE



- 1. All development standards shall follow Towr
- 2. Landscaping shall conform to landscape pla
- 3. All development standards shall follow Fire
- 4. Handicapped parking areas and building ac Disabilities Act (ADA) and with the requirem

5. All signage is subject to Building Official app 6. Impact fees will be assessed in accordance Table; however, changes to the proposed land impact fees and/or parking requirements.

7. The approval of a Preliminary Site Plan shall Preliminary Site Plan is approved by the Plann have submitted and received the approval of a approved within such two (2) year period, the 1 only for a portion of the property, the approval void.

8. Open Space requirements shall follow the Z paving, required parking lot landscape islands, and detention pond *

Any revision to this plan will require Town approximation of the plane of the plane

SITE DATA SUMI	MARY	
	DOWNTOWN OFFICE	REV 08
DUSE:	OFFICE	
	21,000 SF, .48 ACRE	
REA:	1734 SF (GROSS)	Σ
CE REQUIRED:	7% MINIMUM	COM COM
CE PROVIDED:	90%	33-0454 ESIGNS.
EA:	1326 SF	0 9 0 9
HEIGHT:	27' (2 STORIES)	DE33
RAGE:	8%	GNS ME
EA RATIO:	.08	
KING REQUIRED:	4 SPACES (REGULAR)	A A A A A A A A A A A A A A A A A A A
KING PROVIDED:	4 SPACES * (REGULAR)	
PARKING REQUIRED:	1 SP.	Щ Щ Щ Щ Щ Щ Щ Щ Щ Щ Щ Щ Щ Щ Щ Щ Щ Щ Щ
PARKING PROVIDED:	1 SP.*	
IMPERVIOUS SURFACE:	2379 SF	
ARKING LOCATED IN RIGHT-OF-	NAY CANNOT BE RESTRICTED	
OPEN TO THE PUBLIC		
		-
		Z ▼
		л П П П
n Standards.		0
ans approved by the Town of Prospe Requirements per the Town of Pros		
cessibility shall conform to the Amer	•	
nents of the current, adopted Building		
proval.		
with the land use classification(s) id		O V A
d use at the time of CO and/or finish	-oul permit may result in additional	
III be effective for a period of two (2)	years from the date that the	
ning & Zoning Commission, at the er	Z D O Z	
a Site Plan by the Planning & Zoning		
Preliminary Site Plan approval is nul of the Preliminary Site Plan for the r		<u>Š</u> L Ž <u>O</u>
		$\left[\begin{array}{c} \overline{v} & \overline{v} & O \\ \overline{v} & O \end{array} \right]$
Zoning Ordinance, per tract. Open S		
, building footprint, utility yards, requ		
		$\mathcal{O} \propto \mathcal{V}$
		× - ×
roval and will require revisions to an	y corresponding plans to avoid	<u>ם</u>
OWNE		\cap
PITTMAN FINANC		
202 S PAR	VIN ST	
PROSPE	R, TX	
APPLIC	ANT	
PITTMAN FINANC		
202 S PAR		
PROSPE	K, IX	
ENGIN	FFR	DATE:
NAVEEN KHAMMA		
TURNKEY		2/27/2024
#2770 MAIN	•	SCALE:
FRISCO, TE	ARD 10000	1/4"=1'
TOININI DE DODGDED	SUBMITTAL INFORMATION	SHEET:
I OF NIN OF FRODERS	JUDITITAL INFURMATION	
TRUJECI NO	. DEVAPP-24-0002	
	ZO	NE-23-0028

PLANNING



То:	Planning & Zoning Commission	Item No. 3h
From:	Dakari Hill, Senior Planner	
Through:	David Hoover, AICP, Director of Development Services	
Cc:	Suzanne Porter, AICP, Planning Manager	
Re:	Planning & Zoning Commission Meeting – March 5, 2024	

Agenda Item:

Consider and act upon a request for a Site Plan for Prosper High School, 301 Eagle Drive, and Reynolds Middle School, 700 North Coleman Street, Additions, Block 1, Lot 1R-1, on 73.8± acres, located on the southeast corner of Coleman Street and Eagle Lane. (DEVAPP-24-0012)

Future Land Use Plan:

The Future Land Use Plan designates this area as Medium Density Residential.

Zoning:

The property is zoned Single Family-15 (SF-15).

Conformance:

The Site Plan conforms to the development standards of Single Family-15.

Description of Agenda Item:

The Site Plan additions include:

- Maintenance Building 24,587 square feet
- Agricultural Center 4,845 square feet
- Classroom Addition (6 New Classrooms) 4,154 square feet
- The relocation of the temporary buildings
- Construction of a bypass road for buses

Access:

Access is provided from Coleman Street, Church Street, Eagle Lane, Gorgeous Road, Seventh Street, and Eighth Street.

Landscaping, Open Space, and Screening: The proposed development complies with all landscaping, open space, and screening requirements.

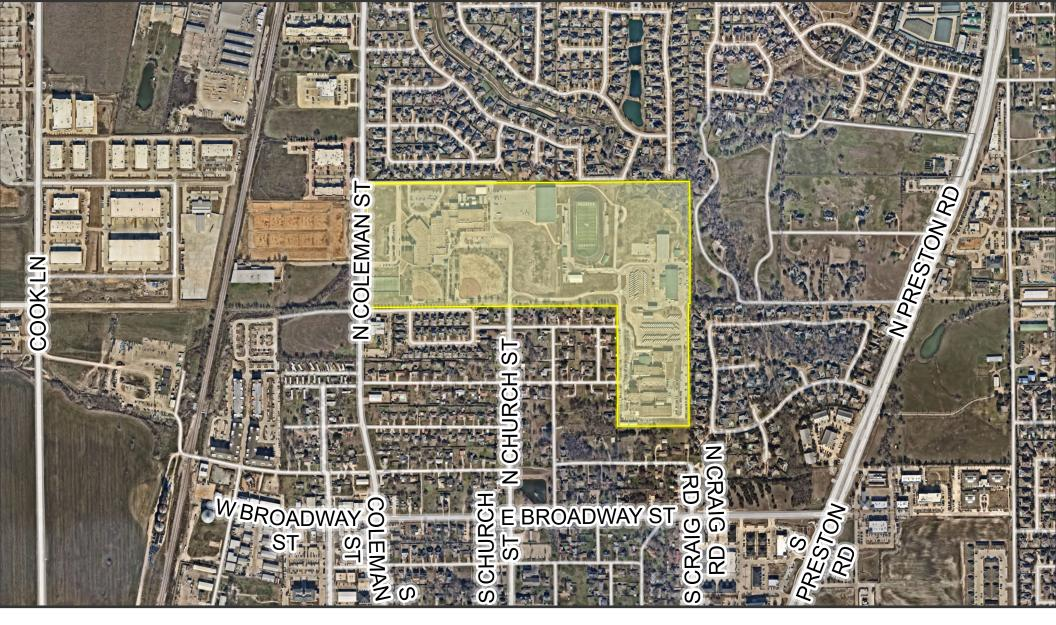
Companion Item:


As a companion item, a Replat (DEVAPP-24-0014) is on this Planning & Zoning Commission agenda.

Attachments:

- 1. Location Map
- 2. Site Plan

<u>Town Staff Recommendation:</u> Town Staff recommends approval of the Site Plan.





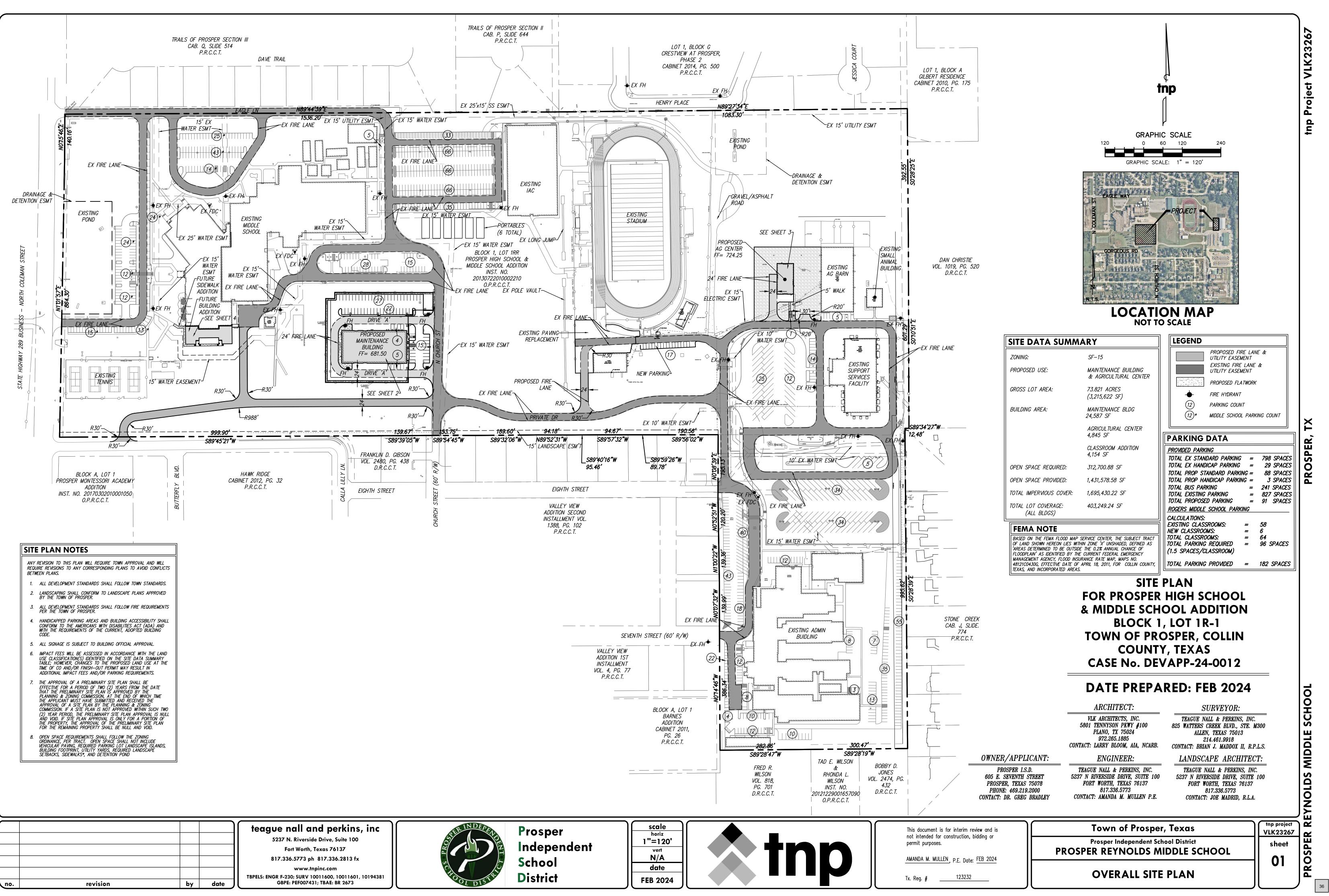


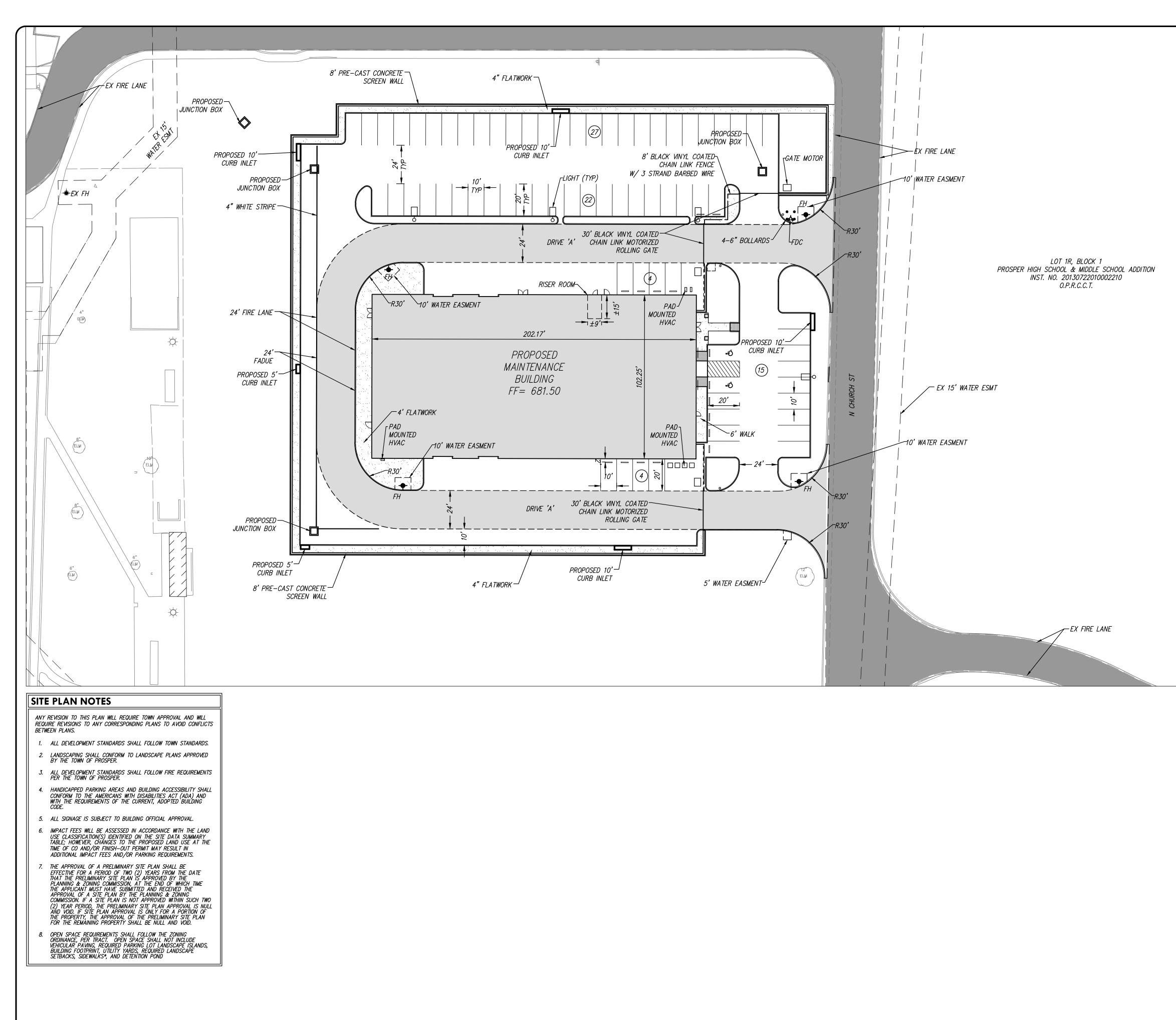
DEVAPP-24-0012

PROSPER HIGH SCHOOL & MIDDLE SCHOOL


35

Site Plan






				teague nall and perkins, inc
				5237 N. Riverside Drive, Suite 100
				Fort Worth, Texas 76137
				817.336.5773 ph 817.336.2813 fx
				www.tnpinc.com
				TBPELS: ENGR F-230; SURV 10011600, 10011601, 10194381
no.	revision	by	date	GBPE: PEF007431; TBAE: BR 2673

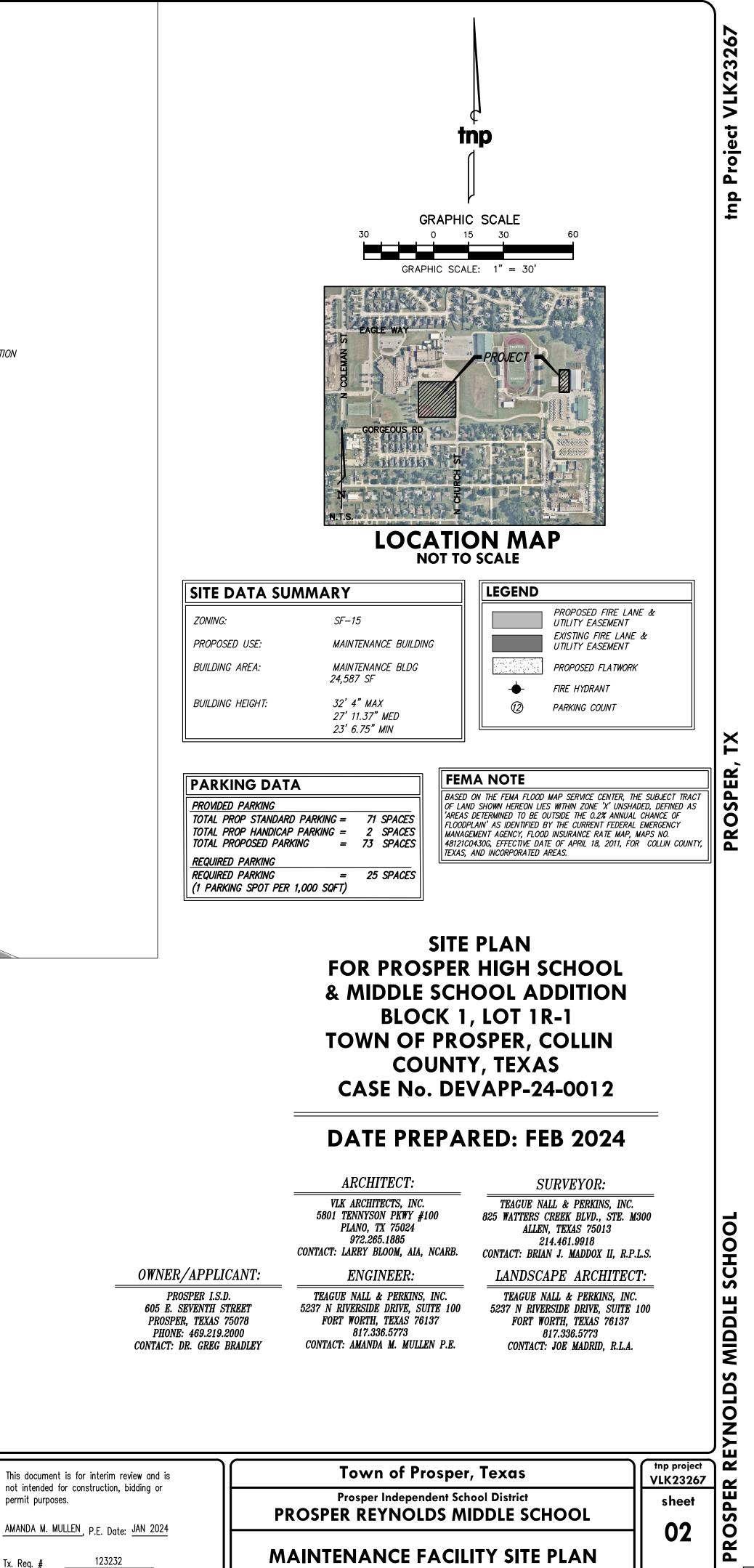


Prosper Independent School District

	scale
	horiz
	1"=30'
	vert
	N/A
	date
J	JAN 2024

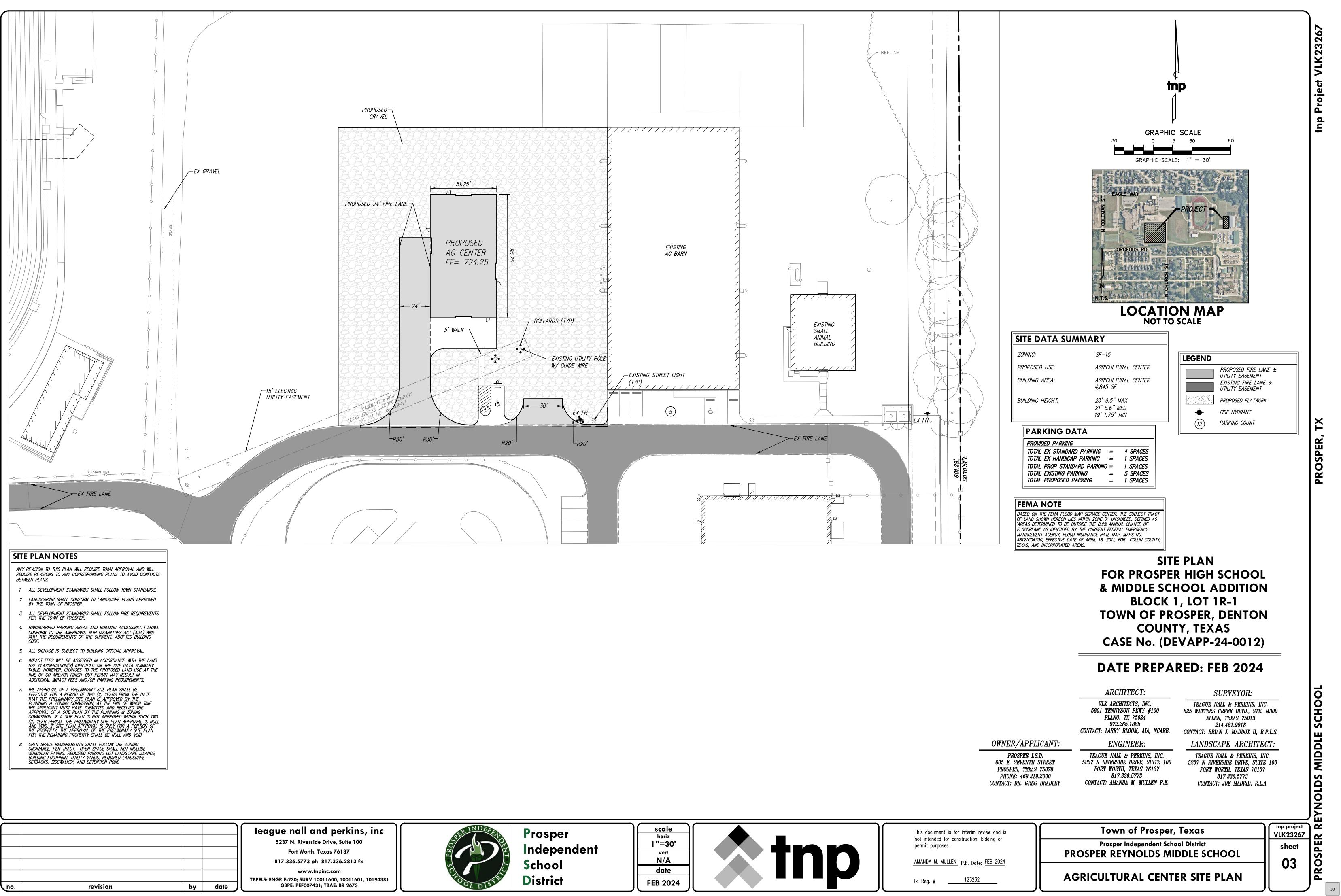


permit purposes.

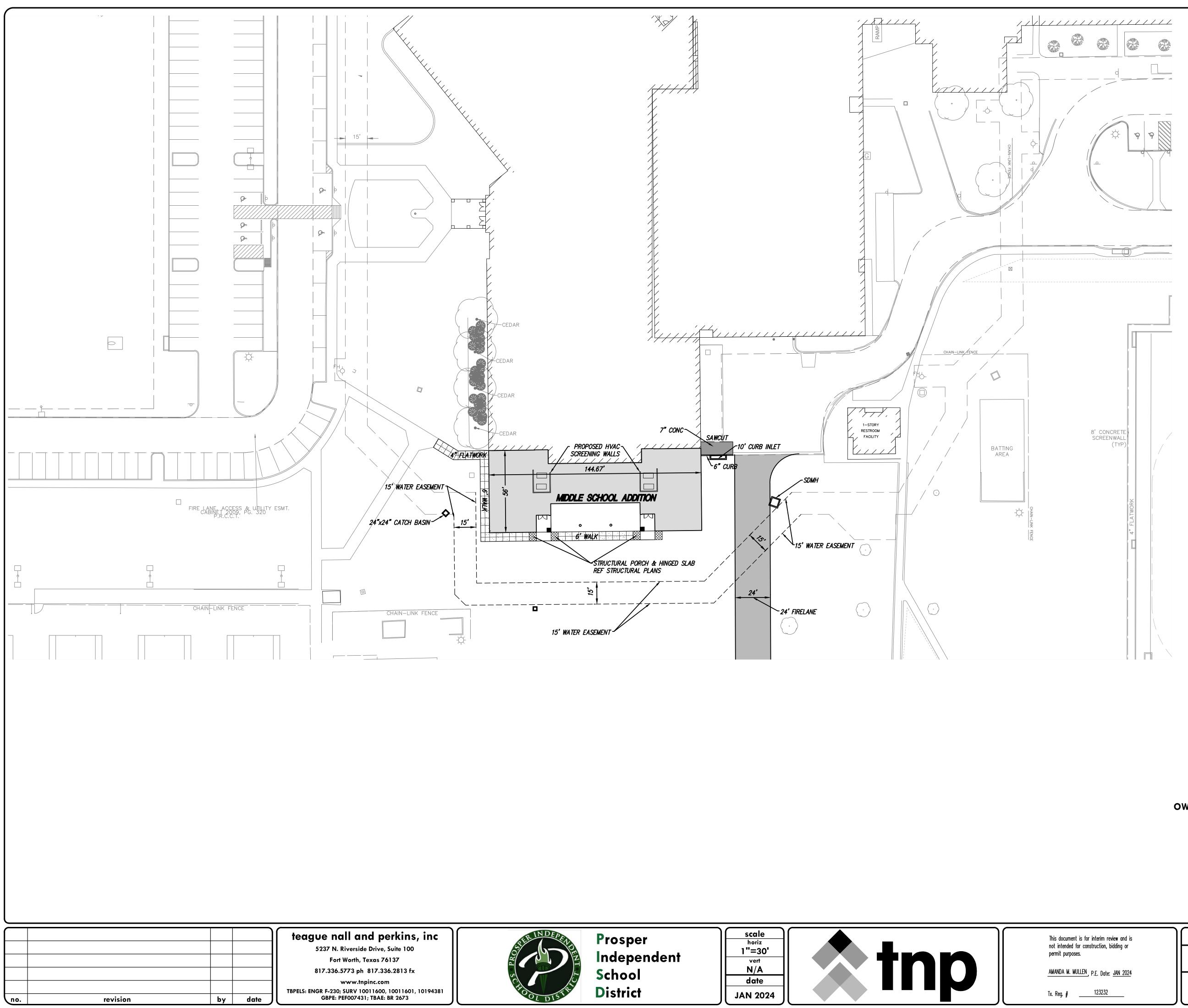


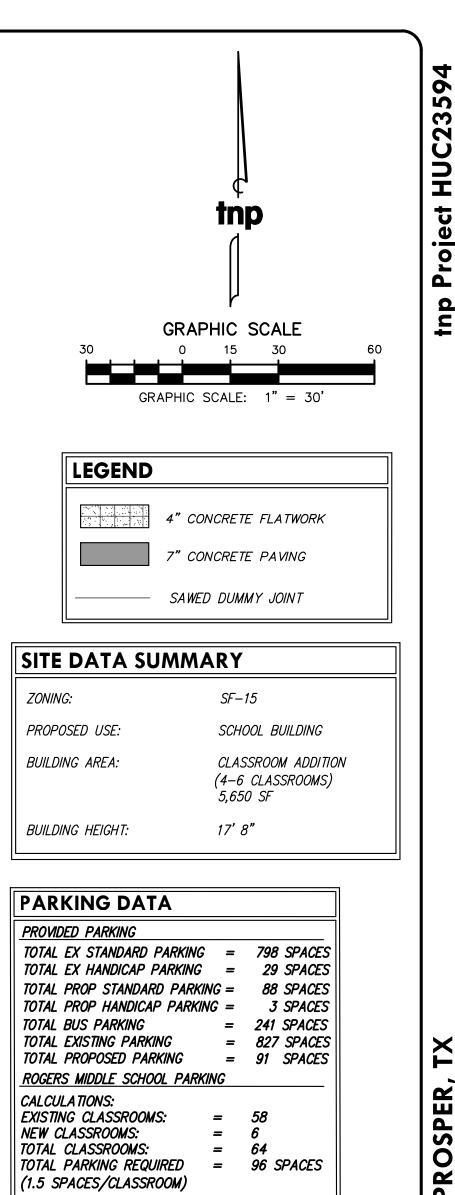
123232 Tx. Reg. # ____

37



817.336.5773			
www			
TBPELS: ENGR F-230; SURV			
GBPE: PEE007	مليبهم	har	





SITE PLAN FOR PROSPER HIGH SCHOOL **& MIDDLE SCHOOL ADDITION** BLOCK 1, LOT 1R-1 TOWN OF PROSPER, COLLIN COUNTY, TEXAS CASE No. DEVAPP-24-0012

DATE PREPARED: FEB 2024

OWNER/APPLICANT:

PROSPER I.S.D 605 EAST SEVENTH STREET PROSPER, TEXAS 75078 CONTACT: DR. GREG BRADLEY PHONE: 469.219.200

ENGINEER:

TOTAL PARKING PROVIDED = 182 SPACES



teague nall & perkins 5237 N Riverside Drive, Suite 100 Fort Worth, Texas 76137 817.336.5773 ph 817.336.2813 fx **TBPE** Registration No. F-230 www.tnpinc.com

Town of Prosper, Texas Prosper Independent School District PROSPER REYNOLDS MIDDLE SCHOOL

CLASSROOM ADDITION SITE PLAN

EYNOLDS MIDDLE SCHOOL tnp project HUC23594 sheet 04

39

0 HUC2359

PLANNING



То:	Planning & Zoning Commission	Item No. 3i
From:	Dakari Hill, Senior Planner	
Through:	David Hoover, AICP, Director of Development Services	
Cc:	Suzanne Porter, AICP, Planning Manager	
Re:	Planning & Zoning Commission Meeting – March 5, 2024	

Agenda Item:

Consider and act upon a request for a Replat for Prosper High School, 301 Eagle Drive, and Reynolds Middle School, 700 North Coleman Street, Addition, Block 1, Lot 1R-1, on 73.8± acres, located on the southeast corner of Coleman Street and Eagle Lane. (DEVAPP-24-0014)

Future Land Use Plan:

The Future Land Use Plan designates this area as Medium Density Residential.

Zoning:

The property is zoned Single Family-15 (SF-15).

Conformance:

The Replat conforms to the development standards of Single Family-15.

Description of Agenda Item:

The purpose of this Replat is to add and abandon easements as needed for the development of new structures, access, and building addition as shown on the Site Plan.

Companion Item:

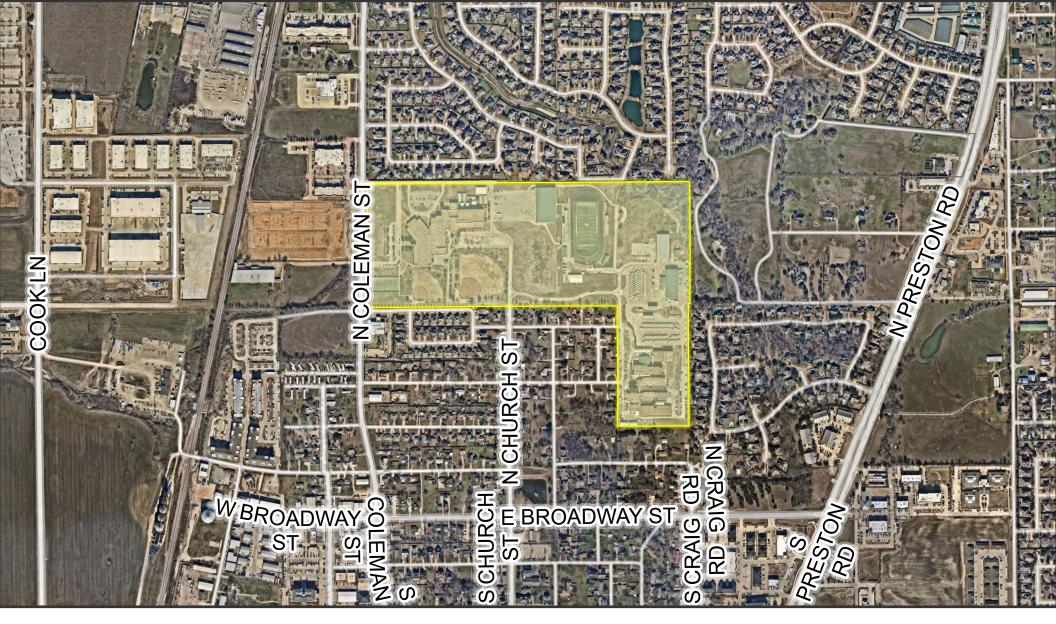
As a companion item, the Site Plan (DEVAPP-24-0012) is on this Planning & Zoning Commission agenda.


Attached Documents:

- 1. Location Map
- 2. Replat

Town Staff Recommendation:

Town Staff recommends approval of the Replat.



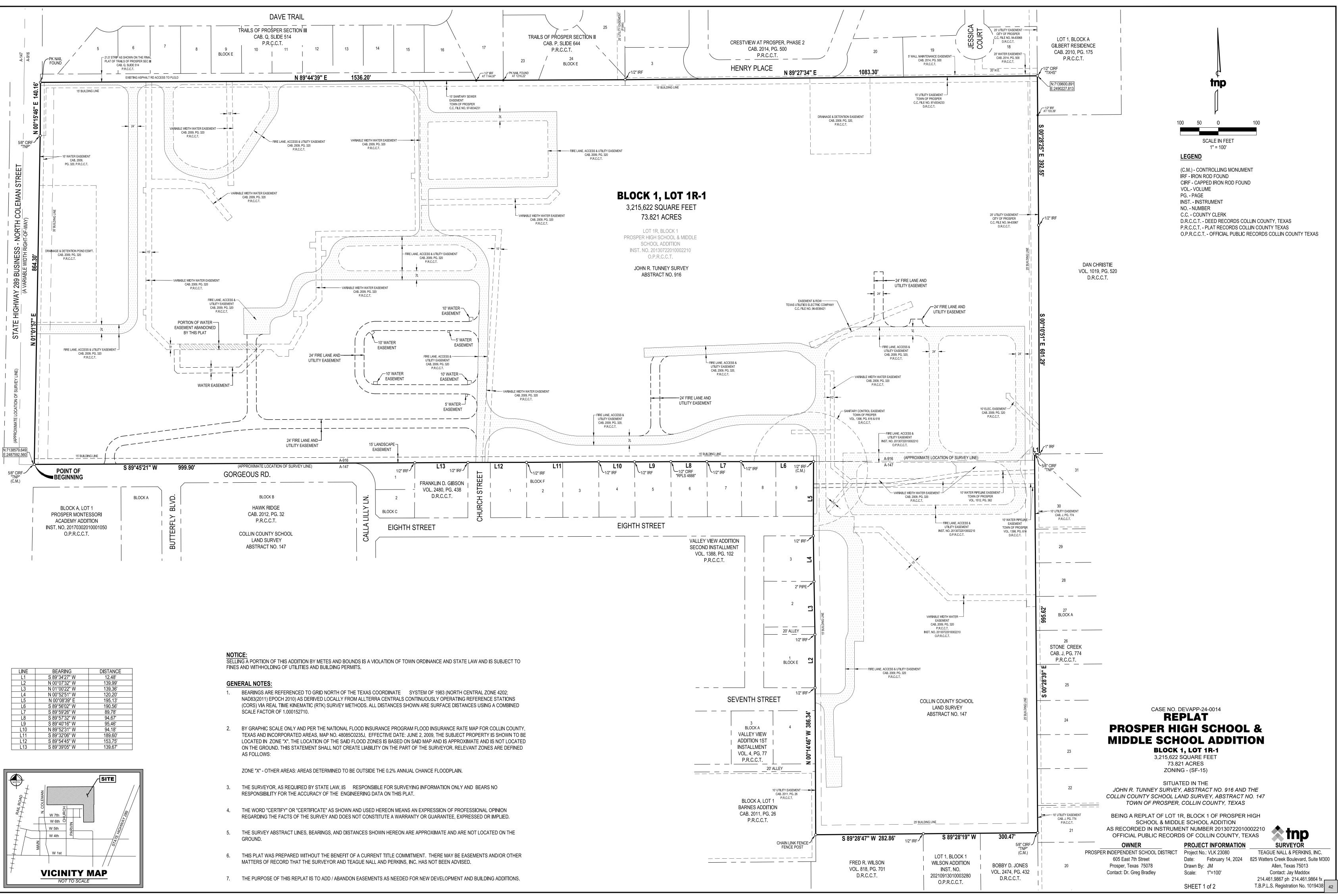




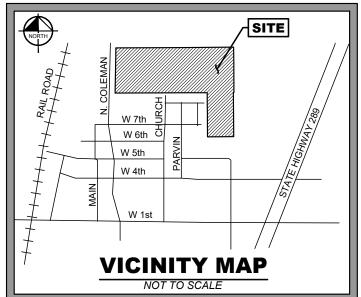
DEVAPP-24-0014 PROSPER HIGH SCHOOL & MIDDLE SCHOOL

Replat

41



LINE	BEARING	DISTANCE
L1	S 89°34'27" W	12.48'
L2	N 00°07'32" W	139.99'
L3	N 01°00'22" W	139.36'
L4	N 00°52'51" W	120.20'
L5	N 00°08'39" E	195.13'
L6	S 89°56'02" W	190.56'
L7	S 89°59'26" W	89.78'
L8	S 89°57'32" W	94.67'
L9	S 89°40'16" W	95.46'
L10	N 89°52'31" W	94.18'
L11	S 89°32'06" W	189.60'
L12	S 89°54'45" W	153.75'
L13	S 89°39'05" W	139.67'



OWNER'S CERTIFICATE

STATE OF TEXAS COUNTY OF COLLIN

WHEREAS, PROSPER INDEPENDENT SCHOOL DISTRICT is the owner of that certain 73.821 acre tract of land, situated in the John R. Tunney Survey, Abstract No. 916 and the Collin County School Land Survey, Abstract No. 147, Town of Prosper, Collin County, Texas, and being all of Lot 1R, Block 1, per the Final Plat of Prosper High School & Middle School Addition, an Addition to the Town of Prosper, Texas, as recorded in Instrument Number 20130722010002210 of the Official Public Records of Collin County, Texas, and being more particularly described as follows:

BEGINNING at a 5/8 inch iron rod with a plastic cap stamped "TNP" found on the East line of State Highway No. 289 Business, also known as North Coleman Street (a variable width right-of-way), said point being the Southwest corner of said Lot 1R, Block 1, said point also being on the North line of Gorgeous Road, per the Final Plat of Hawk Ridge, an Addition to the Town of Prosper, Texas, as recorded in Cabinet 2012, Page 32 of the Plat Records of Collin County, Texas;

THENCE along the East line of said State Highway No. 289 Business and the West line of said Lot 1R, Block 1, the following two (2) courses and distances:

North 01°01'57" East, for a distance of 864.30 feet to a 5/8 inch iron rod with cap stamped "TNP" found for corner;

North 00°15'46" East, for a distance of 140.16 feet, to a PK nail found for corner on the South line of a 21.5' strip of land to Prosper ISD, as shown on the Final Plat of the Trails of Prosper, Section III, as recorded in Cabine Q, Slide 514 of the Plat Records of Collin County, Texas, said point also being the Northwest corner of said Lot 1R, Block 1;

THENCE North 89°44'39" East, departing the East line of said State Highway No. 289 Business, and along the North line of said Lot 1R, Block 1 and the South line of said 21.5' strip, passing a 1/2 inch iron rod found for the Southwest corner of Lot 17, Block E of said Trails of Prosper, Section III at a distance of 1144.97 feet, and continuing along the North line of said Lot 1R, Block 1, passing a PK Nail found for the Southeast corner of said Trails of Prosper, Section III and the Southwest corner of Lot 23, Block E of the Trails of Prosper, Section II, as recorded in Cabinet P, Slide 644 of said Plat Records of Collin County, Texas, at a distance of 1216.22 feet, and continuing alc the North line of said Lot 1R, Block 1 and the South line of said Trails of Prosper, Section II, for a total distance of 1536.20 feet to a 1/2 inch iron rod found for corner at the Southeast corner of said Trails of Prosper, Section II, said point also being the Southwest corner of Lot 3, Block D per the Final Plat of Crestview at Prosper, Phase 2, as recorded in Cabinet 2014, Page 500 of the Plat Records of Collin County, Texas;

THENCE North 89°27'34" East along the North line of said Lot 1R, Block 1 and the South line of said Crestview at Prosper, Phase 2, for a distance of 1083.30 feet to a 1/2 inch iron rod found with cap stamped "TXHS" found for the Northeast corner of said Lot 1R, Block 1, said point also being in the West line of Lot 1, Block A per the Final Plat of Gilbert Residence, as recorded in Cabinet 2010, Page 175 of the Plat Records of Collin County, Texas;

THENCE South 00°28'25" East, along the East line of said Lot 1R, Block 1, passing the Southwest corner of said Lot 1, Block A at a distance of 103.39 feet and continuing along the East line of said Lot 1R, Block 1 and the West line of said Lot 1, Block 1 and the West line of said Lot 1, Block 1, and the West line of said Lot 1, and the West line of sai of that certain tract of land described in a Deed to Dan Christie, as recorded in Volume 1019, Page 520 of the Deed Records of Collin County, Texas, for a total distance of 392.55 feet to a 1/2 inch iron rod found for corner at an an point;

THENCE South 00°10'51" East, along the East line of said Lot 1R, Block 1 and the West line of said Christie tract, for a distance of 601.29 feet to a 1 inch iron rod in concrete found for corner at the Southwest corner of Christie tract, said point also being in the North line of Lot 31, Block A per the Final Plat of Stone Creek, as recorded in Cabinet J, Slide 774, of the Plat Records of Collin County, Texas;

THENCE along the East line of said Lot 1R, Block 1 and the West line of Block A of said Stone Creek, the following two (2) courses and distances:

South 89°34'27" West, for a distance of 12.48 feet, to a 5/8 inch iron rod with cap stamped "TNP" found for corner;

South 00°28'39" East, for a distance of 995.62 feet to a 5/8 inch iron rod with cap stamped "TNP" found at the Southeast corner of said Lot 1R, Block 1, said point also being the Northeast corner of that certain tract of land described in a Deed to Bobby D. Jones, as recorded in Volume 2474, Page 432 of the Deed Records of Collin County, Texas;

THENCE South 89°28'19" West, along the South line of said Lot 1R, Block 1 and the North line of said Jones tract, for a distance of 300.47 feet to a 1/2 inch iron rod found for corner, said point being the Northeast corner of a tract land described in a Deed to Fred R. Wilson, as recorded in Volume 818, Page 701 of the Deed Records of Collin County, Texas, same being the northwest corner of Lot 1, Block 1 per the Minor Plat of Wilson Addition, as recorded Instrument Number 20210913010003280, of the Official Public Records of Collin County, Texas;

THENCE South 89°28'47" West, along the South line of said Lot 1R, Block 1 and the North line of said Wilson tract, for a distance of 282.86 feet to a 3 inch chain link fence post found for corner at the most Southerly Southwest corner of said Lot 1R, Block 1, said point also being in the East line of Lot 1, Block A per the Final Plat of Barnes Addition, as recorded in Cabinet 2011, Page 26 of the Plat Records of Collin County, Texas;

THENCE North 00°14'46" West, along a West line of said Lot 1R, Block 1, for a distance of 386.34 feet, to a 1/2 inch iron rod found for corner in the North line of Seventh Street (a 60 feet right of way);

THENCE North 00°07'32" West, along the West line of said Lot 1R, Block 1, for a distance of 139.99 feet, to a 1/2 inch iron rod found for corner;

THENCE North 01°00'22" West, continuing along the West line of said Lot 1R, Block 1, for a distance of 139.36 feet to a 2 inch iron pipe found for corner at the Southeast corner of Lot 3, Block E per the Plat of Valley View Addition Second Installment, as recorded in Volume 1388, Page 102 of the Plat Records of Collin County, Texas;

THENCE North 00°52'51" West, continuing along the West line of said Lot 1R, Block 1, for a distance of 120.20 feet to a bent 1/2 inch iron rod found for corner in the South line of Eighth Street (a 50 feet right of way), said point being a set of the se the Northeast corner of said Lot 3. Block E:

THENCE North 00°08'39" East, continuing along the West line of said Lot 1R, Block 1, for a distance of 195.13 feet to a 1/2 inch iron rod found for corner at the Northeast corner of Lot 9, Block F of said Valley View Addition, Second Installment same being an inner ell corner of said Lot 1R, Block 1;

THENCE along the South line of said Lot 1R, Block 1 and the North line of Block F of said Valley View Addition, Second Installment, the following seven (7) courses and distances:

South 89°56'02" West, for a distance of 190.55 feet to a 1/2 inch iron rod found for corner;

South 89°59'26" West, for a distance of 89.78 feet to a 1/2 inch iron rod found for corner;

South 89°57'32" West, for a distance of 94.67 feet to a 1/2 inch iron rod found for corner;

South 89°40'16" West, for a distance of 95.46 feet to a 1/2 inch iron rod found for corner;

North 89°52'31" West, for a distance of 94.18 feet to a 1/2 inch iron rod found for corner;

South 89°32'06" West, for a distance of 189.60 feet to a 1/2 inch iron rod found for corner;

South 89°54'45" West, for a distance of 153.75 feet to a 1/2 inch iron rod found for corner in the West line of Church Street (a 60' right-of-way), said point being the Northeast corner of a tract of land described in a D to Franklin D. Gibson, as recorded in Volume 2480, Page 438, of the Deed Records of Collin County;

THENCE South 89°39'05" West, along the South line of said Lot 1R, Block 1 and the North line of said Franklin D. Gibson tract, for a distance of 139.67 feet, to a 1/2 inch iron rod found for corner at the Northeast corner of Lot 1, Block C per the Final Plat of Hawk Ridge, as recorded in Cabinet 2012, page 32, of the Plat Records of Collin County, Texas;

THENCE South 89°45'21" West, along the South line of said Lot 1R, Block 1 and the North line of said Lot 1, Block C, passing the Northwest corner of said Lot 1, Block C and the North line of Gorgeous Road (a variable width R-O-W) at a distance of 164.33 feet, and continuing along the South line of said Lot 1R, Block 1 and the North line of said Gorgeous Road, for a total distance of 999.90 feet to the POINT OF BEGINNING, and containing containing 3,215,622 square feet, or 73.821 acres of land.

SURVEYOR'S CERTIFICATE

KNOW ALL MEN BY THESE PRESENTS:

That I, Brian J. Maddox, II, do hereby certify that I prepared this plat and the field notes made a part thereof from an actual and accurate survey of the land and that the corner monuments shown thereon were properly placed un my personal supervision, in accordance with the Subdivision regulations of the Town of Prosper, Texas.

Dated this ______, 2024.

PRELIMINARY, THIS DOCUMENT SHALL NOT BE RECORDED FOR ANY PURPOSE AND SHALL NOT BE USED OR VIEWED OR RELIED UPON AS A FINAL SURVEY DOCUMENT. BRIAN J. MADDOX, II REGISTERED PROFESSIONAL LAND SURVEYOR No. 6659 825 Watters Creek Boulevard, Suite M300 Allen, Texas 75013 214.461.9867 ph jmaddox@tnpinc.com

PRELIMINARY THIS DOCUMENT SHALL NOT BE RECORDED FOR ANY PURPOSE AND SHALL NOT BE USED OR VIEWED OR RELIED UPON AS A FINAL SURVEY DOCUMENT

STATE OF TEXAS § COUNTY OF COLLIN §

BEFORE ME, the undersigned, a Notary Public in and for The State of Texas, on this day personally appeared Brian J. Maddox II, known to me to be the person and officer whose name is subscribed to the foregoing instrument, and acknowledged to me that he executed the same for the purposes and considerations therein express and in the capacity therein stated.

GIVEN UNDER MY HAND AND SEAL OF OFFICE this the _____ day, of _____, 2024.

Notary Public, State of Texas

	NOW, THEREFORE, KNOW ALL MEN BY THESE PRESENTS:
No.	THAT PROSPER INDEPENDENT SCHOOL DISTRICT, acting herein by and through its duly authorized officers, does hereby certify and adopt this plat of PROSPER HIGH SCHOOL & MIDDLE SCHOOL ADDITION, BLOCK 1, LOT 1R-1, an addition to the Town of Prosper, and does hereby dedicate to the prosper Independent School District does herein certify the following: 1. The Streets and Alleys are dedicated for Street and Alley purposes.
of	2. All public improvements and dedications shall be free and clear of all debt, liens, and/or encumbrances.
	3. The easements and public use areas, as shown and created by this plat, are dedicated for the public use forever for the purposes indicated on this
	4. No buildings, fences, trees, shrubs or other improvements or growths shall be constructed or placed upon, over or across the utility easements placed in landscape easements if approved by the Town of Prosper.
binet	5. The Town of Prosper is not responsible for replacing any improvements in, under, or over any easements caused by maintenance or repair.
of g along said	6. Utility easements may also be used for the mutual use and accommodation of all public utilities desiring to use or using the same unless the easer utilities being subordinate to the public's and Town of Prosper's use thereof.
r the	7. The Town of Prosper and public utilities shall have the right to remove and keep removed all or parts of any buildings, fences, trees, shrubs or endanger or interfere with the construction, maintenance, or efficiency of their respective systems in the easements.
est line n angle	8. The Town of Prosper and public utilities shall at all times have the full right of ingress and egress to or from their respective easements for the purp maintaining, reading meters, and adding to or removing all or parts of their respective systems without the necessity at any time procuring permission
e tract,	9. All modifications to this document shall be by means of plat and approved by the Town of Prosper.
	This plat is approved subject to all platting ordinances, rules, regulations and resolutions of the Town of Prosper, Texas.
and	WITNESS, my hand, this the day of, 2024.
ract of rded in	BY: PROSPER INDEPENDENT SCHOOL DISTRICT
st	
	Authorized Signature
lition,	
	Printed Name and Title Prosper Independent School District
t being	
econd	
	STATE OF TEXAS § COUNTY OF COLLIN §
	BEFORE ME, the undersigned, a Notary Public in and for The State of Texas, on this day personally appeared
a Deed	is subscribed to the foregoing instrument, and acknowledged to me that he executed the same for the purposes and considerations therein express and in
	GIVEN UNDER MY HAND AND SEAL OF OFFICE this the day, of, 2024.
1,	
ining	Notary Public, State of Texas
d under	
	CERTIFICATE OF APPROVAL
	Approved this day, of, 2024 by the Planning & Zoning Commission of the Town of Prosper, Texas.

Development Services Department

Engineering Department

Town Secretary

icated on this plat.

lity easements as shown, except that landscape improvements may be

less the easement limits the use to particular utilities, said use by public

rees, shrubs or other improvements or growths which may in any way

ents for the purpose of constructing, reconstructing, inspecting, patrolling, iring permission from anyone.

, known to me to be the person and officer whose name express and in the capacity therein stated.

CASE NO. DEVAPP-24-0014 REPLAT **PROSPER HIGH SCHOOL & MIDDLE SCHOOL ADDITION** BLOCK 1, LOT 1R-1 3,215,622 SQUARE FEET

73.821 ACRES ZONING - (SF-15)

SITUATED IN THE JOHN R. TUNNEY SURVEY, ABSTRACT NO. 916 AND THE COLLIN COUNTY SCHOOL LAND SURVEY, ABSTRACT NO. 147 TOWN OF PROSPER, COLLIN COUNTY, TEXAS

BEING A REPLAT OF LOT 1R, BLOCK 1 OF PROSPER HIGH SCHOOL & MIDDLE SCHOOL ADDITION AS RECORDED IN INSTRUMENT NUMBER 20130722010002210 OFFICIAL PUBLIC RECORDS OF COLLIN COUNTY, TEXAS

OWNER PROSPER INDEPENDENT SCHOOL DISTRICT Project No.: VLK 23080 605 East 7th Street Prosper, Texas 75078

PROJECT INFORMATION Drawn By: JM Scale: 1"=100'

tnp SURVEYOR TEAGUE NALL & PERKINS, INC. Date: February 14, 2024 825 Watters Creek Boulevard, Suite M300 Allen, Texas 75013 Contact: Jay Maddox 214.461.9867 ph 214.461.9864 fx T.B.P.L.S. Registration No. 1019438 43

SHEET 2 of 2

Contact: Dr. Greg Bradley

PLANNING



То:	Planning & Zoning Commission	Item No. 3j
From:	Dakari Hill, Senior Planner	
Through:	David Hoover, AICP, Director of Development Services	
Cc:	Suzanne Porter, AICP, Planning Manager	
Re:	Planning & Zoning Commission Meeting – March 5, 2024	

Agenda Item:

Consider and act upon a request for an Amending Plat for St. Martin de Porres Addition, Block A, Lot 2, on 22.7± acres, located 800± north of University Drive and the east side of Windsong Parkway. (DEVAPP-24-0020)

Future Land Use Plan:

The Future Land Use Plan designates this area as the US Highway 380 District.

Zoning:

The property is zoned Planned Development-40 (Mixed Use) with Specific Use Permit-15 for a Licensed Child-Care Center and Specific Use Permit-47 for Temporary Buildings.

Conformance:

The Amending Plat conforms to the development standards of Planned Development-40, Specific Use Permit-15, and Specific Use Permit-47.

Description of Agenda Item:

The purpose of this amending plat is to add three new water easements and make changes to the existing fire lane, access, drainage, and utility easement. The corresponding Site Plan (DEVAPP-23-0170) was approved by the Planning & Zoning Commission on November 7, 2023.

Companion Item:


There is no companion item for this case.

Attached Documents:

- 1. Location Map
- 2. Amending Plat
- 3. Approved Site Plan

Town Staff Recommendation: Town Staff recommends approval of the Amending Plat.





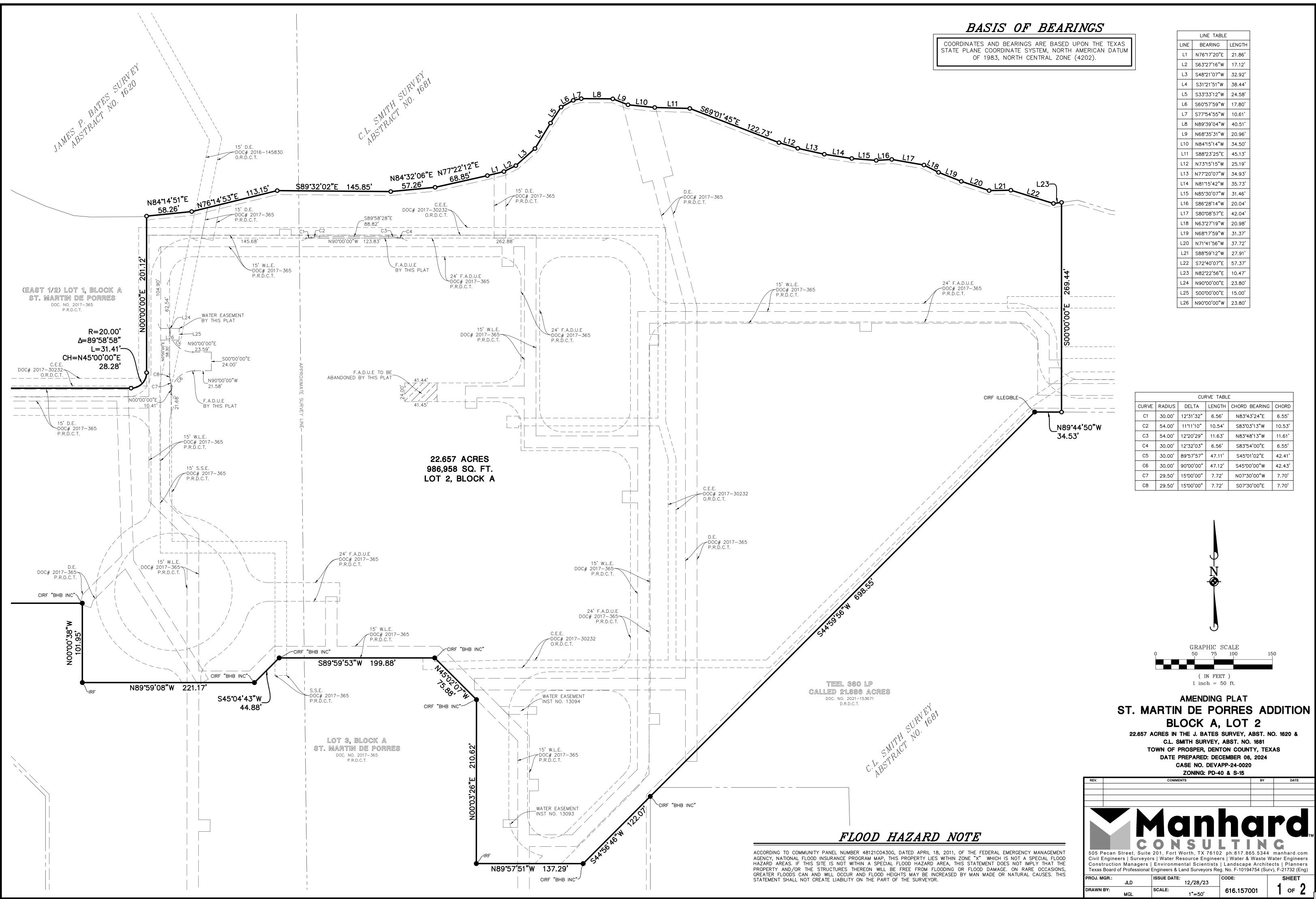


DEVAPP-24-0020

ST.MARTIN DE PORRES ADDITION, BLOCK A LOT 2

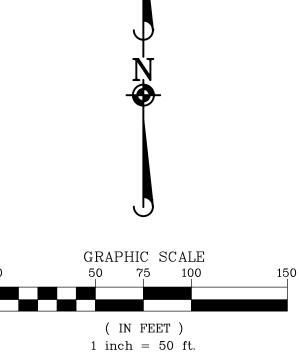
Amending Plat

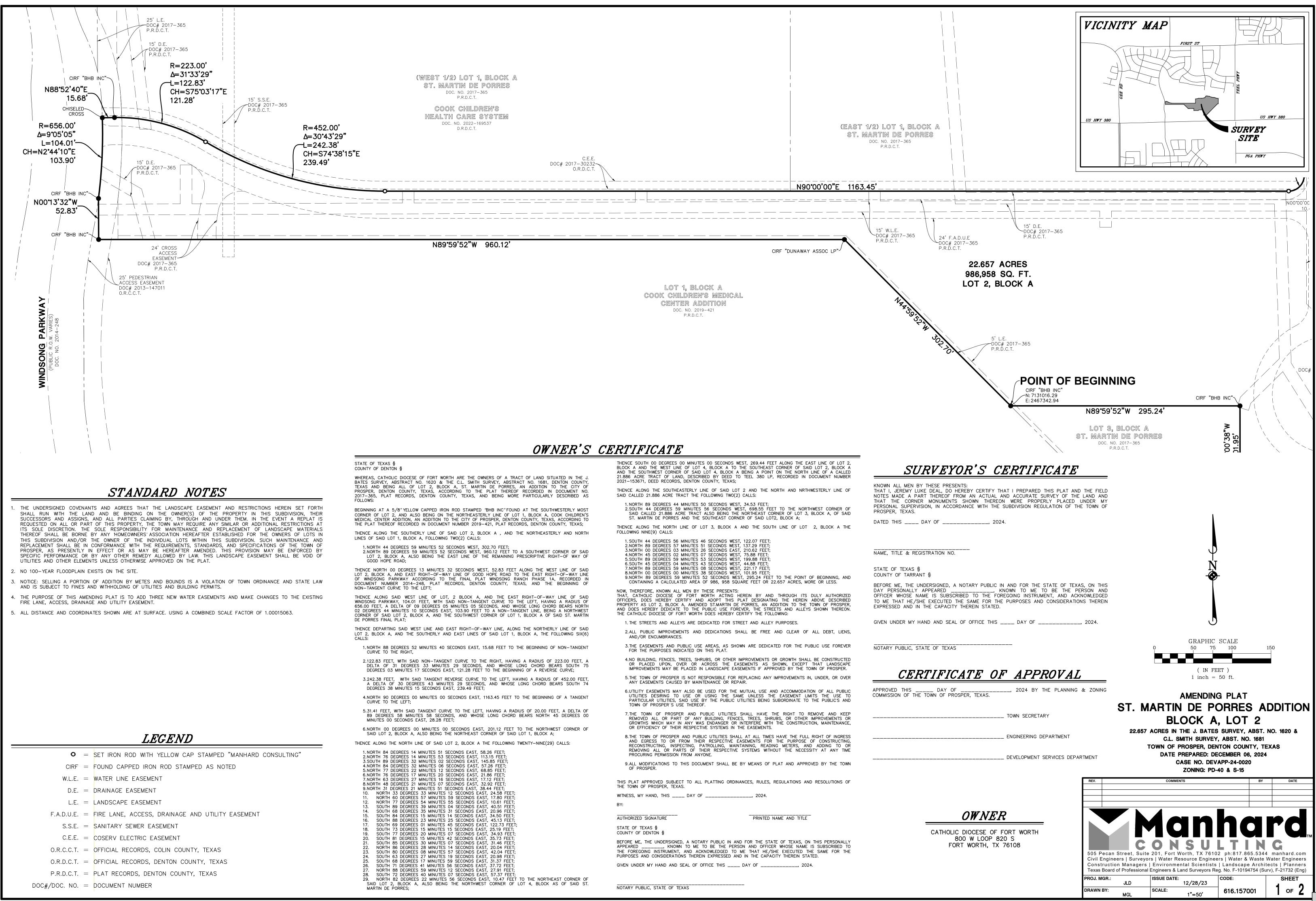
⁴⁶



	LINE TABLE	
LINE	BEARING	LENGTH
L1	N76°17'20"E	21.86'
L2	S63°27'16"W	17.12'
L3	S48°21'07"W	32.92'
L4	S31*21'51"W	38.44'
L5	S33°33'12"W	24.58'
L6	S60°57'59"W	17.80'
L7	S77°54'55"W	10.61'
L8	N89°39'04"W	40.51'
L9	N68 * 35'31"W	20.96'
L10	N84°15'14"W	34.50'
L11	S88°23'25"E	45.13'
L12	N73°15'15"W	25.19'
L13	N77 ° 20'07"W	34.93'
L14	N81 ° 15'42"W	35.73'
L15	N85°30'07"W	31.46'
L16	S86°28'14"W	20.04'
L17	S80°08'57"E	42.04'
L18	N63°27'19"W	20.98'
L19	N68°17'59"W	31.37'
L20	N71°41'56"W	37.72'
L21	S88*59'12"W	27.91'
L22	S72*40'07"E	57.37'
L23	N82*22'56"E	10.47'
L24	N90°00'00"E	23.80'
L25	S00°00'00"E	15.00'
L26	N90°00'00"W	23.80'

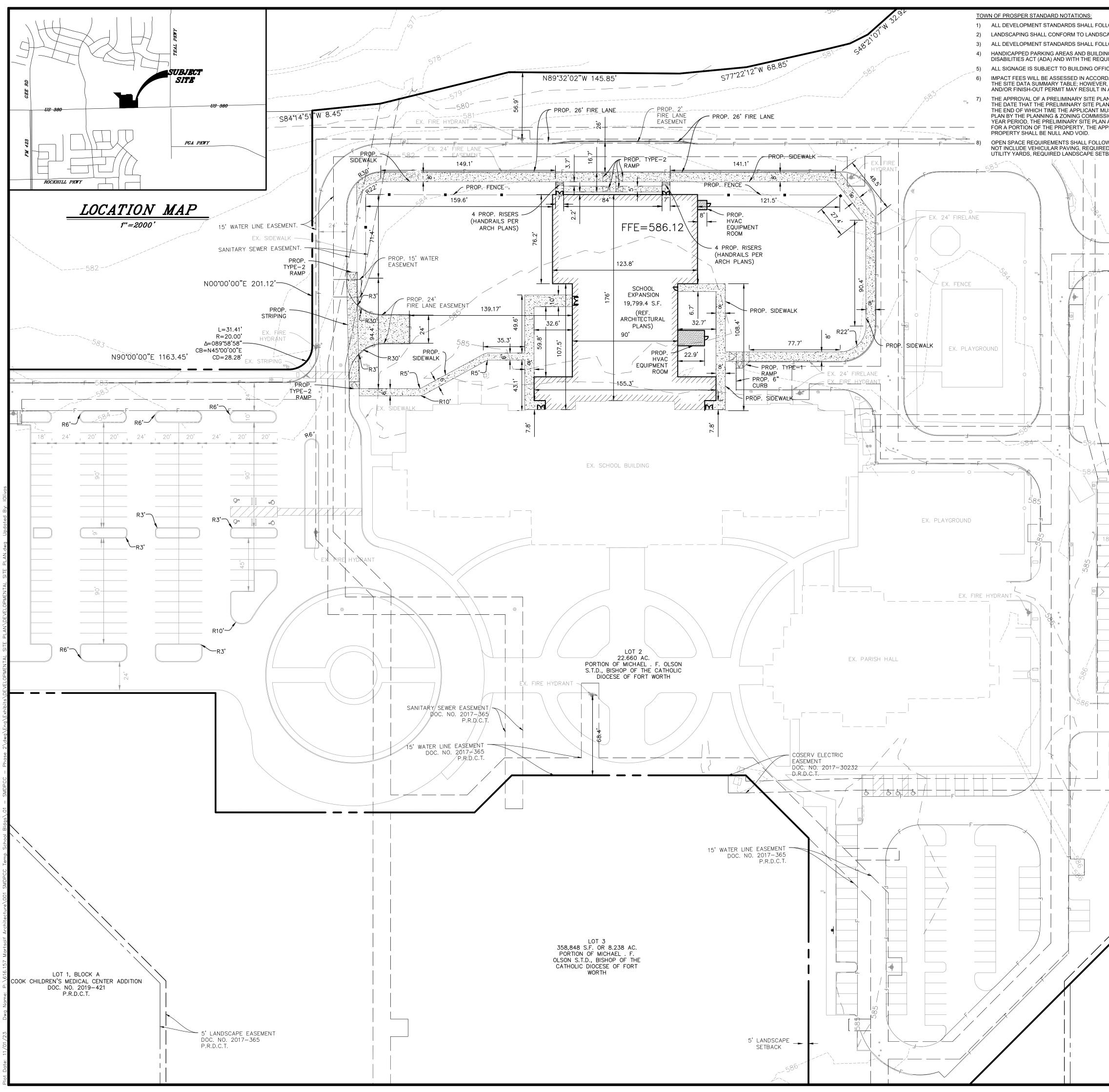
		CUF	RVE TABLI	Ε	
CURVE	RADIUS	DELTA	LENGTH	CHORD BEARING	CHORD
C1	30.00'	12 ° 31'32"	6.56'	N83°43'24"E	6.55'
C2	54.00'	11 ° 11'10"	10.54'	S83°03'13"W	10.53'
C3	54.00'	12 ° 20'29"	11.63'	N83°48'13"W	11.61'
C4	30.00'	12 ° 32'03"	6.56'	S83°54'00"E	6.55'
C5	30.00'	89 ° 57'57"	47.11'	S45°01'02"E	42.41'
C6	30.00'	90°00'00"	47.12'	S45°00'00"W	42.43'
C7	29.50'	15 ° 00'00"	7.72'	N07°30'00"W	7.70 '
C8	29.50'	15 ° 00'00"	7.72'	S07°30'00"E	7.70'





. 300 10	44	DEGREES	00	MIINUIES	40	SECONDS	WESI,	122.07	FEE 1;
2.NORTH	89	DEGREES	57	MINUTES	51	SECONDS	WEST,	137.29	FEET;
S.NORTH	00	DEGREES	03	MINUTES	26	SECONDS	EAST,	210.62	FEET;
.NORTH	45	DEGREES	02	MINUTES	07	SECONDS	WEST,	75.88	FEET;
5.SOUTH	89	DEGREES	59	MINUTES	53	SECONDS	WEST,	199.88	FEET;
SOUTH	45	DEGREES	04	MINUTES	43	SECONDS	WEST,	44.88	FEET;
'.NORTH	89	DEGREES	59	MINUTES	08	SECONDS	WEST,	221.17	FEET;
3.NORTH	00	DEGREES	00	MINUTES	38	SECONDS	WEST,	101.95	FEET;
NORTH	89	DEGREES	59	MINUTES	52	SECONDS	WEST	295.2	4 FFF

_	-	_	_		_		
-	-	-	-	 		 	 •



			2		
FOLLOW TOWN STANDARDS. DSCAPE PLANS APPROVED BY THE TOWN OF PROSPER.			DRAWN BY		
FOLLOW FIRE REQUIREMENTS PER THE TOWN OF PROSPER.					
EQUIREMENTS OF THE CURRENT, ADOPTED BUILDING CODE.	ľ	N			
ORDANCE WITH THE LAND USE CLASSIFICATION(S) IDENTIFIED ON VER, CHANGES TO THE PROPOSED LAND USE AT THE TIME OF CO T IN ADDITIONAL IMPACT FEES AND/OR PARKING REQUIREMENTS.	-		REVISIONS		
PLAN SHALL BE EFFECTIVE FOR A PERIOD OF TWO (2) YEARS FROM PLAN IS APPROVED BY THE PLANNING & ZONING COMMISSION, AT I MUST HAVE SUBMITTED AND RECEIVED THE APPROVAL OF A SITE			REV		
IISSION. IF A SITE PLAN IS NOT APPROVED WITHIN SUCH TWO (2) LAN APPROVAL IS NULL AND VOID. IF SITE PLAN APPROVAL IS ONLY APPROVAL OF THE PRELIMINARY SITE PLAN FOR THE REMAINING					
LLOW THE ZONING ORDINANCE, PER TRACT. OPEN SPACE SHALL IRED PARKING LOT LANDSCAPE ISLANDS, BUILDING FOOTPRINT, SETBACKS, SIDEWALKS, AND DETENTION PONDS					
SETBACKS, SIDEWALKS, AND DETENTION FONDS	0 20 4	0 80			
	SCALE:	1"=40'	DATE		
	LEGE	ND			
	LP -Ò-	LIGHT POLE			u.com lineers inners 2 (Eng)
F		BARRIER FREE RAMP			Eng Pla 173
	F	FIRE LANE		U	4 man Water I itects urv), F-2
	· · · · · · · · · · · · · · · · · · ·	FIRE HYDRANT			& Waste & Waste ape Archi 194754 (Su
	LOT SITE D	ATA TABLE			o L/ /ater dsca F-10
	ZONING:	PD-40 (MIXED-USE)			
	PROPOSED USE:	PD-40 (MIXED-USE)			Endineer Engineer cientists rveyors Reg
	LOT AREA:	22.660 ACRES		S S S S S S S S S S S S S S S S S S S	- o c Z
	BUILDING AREA:	19,799 SF			
	BUILDING HEIGHT:	46.67 FT			r z u t, r u t rs Water F Environm Engineers &
	BUILDING STORIES:	1 STORIES			Construction Managers Civil Engineers Surveyors Construction Managers Texas Board of Professional E
	LOT COVERAGE (%):	7.8 %		0+10 +00	of Profe
	FLOOR AREA RATIO:	0.02			Engine Engine tructio Board
	EX. SCHOOL REQUIRED. PARKING:	24		E CE	Cons Cons Cons Texas
	EX. PARISH REQUIRED PARKING:	199	4		
	PROP. SCHOOL REQUIRED PARKING:	12	X		
	TOTAL PARKING REQUIRED:	235	OCK		
	TOTAL PARKING PROVIDED:	281	B	AS	170)
	H.C. SPACES REQUIRED:	7	ź	TEX	3-01
	H.C. SPACES PROVIDED:	8	NO		P-2
	% OF LANDSCAPE REQUIRED:	N/A		SPE	VAP
	% OF LANDSCAPE PROVIDED:	N/A	ADDITIO	PROSPER,	(DE
	SF OF IMPERVIOUS SURFACE:	562062 SF		•	AN
	OPEN SPACE REQUIRED	1.59 ACRES	ORRES	Y DR	– – –
	OPEN SPACE PROVIDED	13 ACRES		SITY	SITE
	INTERIOR LANDSCAPING	0	D	VER	NT S
	REQUIRED	0	lω	UNIVERS	MEN
	PROVIDED CONTACT_INFORMATION:	U SURVEYOR:		, Š	Р О С
	OWNER: CATHOLIC DIOCESE OF FORT WORTH 800 WEST LOOP 820 SOUTH FORTH WORTH, TEXAS 76108 817.945.9311 MICHAEL OLSON, S.T.D.	MANHARD CONSULTING 505 PECAN STREET, SUITE 201 FORT WORTH, TEXAS 76102 817.865.5344 JEREMY DEAL, R.P.L.S., P.E.	MARTIN	3990	DEVEL
	APPLICANT: MANHARD CONSULTING 505 PECAN STREET, SUITE 201 FORT WORTH, TEXAS 76102 817.995.3867 AUSTIN CARR, P.E.	CONTRACTOR: FPI BUILDERS 216 WENNECA AVE. FORT WORTH, TX 76102 817.336.1161 STERLING BARNETT	ST. M/		
	GENERAL NOTES: 1. ALL CONSTRUCTION SHALL BE IN CON OF THE TOWN OF PROSPER AND THE NORTH CENTRAL TEXAS COUNCIL OF 2. ALL DIMENSIONS ARE TO FACE OF CL FOUNDATION, UNLESS SPECIFICALLY S BUILDING/FOUNDATION SHALL BE FRC PLANS).	STANDARD SPECIFICATIONS OF THE GOVERNMENTS, LATEST EDITION. JRB, EDGE OF PAVEMENT OF SHOWN OTHERWISE. LAYOUT OF M ARCHITECTURAL PLANS (NOT SITE		1	
	3. ALL HANDICAP PARKING SPACES SHA HANDICAPPED SYMBOL PAINTED AT E SIGN ERECTED AT HEAD OF EACH SP "VAN ACCESSIBLE" SHALL BE PLACED BOTTOM OF SIGN SHALL BE AT 60" // CONCRETE WHEEL STOP AT EACH H.C FLARED SIDES SHALL HAVE DETECTAE SCORED PATTERN OR OTHER APPROV WITH THE CONCRETE. CONFIRM TYPE WITH LOCAL AUTHORITIES. PATTERNED INTEGRAL COLOR - "BRICK RED", BY DISTORT OF CONCINENCE OF CONCINENCE.	ACH SPACE AND A STANDARD H.C. ACE. ADDITIONAL SIGN DESIGNATING D AT DESIGNATED VAN SPACE(S). ABOVE FINISHED GRADE. PROVIDE C. SPACE. ALL PRIVATE RAMPS AND BLE WARNINGS, CONSISTING OF AS GD DETECTABLE WARNINGS INTEGRAL OF APPROVED DETECTABLE WARNING			
	 DURING THE FINISHING PROCESS. 4. SLOPES ON HANDICAPPED PARKING S IN ANY DIRECTION. AFTER COMPLETIO BEFORE CONSTRUCTION OF PAVEMEN' GRADES/SLOPES ON HANDICAPPED DIRECTION EXCEEDS 2.0%, THEN THE AND/OR FOAMWORK SHALL BE CORRI CONSTRUCTED. 5. EXISTING UTILITIES ARE SHOWN FROM 	BPACE SHALL NOT EXCEED 2.0% (1:50) N OF SUBGRADE AND FORMWORK, BUT T, CONTRACTOR SHALL CONFIRM ARKING SPACES. IF SLOPE IN ANY ELEVATIONS SLOPES ON SUBGRADE ECTED BEFORE FINAL PAVEMENT IS BEST AVAILABLE INFORMATIONS.	DRAWN BY:		3
	 PRIOR TO COMMENCING CONSTRUCTIO LOCATIONS AND DEPTHS OF ALL EXIS DISCREPANCIES OR CONFLICTS WITH N 6. NO 100-YEAR FLOODPLAIN EXIST ON 7. ACCORDING TO PROSPER'S ZONING O DEVELOPMENT IS ADJACENT TO THE FOR USES OTHER THAN RESIDENTIAL RESIDENTIAL ON THE FUTURE USE PL AREA IS REQUIRED. 	VEW CONSTRUCTION EXISTS. THE SITE. RDINANCE, WHERE A NON-RESIDENTIAL PROPERTY LINE OF PARCELS ZONED OR PARCELS NOT SHOWN AS	610	EX 5.157.00 ⁴	1

ENDIN'

PLANNING



То:	Planning & Zoning Commission	Item No. 4
From:	Dakari Hill, Senior Planner	
Through:	David Hoover, AICP, Director of Development Services	
Cc:	Suzanne Porter, AICP, Planning Manager	
Re:	Planning & Zoning Commission Meeting – March 5, 2024	

Agenda Item:

Conduct a Public Hearing and consider and act upon a request to rezone 0.3± acres on Prosper Central Addition, Block 1, Lot 1 from Single Family-15 to Planned Development–Downtown Office to allow multifamily, office, and retail uses. (ZONE-23-0029)

Future Land Use Plan:

The Future Land Use Plan recommends the Old Town District. The proposed zoning request conforms to the Future Land Use Plan.

Zoning:

The property is zoned Single Family-15 (SF-15).

Thoroughfare Plan:

This property has direct access to Sixth Street.

Parks Master Plan:

The Parks Master Plan does not indicate a park is needed on the subject property.

Legal Obligations and Review:

Notification was provided as required by the Zoning Ordinance and state law. Staff has not received any response to the proposed zoning request to date.

Attached Documents:

- 1. Aerial & Zoning Maps
- 2. Exhibit A Survey
- 3. Exhibit B Letter of Intent
- 4. Exhibit C Development Standards
- 5. Exhibit D Conceptual Plan
- 6. Exhibit E Development Schedule
- 7. Exhibit F Elevations
- 8. Exhibit G Landscape Plan

Description of Agenda Item:

The purpose of this request is to rezone the property from Single Family-15 to a Planned Development with a base zoning of Downtown Office. The intent of the request is to construct a new, two-story, mixed-use building that allows for multifamily, office, and retail uses. The first floor will consist of office and retail uses while the second floor will consist of four multifamily units.

Compatibility:

This zoning change would not be seen as out of character with the existing neighborhood due to compatibility with the surrounding areas. There is surrounding development to the north that shares the same base zoning as the proposed development. Additionally, areas to the south and the west have zoning districts that will produce similar uses to the proposed uses in this Planned Development.

The zoning and land use of the surrounding properties ar	e as follows:
--	---------------

	Zoning	Current Land Use	Future Land Use Plan
Subject Property	Single Family-15	Vacant	Old Town District
North	Planned Development- 112 (Downtown Office)	Office	Old Town District
East	Single Family-15	Residential	Old Town District
South	Commercial	Residential	Old Town District
West	Downtown Retail	Vacant	Old Town District

Uses:

The list of permitted uses within this Planned Development is shown below.

- Administrative/Medical and Professional Office
- Bank/Savings and Loan/Credit Union (No Drive-Thru)
- Beauty Salon/Barber Shop
- Business Service
- Insurance Office
- Minor Dry Cleaning (Drop Off Only)
- Minor Print Shop (Drop Off Only)
- Multifamily (2nd Floor Only)
- Retail Stores and Shops

These uses would be allowed by right if this Planned Development were approved. The following uses are not permitted in the Downtown Office District.

- Multifamily
- Retail Stores and Shops

However, staff determined that these additional uses would be appropriate within this specific Planned Development.

Parking:

The parking requirements in this Planned Development would defer to the Town's Zoning Ordinance. The requirements for each use are shown below.

- Multifamily 2 Spaces per Unit
 - 4 Units (8 Spaces Required)
- Office 1 Space per 350 Square Feet
 - 2,450 Square Feet (7 Spaces Required)
- Retail 1 Space per 250 Square Feet
 - 2,450 Square Feet (10 Spaces Required)

A total of 20 spaces are being provided for this development. Of the twenty spaces, eight are allocated to multifamily use and are in enclosed garages. The remaining twelve spaces will be accessible to the public and are sufficient whether the first floor develops as office, retail, or a combination of these uses.

Landscaping:

The landscaping standards within this Planned Development in comparison to the Town's Zoning Ordinance are shown below.

	Proposed Landscaping (Development Standards)	Required Landscaping (Zoning Ordinance)
Northorn Boundary	Buffer:	Buffer:
Northern Boundary (Adjacent to Commercial)	5' Landscape Area	5' Landscape Area
(Aujacent to commercial)	5 Lanuscape Area	5 Lanuscape Area
	Plantings:	Plantings:
	Ground cover	One ornamental tree and
		shrub every 15 linear feet.
Eastern Boundary	Buffer:	Buffer:
(Adjacent to Residential)	5' Landscape Area	5' Landscape Area
	Plantings:	Plantings:
	One large tree, three-inch	One ornamental tree and
	caliper minimum, on both landscape islands.	shrub every 15 linear feet.
	One ornamental tree every 15	
	linear feet between the	
	landscape islands.	
Southern Boundary	Buffer:	Buffer:
(Sixth Street)	5' Landscape Area	5' Landscape Area
	Diantinge	Diantingo
	Plantings: Ground cover	Plantings: One ornamental tree and
	Ground cover	shrub every 15 linear feet.
Western Boundary	Buffer:	Buffer:
(Coleman Street)	5' Landscape Area	5' Landscape Area
		e Landocape / Tod
	Plantings:	Plantings:
	One large tree, three-inch	One ornamental tree and
	caliper minimum, every 30	shrub every 15 linear feet.
	linear feet.	
	One ornamental tree on each	
	end of the property line.	
	Three shrubs, five-gallon	
	minimum, on each landscape	
	planting area on the western	
	property line.	

The planting areas on the northern and southern property lines are impacted by the condensed site. Staff recommended ground cover for these buffers and appropriate landscaping adjacent to the neighboring residential property and Coleman Street. Staff has determined that adequate landscaping has been provided on the eastern and western boundaries to mitigate the landscaping provided on the northern and southern boundaries.

Architectural Standards:

The architectural standards within this Planned Development require the building to be consistent with the Downtown Office architectural standards. Additionally, all construction shall have an approved façade plan before issuance of a building permit.


Town Staff Recommendation:

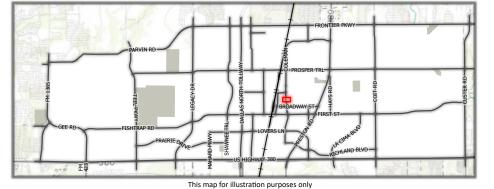
Town Staff recommends approval of the request to rezone 0.3± acres on Prosper Central Addition, Block 1, Lot 1 from Single Family-15 to Planned Development – Downtown Office.

Town Council Public Hearing:

Upon a recommendation by the Planning & Zoning Commission, a Public Hearing for this item will be scheduled for the Town Council at their Regular meeting on March 26, 2024.

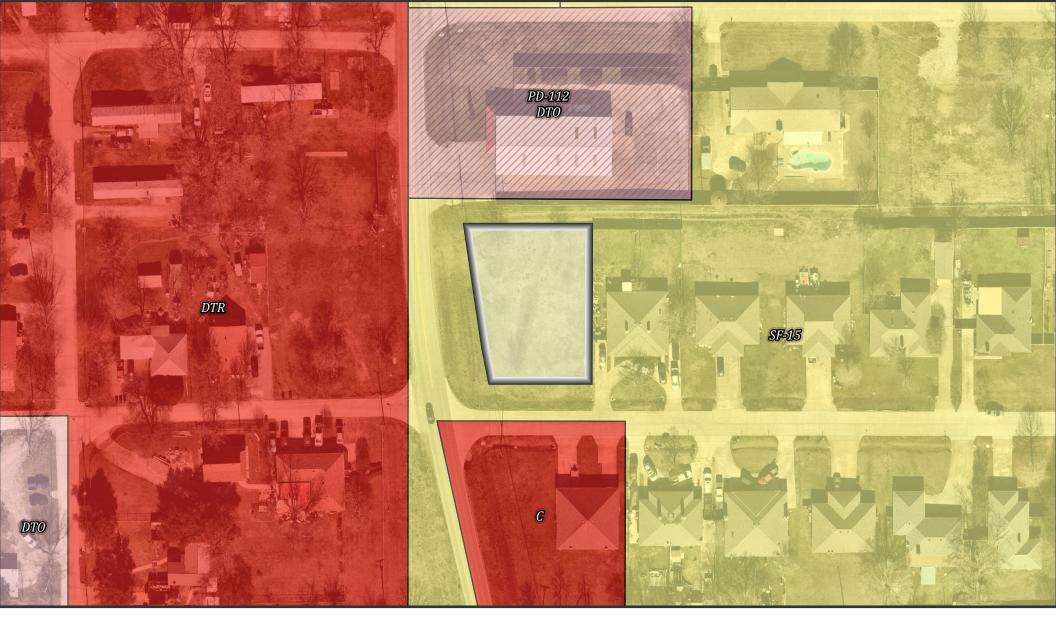





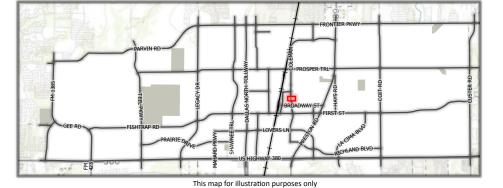


ZONE-23-0029

Site Plan








ZONE-23-0029

Site Plan



PROPERTY SUBJECT TO EASEMENTS & RESTRICTIONS Volume 1761, Page 909; Volume 1924, Page 134; Volume 1952, Page 822; Volume 2179, Page 128

EASEMENTS RECORDED IN THE FOLLOWING VOLUME & PAGES TO THE BEST OF MY KNOWLEDGE AND BELIEF DO NOT AFFECT THE ABOVE DESCRIBED PROPERTY. Volume 468, Page 90; Volume 612, Page 531

ACCEPTED BY:



Lawyers Title

Letter of Intent for 0 E 6th, Prosper TX, 75078

Developer: Imagine Mind Builders. 130 N. Preston Rd, suite 100-414, Prosper Tx 75078.

To: City of Prosper

Imagine mind builders is looking to develop a piece of vacant lot at the corner of Coleman and 6th street, Prosper TX. PROSPER CENTRAL ADDITION (CPR) BLK 1 LOT 1. The proposed use will conform with the city's future plan and design for Coleman Rd. The project will be a 2 story building with style similar to existing buildings around Coleman and city center.

The first floor facing (West) on Coleman st will be designated for office lease use with access from 6th Street and Alley will be paved exit. The 2nd floor will be residential studios. There will be 8 residential garages at the rear(East) to service the studio units with access from 6th street

Adequate consideration will be given to ensure privacy for property on east side and a privacy fence will be erected on the east side along the property line.

The plan will include Paving Alley next to the property(with city approval)

Highlights; Lot is approximately .380 Acres 2450 sf of office space 3300 sf of residential studios 8 Residential parking 13 parking spaces for office leasing 1 Disability parking. Total of 21 parking spaces for the project.

Design will confirm with city architectural design for the area. Thank you in advance for your consideration. Mo Adepoju Imagine Mind builders 469 715 2581

Exhibit "C"

Development Standards

This tract shall develop under the regulation of the Downtown Office (DTO) District as outlined in the Town's Zoning Ordinance as it exists or may be amended with the following conditions:

1.0 Permitted Uses

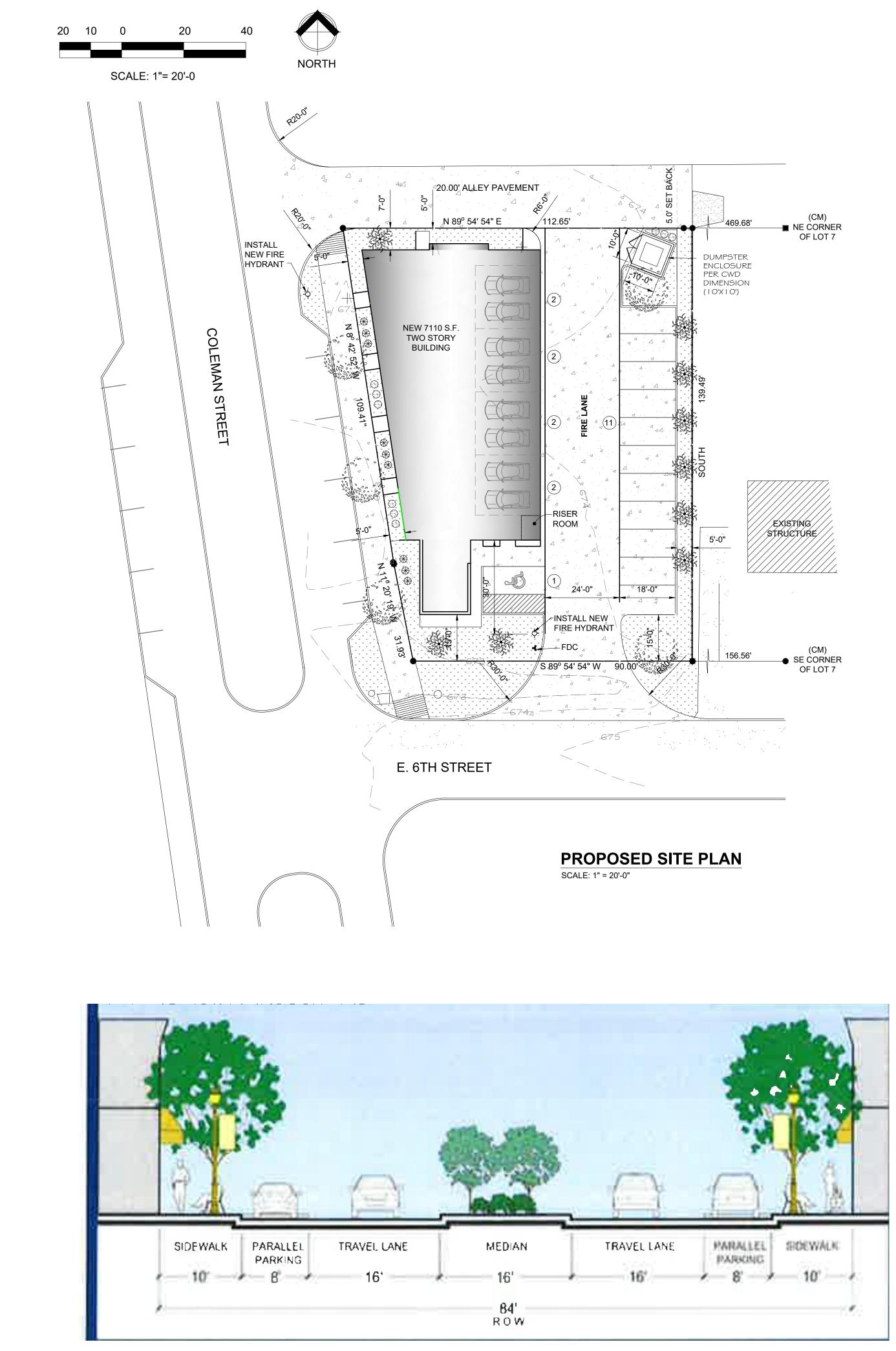
- 1.1 The permitted land uses within this Planned Development District are as follows:
 - Administrative/Medical and Professional Office
 - Bank/Savings and Loan/Credit Union (No Drive-Thru)
 - Beauty Salon/Barber Shop
 - Business Service
 - Insurance Office
 - Minor Dry Cleaning (Drop Off Only)
 - Minor Print Shop (Drop Off Only)
 - Multi-Family (2nd Floor Only)
 - Retail Stores and Shops

2.0 Landscaping

- 2.1 The landscaping requirements within this Planned Development District are as follows:
 - 5' landscaping buffer around the northern, eastern, southern, and western property lines.
 - One large tree, three-inch caliper minimum, on landscaped islands on eastern property line.
 - One ornamental tree every 15 linear feet on eastern property line between landscape islands.
 - One ornamental tree on each end of western property line.
 - Three shrubs, five-gallon minimum, on each landscape planting area on the western property line.

3.0 Architectural Standards

- 3.1 The architectural standards within this Planned Development District are as follows:
 - All construction shall have an approved façade plan before issuance of a building permit.



NORTH COLEMAN BUILD OUT SECTION NOT TO SCALE

ZONING EXISTING ZONING PROPOSED ZONING

SINGLE FAMILY-15 (SF-15) PLANED DEVELOPMENT (DOWN TOWN OFFICE) BUILDING

TOTAL NEW BUILDING AREA 7110 SQ.FT.

PROPOSED USE 1ST FLOOR: 2450 SQ.FT. RETAIL/OFFICE

2ND FLOOR: 4660 SQ.FT. RESIDENTIAL 4- 2 BED ROOM UNITS BUILDING CONSTRUCTION WOOD FRAME W/ BRICK VENEER 30'-0" (TWO STORY)

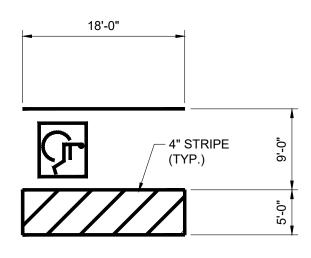
PARKING

BUILDING HEIGHT

RETAIL/OFFICE PARKING: 2450/250 = 10 SPACES RETAIL PARKING PROVIDED 12

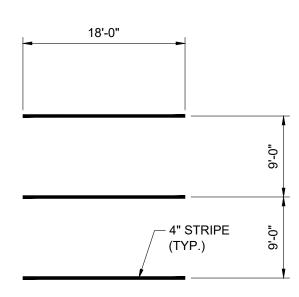
RESIDENTIAL PARKING: 2 x 4 UNITS = 8 SPACES RESIDENTIAL PARKING PROVIDED 8

ACCESSIBLE PARKING 1 SPACES (INCLUDED)



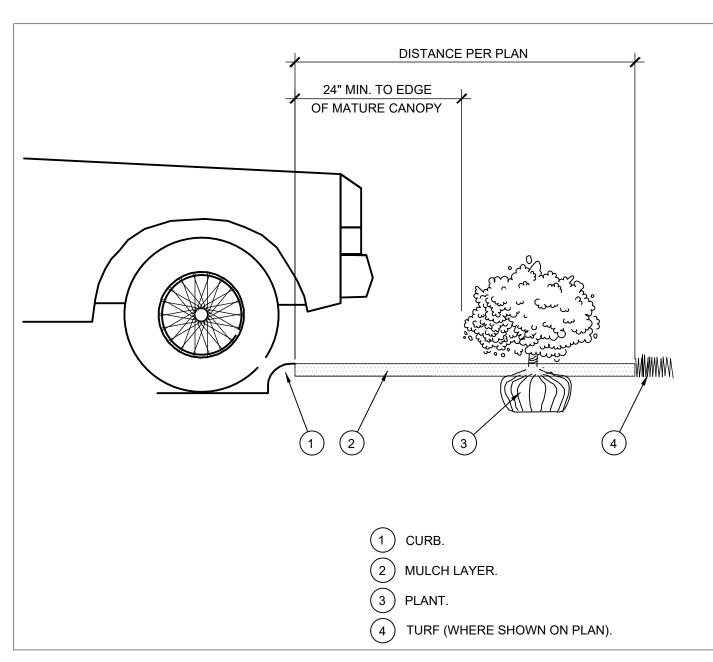
ACCESSIBLE PARKING STRIPE DETAIL

SCALE: 3/32"= 1'-0"



PARKING STRIPE DETAIL

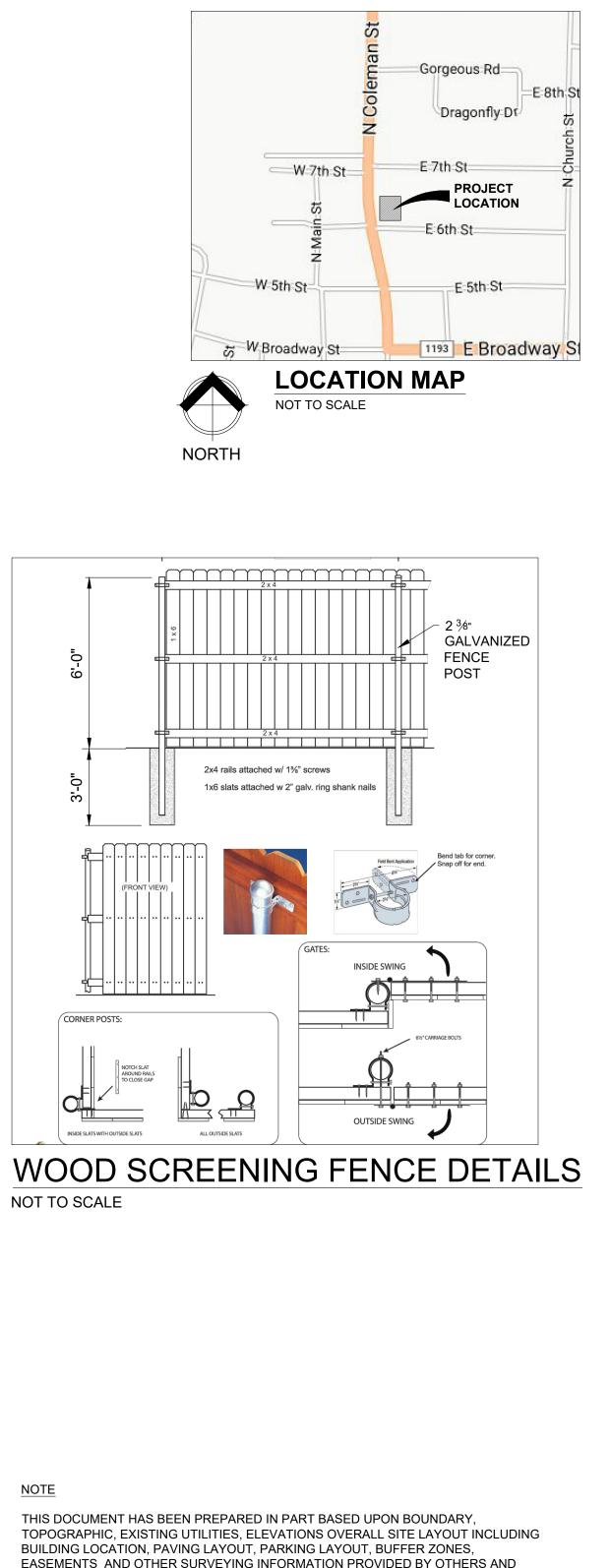
SCALE: 3/32"= 1'-0"



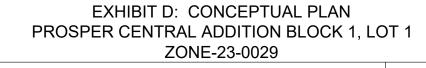


NOT TO SCALE

L	EGEND
FH	NEW FIRE HYDRANT
GM	GAS METER
GUY	GUY WIRE
HP	HIGH MASS LIGHT POLE
LP	LIGHT POLE
PP	POWER POLE
SSMH	SANITARY SEWER MANHOLE
TPED	TELEPHONE PEDESTAL
TS	TRAFFIC SIGN
SS	SANITARY SEWER
CO	
WM	WATER METER
* * * * * * * * * * * * *	GRASS
	CONCRETE
	TRAFFIC DIRECTION
\rightarrow	PAVEMENT SLOPE
— E — E — E —	- OVERHEAD POWER LINE
	PROPERTY LINE
x x x	- CHAIN LINK FENCE
-00	— METAL PRIVACY FENCE
-00	WOODEN FENCE
— GAS — GAS —	— GAS LINE
E	EXISTING TREE
	IEW SHADE TREE
NARK N	IEW ORNAMENTAL TREE
. N	IEW SHRUB



TOPOGRAPHIC, EXISTING UTILITIES, ELEVATIONS OVERALL SITE LAYOUT INCLUDING BUILDING LOCATION, PAVING LAYOUT, PARKING LAYOUT, BUFFER ZONES, EASEMENTS AND OTHER SURVEYING INFORMATION PROVIDED BY OTHERS AND THE SURVEYS AND SITE LAYOUT WERE PERFORMED BY OTHERS. THE DESIGN PROFESSIONAL CAN NOT ASSURE THE ACCURACY OF THIS INFORMATION PROVIDED BY OTHERS AND THUS IS NOT RESPONSIBLE FOR THE ACCURACY OR ANY ERRORS AND OR OMISSIONS THAT MAY HAVE BEEN INCORPORATED INTO IT. THOSE RELYING ON THIS INFORMATION FOR BIDDING AND CONSTRUCTION PURPOSES, YOU ARE ADVISED TO OBTAIN INDEPENDENT FIELD VERIFICATION OF THE INFORMATION ACCURACY BEFORE APPLYING IT FOR ANY PURPOSE.



REVISION

PROPOSED SITE PLAN

BY

C-2

TAL SHEETS

9 60

EAST 6TH STREET MIXED USE FACILITY PROSPER, TEXAS 75078

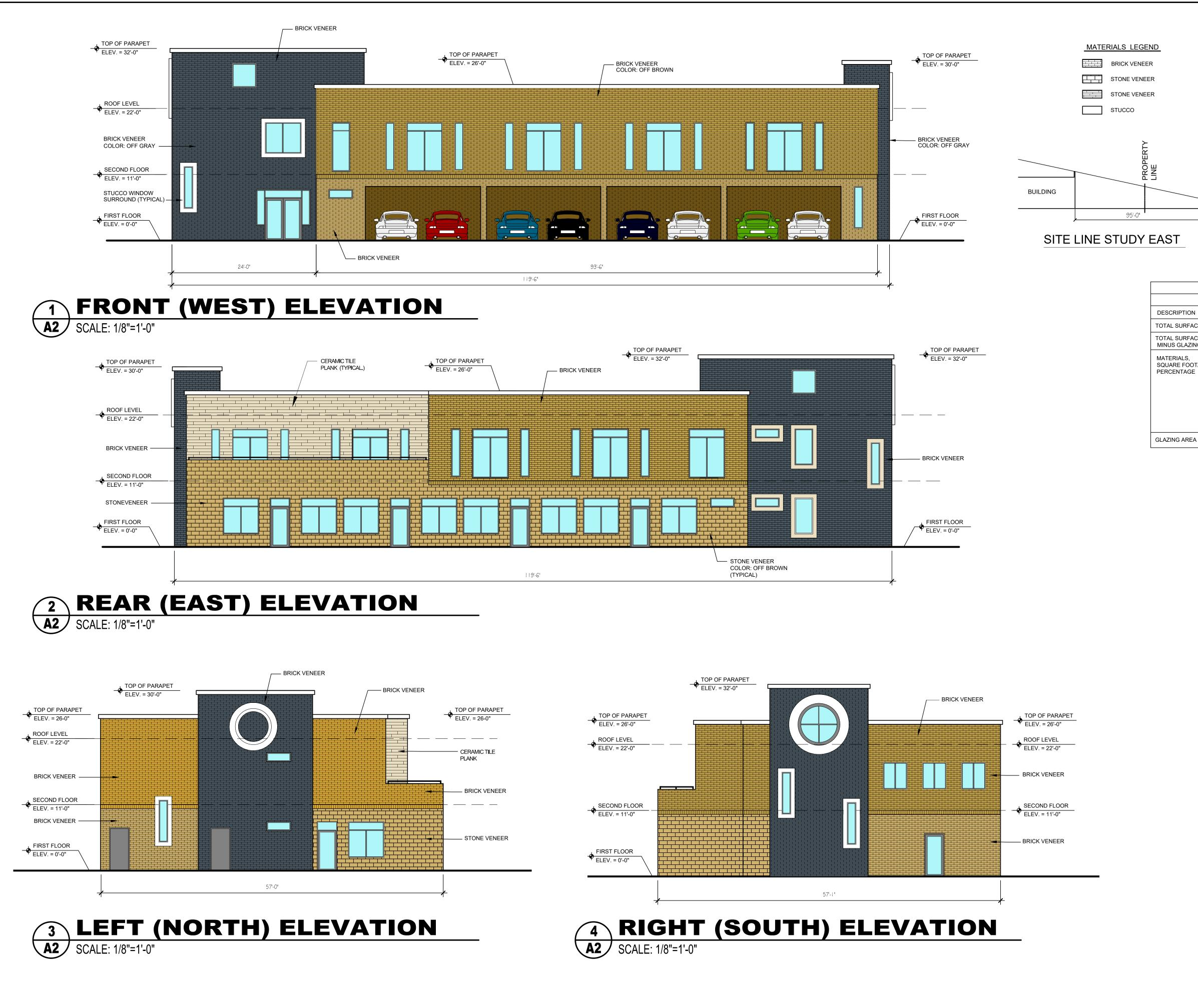




Exhibit E - 0 E 6th Street Development Schedule

Below is an anticipated project schedule for the proposed 0 E. 6th Street Development Schedule in accordance with the submittal checklist. This schedule is conceptual and subject to change based on permitting/entitlements. Once obtained, then the permitting approvals will start with the Town.

Zoning Submittal to Town — November 2023 Zoning Approval from Town — To be determined Final Site Plan Submittal to Town - To be determined Final Site Plan Approval from Town — To be determined Submit Building Permit - To be determined. Final Engineering Approval from Town - To be determined Building Permit Issuance — To be determined Start Construction — To be determined Construction Complete — To be determined

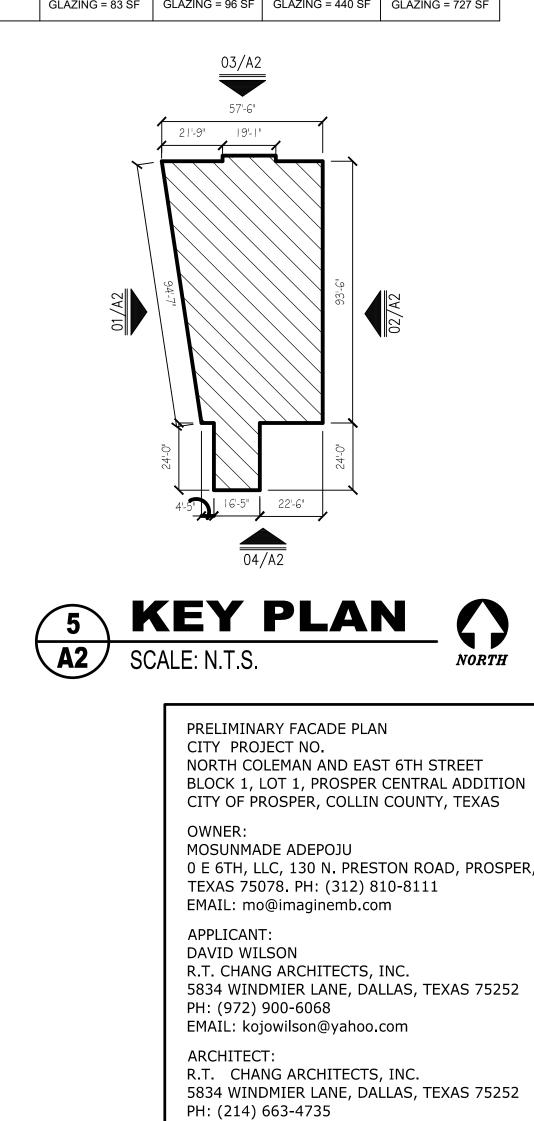


- NOTES:
- 1. THIS FAÇADE PLAN IS FOR CONCEPTUAL PURPOSES ONLY. ALL BUILDING PLANS REQUIRE REVIEW AND APPROVAL FROM THE BUILDING INSPECTIONS DIVISION.
- 2. ALL MECHANICAL EQUIPMENT SHALL BE SCREENED FROM PUBLIC VIEW. ROOFTOP MOUNTED EQUIPMENT SHALL BE SCREENED BY A PARAPET WALL OR SCREENING WALL. SCREENING WALLS SHALL BE THE SPECIFICATIONS OF THE ZONING ORDINANCE.
- 3. WHEN PERMITTED, EXPOSED UTILITY BOXES AND CONDUITS SHALL BE PAINTED TO MATCH THE BUILDING.
- 4. ALL SIGNAGE AREAS AND LOCATIONS ARE SUBJECT TO APPROVAL BY THE BUILDING INSPECTIONS DIVISION.
- 5. WINDOWS SHALL HAVE A MAXIMUM EXTERIOR VISIBLE REFLECTIVITY OF TEN (10) PERCENT.
- 6. ANY DEVIATION FROM THE APPROVED FAÇADE PLAN WILL REQUIRE PRE-APPROVAL BY THE TOWN OF PROSPER.


BUILDING 1 - MATERIALS CALCULATION

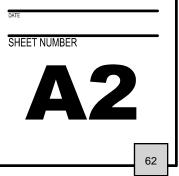
TEYE LEVEL

ELEVATION					
DESCRIPTION	NORTH	SOUTH	EAST	WEST	
TOTAL SURFACE AREA	1458 SF	1213 SF	3324 SF	3324 SF	
TOTAL SURFACE AREA MINUS GLAZING	1375 SF	1117 SF	2884 SF	2597 SF	
MATERIALS, SQUARE FOOTAGE & PERCENTAGE	BRICK = (1099 SF = 80%) STONE = (161 SF = 11.7%) CERAMIC TILE PLANK = (38 SF = 2.8%) STUCCO = (35 SF = 2.5%) METALS = (42 SF = 3%)	BRICK = (1005 SF = 90%) STONE = (46 SF = 4%) CERAMIC STUCCO = (66 SF = 6%)	BRICK = (2854 SF = 99%) STONE = (0 SF = %) CERAMIC STUCCO = (30 SF = 1%)	BRICK = (1436 SF = 55%) STONE = (770 SF = 30%) CERAMIC TILE PLANK = (333 SF = 13%) STUCCO = (58 SF = 2%)	
	GLAZING = 83 SE	GLAZING = 96 SE	GLAZING = 440 SE	GLAZING = 727 SE	

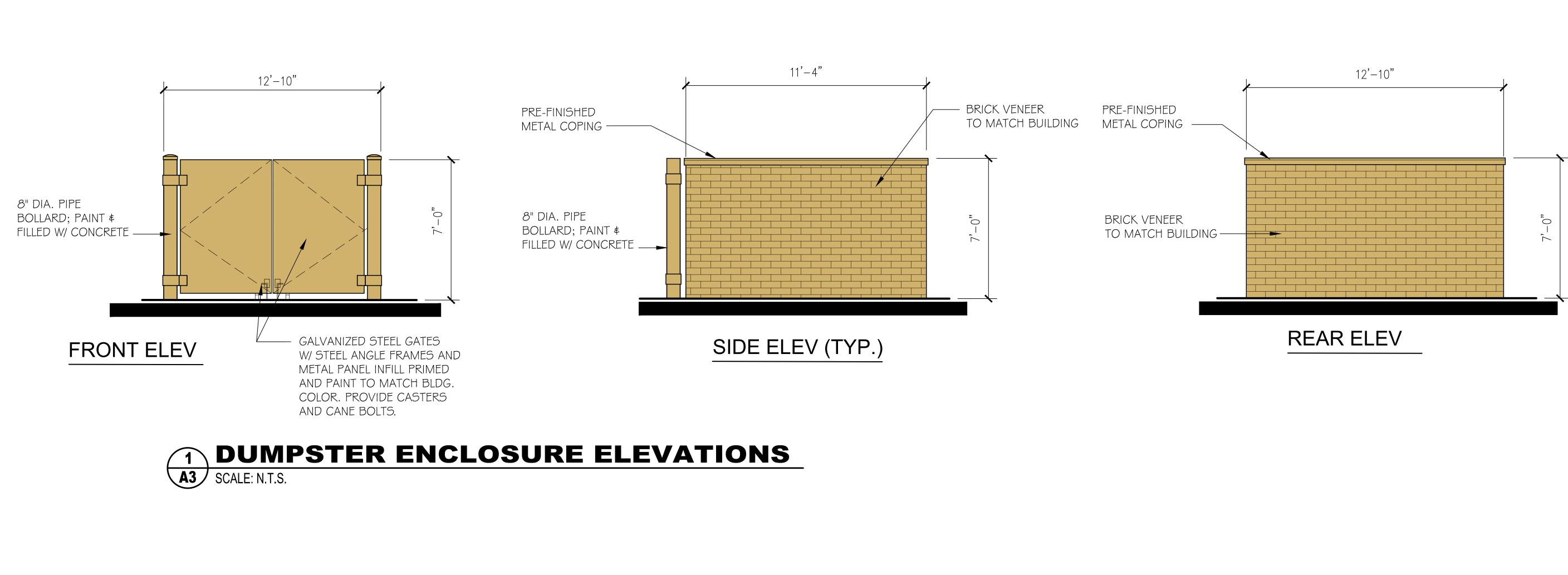


EMAIL: rtcarch@gmail.com






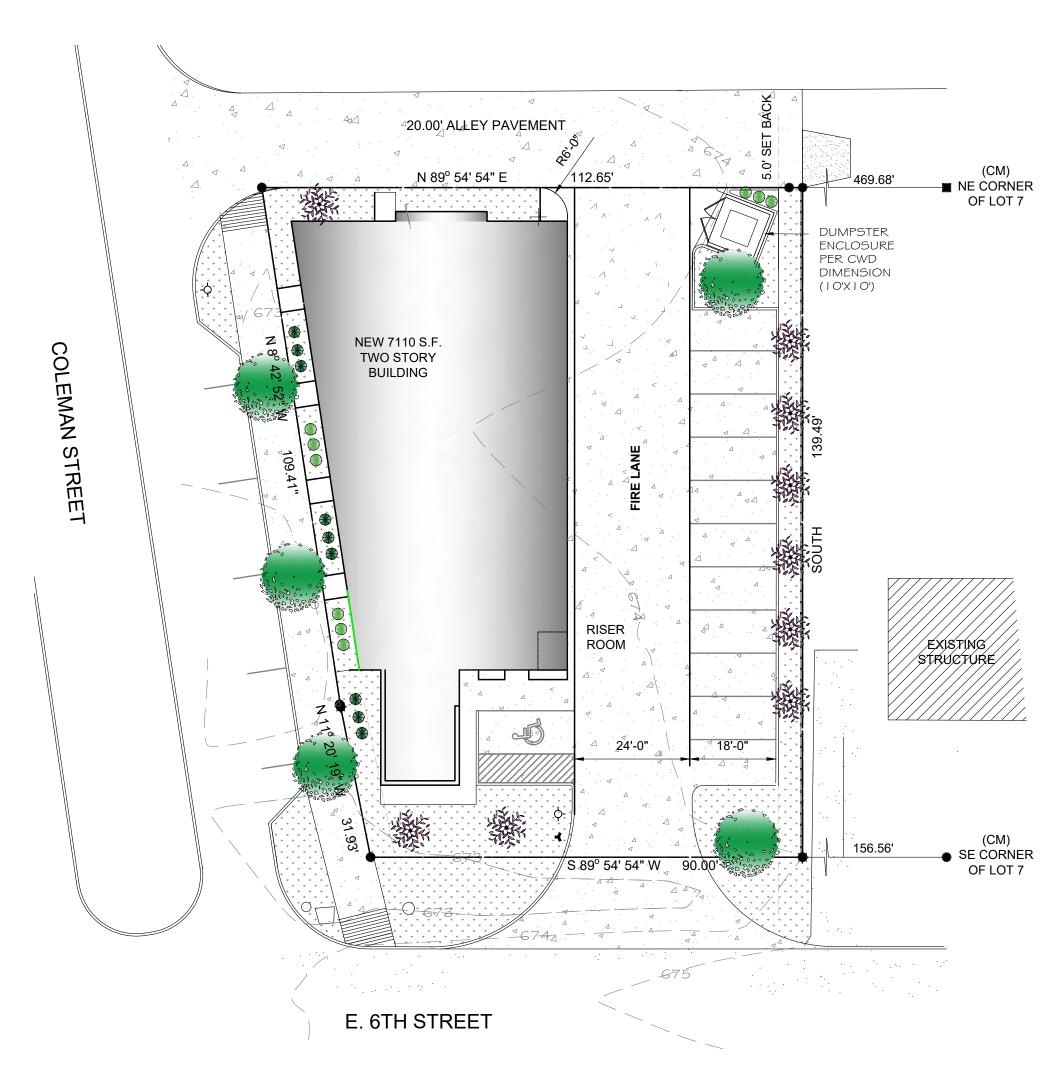
10-23



PRELIMINARY FACADE PLAN CITY PROJECT NO. NORTH COLEMAN AND EAST 6TH STREET BLOCK 1, LOT 1, PROSPER CENTRAL ADDITION CITY OF PROSPER, COLLIN COUNTY, TEXAS	
OWNER: MOSUNMADE ADEPOJU 0 E 6TH, LLC, 130 N. PRESTON ROAD, PROSPER, TEXAS 75078. PH: (312) 810-8111 EMAIL: mo@imaginemb.com	
APPLICANT: DAVID WILSON R.T. CHANG ARCHITECTS, INC. 5834 WINDMIER LANE, DALLAS, TEXAS 75252 PH: (972) 900-6068 EMAIL: kojowilson@yahoo.com	। नव रव 2
ARCHITECT: R.T. CHANG ARCHITECTS, INC. 5834 WINDMIER LANE, DALLAS, TEXAS 75252 PH: (214) 663-4735 EMAIL: rtcarch@gmail.com	

ARCHITECTS, INC. 214.663.4735 T. CHANG R. T. CHA 5834 WINDMIER LANE DALLAS, TEXAS 75252 STUDIOS PER, TEXAS STREET, PROSPER, య **TOWN OFFICES** 6TH EAST OLD PLAN ACADE





LANDSCAPE PLAN SCALE: 1" = 20'-0"

LANDSCAPE CALCULATIONS STREET FRONTAGE: SIXTH ST:

LARGE 3" CALIPER TREES REQUIRED: LARGE 3" CALIPER TREES PROVIDED:

COLEMAN ST: LARGE 3" CALIPER TREES REQUIRED: LARGE 3" CALIPER TREES PROVIDED:

PARKING LOT TOTAL PARKING SPACES: 12

REQUIRED INTERIOR LANDSCAPE AREA: 240 SF (20 SF/ PARKING SPACE) PROVIDED INTERIOR LANDSCAPE AREA: 324 SF 1 TREE PROVIDED AT THE TERMINUS OF EACH PARKING BAY 6FT WOODEN FENCE PROVIDED FOR SOLID SCREENING

PERIMETER LANDSCAPE EAST PROPERTY LINE: TREES REQUIRED (1 ORNAMENTAL TREE/130 LF): TREES PROVIDED:

90 LF 3 TREES (1 TREE/40 LF) 3

140 LF 4 TREES (1 TREE/40 LF) 4

139 LF

MULCHES

AFTER ALL PLANTING IS COMPLETE, CONTRACTOR SHALL INSTALL 3" THICK LAYER OF 1" RIVER ROCK MULCH, BEIGE COLOR, IN ALL PLANTING AREAS (EXCEPT FOR TURF AND SEEDED AREAS). CONTRACTOR SHALL SUBMIT SAMPLES OF ALL MULCHES TO LANDSCAPE ARCHITECT AND OWNER FOR APPROVAL PRIOR TO CONSTRUCTION. ABSOLUTELY NO EXPOSED GROUND SHALL BE LEFT SHOWING ANYWHERE ON THE PROJECT AFTER MULCH HAS BEEN INSTALLED (SUBJECT TO THE CONDITIONS AND REQUIREMENTS OF THE "GENERAL GRADING AND PLANTING NOTES" AND SPECIFICATIONS)

PLANTING AND IRRIGATION GUARANTEE

THE LANDSCAPE CONTRACTOR SHALL GUARANTEE THAT ALL NE\M.Y INSTALLED AND EXISTING PLANTS SHALL SURVIVE FOR ONE YEAR AFTER FINAL OWNER ACCEPTANCE OF THE INSTALLATION WORK, THE CONTRACTOR SHALL ALSO BE RESPONSIBLE FOR APPROPRIATE WATER OF THE LANDSCAPE THROUGH INSTALLATION OF A PROPERLY DESIGNED IRRIGATION SYSTEM, THE OWNER SHALL APPROVE THE SYSTEM DESIGN BEFORE INSTALLATION OF PLANTS OR IRRIGATION.

	SHADE TREES					
SYMBOL	BOTANICAL NAME	COMMON NAME	SIZE @ PLANTING	SPACING	QUANTITY	REMARKS
	ULMUS CRASSIFOLIA	CEDAR ELM	3" CALIBER 10' TO 12' HIGH	PER PLAN	2	

	ORNAMENTAL TREES					
SYMBOL	BOTANICAL NAME	COMMON NAME	SIZE @ PLANTING	SPACING	QUANTITY	REMARKS
	ACER PALMATUM ATROPURPUREUM	JAPANESE RED MAPLE	3" CALIBER 8 TO 10' HIGH	PER PLAN	9	

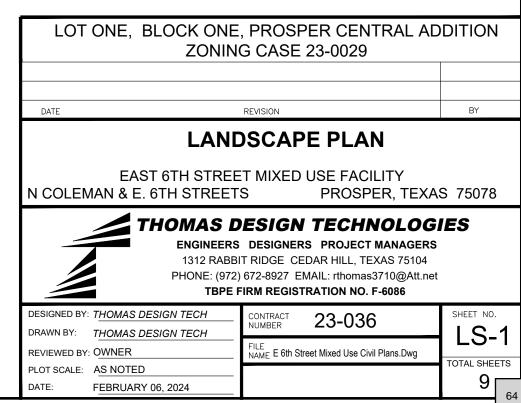
G	ROUND COVER/GRASS					
SYMBOL	BOTANICAL NAME	COMMON NAME	SIZE @ PLANTING	SPACING	QUANTITY	REMARKS
*	COLOCASIA	CAROLYN WHORTON CALADIUM	1.25 QUART	6" TO 9"	ХХ	
	CYNODON DACTYLON	BERMUDA GRASS	SOD	CONTINUOUS COVER	XX	

	SHRUBS					
SYMBOL	BOTANICAL NAME	COMMON NAME	SIZE @ PLANTING	SPACING	QUANTITY	REMARKS
	BUXUS SEMPERVIRENS 'SUFFRUTICOSA'	DWARF ENGLISH BOXWOOD	3 GALLON	4'-0" O.C.	9	
	ILEX VOMITORIA NANA	DWARF YAUPON HOLLY	3 GALLON	4'-0"O.C.	9	

Town of Prosper landscape general notes

- Standard language and/or notations, as follows: • Plant material shall be measured and sized according to the latest edition of the American Standard for
- Nursery Stock (ANSI Z60.1) All plant substitutions are subject to Town approval and must be specified on the approved landscape plan.
- Ground covers used in lieu of turf grass must provide complete coverage within one (1) year of planting and maintain adequate coverage as approved by the Town. • Trees must be planted four (4) feet or greater from curbs, sidewalks, utility lines, screening walls, and
- all structures. Single-trunk trees shall have a single, straight leader, and all trees shall be full, with balanced canopy. Major damage to trunk(s), or branches, will be cause for denial.
- All root flares shall be set at three (3) to four (4) inches above surrounding grade
- The tree pit shall be backfilled with native topsoil free of rock and other debris • Burlap, twine, and wire baskets shall be severed and removed from the top of the root ball.
- A 3-4" layer of mulch shall be provided around the base of the planted tree. The mulch shall be pulled back 1-2" from the trunk of the tree.
- No person(s) or entity may use improper or malicious maintenance or pruning techniques including, but not limited to,: topping or other non symmetrical trimming of trees, damage from a backhoe, or use of fire or poison Follow the American Standard for Nursery Stock (ANSI Z60.1) guidelines on pruning and maintenance.
- Landscape Computations Table: square footage of required/provided landscape area for perimeter and interior parking, number of trees/shrubs required/provided; credits for existing trees and substitutions*, in lieu of payment*
- Hardscape and other materials location, size, etc (i.e. trails and sidewalks, art, bridges, paving, benches, screens, fountains, ponds including depth of water, or other landscape features)*
- Proposed plant materials name (common and scientific) location, spacing size (height and spread at time of planting) in a legend. Create separate legends for: Trees for mitigation credits (show total required mitigation from Tree Mitigation Schedule and total credits) and plants for living screens in lieu of screening wall* • Label all plant symbols on plan by grouping (on individual pages).
- Assure coverage of right-of-way complete to existing street.
- Existing and proposed topography, with berms, which can encroach into non-TXDOT right-of-ways (maximize allowable space based on 3:1 height) detailing with one (1) foot contours and slope indicated.
- Include tree mitigation plan note(s) for any transplants, trees in addition to those being mandatory and payment
- amounts. If no trees existing on this property, add this note: "NO EXISTING TREES ON THIS SITE". • Detailed structural designs of entryway features (separate sheet including easements and utilities), elevations including description of maintenance provisions
- Topsoil shall be a minimum of eight (8) inches in depth in planting areas. Soil shall be free of stones, roots, and clods and any other foreign material that is not beneficial for plant growth.
- All plant beds shall be top-dressed with a minimum of three (3) inches of mulch.
- Trees overhanging walks and parking shall have a minimum clear branch height of seven (7) feet. Trees overhanging public street pavement drive aisles and fire lanes shall have a minimum clear branch height of fourteen (14) feet.
- A visibility triangle must be provided at all intersections, where shrubs are not to exceed thirty (30) inches in height, and trees shall have a minimum clear trunk height of nine (9) feet.
- Trees planted on a slope shall have the tree well at the average grade of the uphill slope.
- All areas of less than three (3) feet in width shall be grass, groundcover, or some type of Decorative river rock, pavers, or concrete. • The owner, tenant, and/or their agents, if any, shall be jointly and severally responsible for the maintenance,
- establishment, and permanence of plant material. All landscaping shall be maintained in a neat and orderly at all times including, but not limited to, mowing, edging, pruning, fertilizing, watering, de-weeding, and trash removal. • Plant material that is damaged, destroyed, or removed shall be replaced with Plants meeting minimum
- specifications per landscape plan. All turf/ground cover areas are to be established prior to receipt of
- Certificate of Occupancy, unless otherwise approved by the Town. • An automatic irrigation system shall be provided to irrigate all landscape areas Into streets, sidewalks, or alleys.
- No planting areas shall exceed 3:1 slope (3 ft Horizontal to 1 ft Vertical). • Earthen berms shall not include construction debris.
- All walkways shall meet ADA and TAS requirements.
- Landscape installation must comply with approved landscape plans, and as-built plans submitted to Parks and Recreation, prior to final acceptance by the Town and/or obtaining a Certificate of Occupancy. • Final inspection and approval of screening walls, irrigation, and landscape is subject to all public utilities, including but not limited to manholes, valves, water meters, cleanouts, and other appurtenances being
- accessible, adjusted to grade, and to the Town of Prosper Public Works Department standards.
- IMPORTANT: MINIMUM STANDARDS FOR PLANTS, AS SET FORTH IN THE ZONING ORDINANCE AND APPROVED LANDSCAPE PLANS ARE TAKEN SERIOUSLY BY THE TOWN AND PARKS AND
- RECREATION, INSTALLING INFERIOR PLANTS WITHOUT WRITTEN APPROVAL FROM A PARKS.
- REPRESENTATIVE MAY RESULT IN REJECTION OF SOME OR ALL PLANTS, THEREBY DELAYING
- RECEIPT OF A CERTIFICATE OF OCCUPANCY. ARCHITECTS AND LANDSCAPE CONTRACTORS ARE STRONGLY ENCOURAGED TO NOTIFY THE PARKS DEPARTMENT TO DISCUSS POSSIBLE
- DEFICIENCIES PRIOR TO INSTALLATION.
- Call Parks and Recreation at (972) 569-1160 at least forty-eight (48) hours prior to the following inspections: Proposed trail alignment Berm construction & grading

Escrow release Final inspection



DATE: FEBRUARY 06, 2024



PLANTING SPECIFICATIONS

GENERAL

- A. QUALIFICATIONS OF LANDSCAPE CONTRACTOR
 - ALL LANDSCAPE WORK SHOWN ON THESE PLANS SHALL BE PERFORMED BY A SINGLE FIRM SPECIALIZING IN
 - LANDSCAPE PLANTING. A LIST OF SUCCESSFULLY COMPLETED PROJECTS OF THIS TYPE, SIZE AND NATURE MAY BE REQUESTED BY THE
- OWNER FOR FURTHER QUALIFICATION MEASURES. THE LANDSCAPE CONTRACTOR SHALL HOLD A VALID NURSERY AND FLORAL CERTIFICATE ISSUED BY THE TEXAS DEPARTMENT OF AGRICULTURE, AS WELL AS OPERATE UNDER A COMMERCIAL PESTICIDE APPLICATOR LICENSE ISSUED BY EITHER THE TEXAS DEPARTMENT OF AGRICULTURE OR THE TEXAS STRUCTURAL PEST CONTROL BOARD. SCOPE OF WORK
- WORK COVERED BY THESE SECTIONS INCLUDES THE FURNISHING AND PAYMENT OF ALL MATERIALS, LABOR SERVICES, EQUIPMENT, LICENSES, TAXES AND ANY OTHER ITEMS THAT ARE NECESSARY FOR THE EXECUTION INSTALLATION AND COMPLETION OF ALL WORK, SPECIFIED HEREIN AND / OR SHOWN ON THE LANDSCAPE PLANS, NOTES, AND DETAILS.
- ALL WORK SHALL BE PERFORMED IN ACCORDANCE WITH ALL APPLICABLE LAWS, CODES AND REGULATIONS REQUIRED BY AUTHORITIES HAVING JURISDICTION OVER SUCH WORK, INCLUDING ALL INSPECTIONS AND PERMITS REQUIRED BY FEDERAL, STATE AND LOCAL AUTHORITIES IN SUPPLY, TRANSPORTATION AND INSTALLATION OF MATERIALS
- THE LANDSCAPE CONTRACTOR SHALL VERIFY THE LOCATION OF ALL UNDERGROUND UTILITY LINES (WATER, SEWER, ELECTRICAL, TELEPHONE, GAS, CABLE, TELEVISION, ETC.) PRIOR TO THE START OF ANY WORK.

PRODUCTS

A. ALL MANUFACTURED PRODUCTS SHALL BE NEW. CONTAINER AND BALLED-AND-BURLAPPED PLANTS:

- FURNISH NURSERY-GROWN PLANTS COMPLYING WITH ANSI Z60.1-2004. PROVIDE WELL-SHAPED, FULLY BRANCHED, HEALTHY, VIGOROUS STOCK FREE OF DISEASE, INSECTS, EGGS, LARVAE, AND DEFECTS SUCH AS KNOTS, SUN SCALD, INJURIES, ABRASIONS, AND DISFIGUREMENT. ALL PLANTS WITHIN A SPECIES SHALL HAVE SIMILAR SIZE, AND SHALL BE OF A FORM TYPICAL FOR THE SPECIES. ALL TREES SHALL BE OBTAINED FROM SOURCES WITHIN 200 MILES OF THE PROJECT SITE, AND WITH SIMILAR CLIMACTIC CONDITIONS.
- ROOT SYSTEMS SHALL BE HEALTHY, DENSELY BRANCHED ROOT SYSTEMS, NON-POT-BOUND, FREE FROM
- ENCIRCLING AND/OR GIRDLING ROOTS, AND FREE FROM ANY OTHER ROOT DEFECTS (SUCH AS J-SHAPED ROOTS). ANY PLANT DEEMED UNACCEPTABLE BY THE LANDSCAPE ARCHITECT OR OWNER SHALL BE IMMEDIATELY REMOVED FROM THE SITE AND SHALL BE REPLACED WITH AN ACCEPTBLE PLANT OF LIKE TYPE AND SIZE AT THE CONTRACTOR'S OWN EXPENSE. ANY PLANTS APPEARING TO BE UNHEALTHY, EVEN IF DETERMINED TO STILL BE ALIVE, SHALL NOT BE ACCEPTED. THE LANDSCAPE ARCHITECT AND OWNER SHALL BE THE SOLE JUDGES AS TO THE ACCEPTABILITY OF PLANT MATERIAL.
- ALL TREES SHALL BE STANDARD IN FORM, UNLESS OTHERWISE SPECIFIED. TREES WITH CENTRAL LEADERS WILL NOT BE ACCEPTED IF LEADER IS DAMAGED OR REMOVED. PRUNE ALL DAMAGED TWIGS AFTER PLANTING. CALIPER MEASUREMENTS FOR STANDARD (SINGLE TRUNK) TREES SHALL BE AS FOLLOWS: SIX INCHES ABOVE THE ROOT FLARE FOR TREES UP TO AND INCLUDING FOUR INCHES IN CALIPER, AND TWELVE INCHES ABOVE THE ROOT
- FLARE FOR TREES EXCEEDING FOUR INCHES IN CALIPER. MULTI-TRUNK TREES SHALL BE MEASURED BY THEIR OVERALL HEIGHT, MEASURED FROM THE TOP OF THE ROOT
- ANY TREE OR SHRUB SHOWN TO HAVE EXCESS SOIL PLACED ON TOP OF THE ROOT BALL, SO THAT THE ROOT FLARE HAS BEEN COMPLETELY COVERED, SHALL BE REJECTED SOD: PROVIDE WELL-ROOTED SOD OF THE VARIETY NOTED ON THE PLANS. SOD SHALL BE CUT FROM HEALTHY, MATURE
- TURF WITH SOIL THICKNESS OF 3/4" TO 1". EACH PALLET OF SOD SHALL BE ACCOMPANIED BY A CERTIFICATE FROM SUPPLIER STATING THE COMPOSITION OF THE SOD. SEED: PROVIDE BLEND OF SPECIES AND VARIETIES AS NOTED ON THE PLANS, WITH MAXIMUM PERCENTAGES OF PURITY,
- GERMINATION, AND MINIMUM PERCENTAGE OF WEED SEED AS INDICATED ON PLANS. EACH BAG OF SEED SHALL BE ACCOMPANIED BY A TAG FROM THE SUPPLIER INDICATING THE COMPOSITION OF THE SEED. TOPSOIL: SANDY TO CLAY LOAM TOPSOIL, FREE OF STONES LARGER THAN ½ INCH, FOREIGN MATTER, PLANTS, ROOTS, AND SEEDS.
- COMPOST: WELL-COMPOSTED, STABLE, AND WEED-FREE ORGANIC MATTER, pH RANGE OF 5.5 TO 8; MOISTURE CONTENT 35 TO 55 PERCENT BY WEIGHT; 100 PERCENT PASSING THROUGH 3/4-INCH SIEVE; SOLUBLE SALT CONTENT OF 5 TO 10 DECISIEMENS/M; NOT EXCEEDING 0.5 PERCENT INERT CONTAMINANTS AND FREE OF SUBSTANCES TOXIC TO PLANTINGS. NO MANURE OR ANIMAL-BASED PRODUCTS SHALL BE USED.
- FERTILIZER: GRANULAR FERTILIZER CONSISTING OF NITROGEN, PHOSPHORUS, POTASSIUM, AND OTHER NUTRIENTS IN PROPORTIONS, AMOUNTS, AND RELEASE RATES RECOMMENDED IN A SOIL REPORT FROM A QUALIFIED SOIL-TESTING AGENCY (SEE BELOW)
- MULCH: SIZE AND TYPE AS INDICATED ON PLANS, FREE FROM DELETERIOUS MATERIALS AND SUITABLE AS A TOP DRESSING OF TREES AND SHRUBS. WEED FABRIC: 5 OUNCE, WOVEN, NEEDLE-PUNCHED FABRIC, SUCH AS DEWITT PRO5 LANDSCAPE FABRIC (OR APPROVED
- EQUAL)
- TREE STAKING AND GUYING STAKES: 6' LONG GREEN METAL T-POSTS

THE MANUFACTURER'S LABELED RATES.

- GUY AND TIE WIRE: ASTM A 641, CLASS 1, GALVANIZED-STEEL WIRE, 2-STRAND, TWISTED, 0.106 INCH DIAMETER. STRAP CHAFING GUARD: REINFORCED NYLON OR CANVAS AT LEAST 1-1/2 INCH WIDE, WITH GROMMETS TO PROTECT TREE TRUNKS FROM DAMAGE.
- STEEL EDGING: PROFESSIONAL STEEL EDGING, 14 GAUGE THICK X 4 INCHES WIDE, FACTORY PAINTED DARK GREEN. ACCEPTABLE MANUFACTURERS INCLUDE COL-MET OR APPROVED EQUAL. PRE-EMERGENT HERBICIDES: ANY GRANULAR, NON-STAINING PRE-EMERGENT HERBICIDE THAT IS LABELED FOR THE SPECIFIC ORNAMENTALS OR TURF ON WHICH IT WILL BE UTILIZED. PRE-EMERGENT HERBICIDES SHALL BE APPLIED PER

METHODS

A. SOIL PREPARATION

- BEFORE STARTING WORK, THE LANDSCAPE CONTRACTOR SHALL VERIFY THAT THE GRADE OF ALL LANDSCAPE AREAS ARE WITHIN +/-0.1' OF FINISH GRADE. THE CONTRACTOR SHALL NOTIFY THE OWNER IMMEDIATELY SHOULD ANY DISCREPANCIES EXIST. 2.
- SOIL TESTING: a. AFTER FINISH GRADES HAVE BEEN ESTABLISHED, CONTRACTOR SHALL HAVE SOIL SAMPLES TESTED BY AN ESTABLISHED SOIL TESTING LABORATORY FOR THE FOLLOWING: SOIL TEXTURAL CLASS, GENERAL SOIL FERTILITY, pH, ORGANIC MATTER CONTENT, SALT (CEC), LIME, SODIUM ADSORPTION RATIO (SAR) AND BORON
- CONTENT. EACH SAMPLE SUBMITTED SHALL CONTAIN NO LESS THAN ONE QUART OF SOIL CONTRACTOR SHALL ALSO SUBMIT THE PROJECT'S PLANT LIST TO THE LABORATORY ALONG WITH THE SOIL SAMPLES.
- THE SOIL REPORT PRODUCED BY THE LABORATORY SHALL CONTAIN RECOMMENDATIONS FOR THE FOLLOWING (AS APPROPRIATE): GENERAL SOIL PREPARATION AND BACKFILL MIXES, PRE-PLANT FERTILIZER APPLICATIONS, AND ANY OTHER SOIL RELATED ISSUES. THE REPORT SHALL ALSO PROVIDE A FERTILIZER PROGRAM FOR THE ESTABLISHMENT PERIOD AND FOR LONG-TERM MAINTENANCE.
- THE CONTRACTOR SHALL INSTALL SOIL AMENDMENTS AND FERTILIZERS PER THE SOILS REPORT RECOMMENDATIONS. ANY CHANGE IN COST DUE TO THE SOIL REPORT RECOMMENDATIONS, EITHER INCREASE OR DECREASE, SHALL BE SUBMITTED TO THE OWNER WITH THE REPORT.
- FOR BIDDING PURPOSES ONLY, THE SOIL PREPARATION SHALL CONSIST OF THE FOLLOWING: a. TURF: INCORPORATE THE FOLLOWING AMENDMENTS INTO THE TOP 8" OF SOIL BY MEANS OF ROTOTILLING AFTER CROSS-RIPPING:
- NITROGEN STABILIZED ORGANIC AMENDMENT 4 CU. YDS. PER 1,000 S.F
- AMMONIUM PHOSPHATE 16-20-0 15 LBS PER 1,000 S.F.
- AGRICULTURAL GYPSUM 100 LBS PER 1,000 S.F.
- TREES, SHRUBS, AND PERENNIALS: INCORPORATE THE FOLLOWING AMENDMENTS INTO THE TOP 8" OF SOIL BY MEANS OF ROTOTILLING AFTER CROSS-RIPPING: NITROGEN STABILIZED ORGANIC AMENDMENT - 4 CU. YDS. PER 1,000 S.F.
- 12-12-12 FERTILIZER 10 LBS. PER CU. YD.
- AGRICULTURAL GYPSUM 10 LBS. PER CU. YD.
- IRON SULPHATE 2 LBS. PER CU. YD. CONTRACTOR SHALL ENSURE THAT THE GRADE IN SOD AREAS SHALL BE 1" BELOW FINISH GRADE BEFORE INSTALLING SOIL AMENDMENTS, AND 2" BELOW FINISH GRADE IN SHRUB AREAS BEFORE INSTALLING SOIL AMENDMENTS. MULCH COVER WITHIN 6" OF CONCRETE WALKS AND CURBS SHALL NOT PROTRUDE ABOVE THE FINISH SURFACE OF THE WALKS AND CURBS. MULCH COVER WITHIN 12" OF WALLS SHALL BE AT LEAST 3" LOWER THAN THE TOP OF WALL
- ONCE SOIL PREPARATION IS COMPLETE, THE LANDSCAPE CONTRACTOR SHALL ENSURE THAT THERE ARE NO DEBRIS, TRASH, OR STONES LARGER THAN 1" REMAINING IN THE TOP 6" OF SOIL.

B. GENERAL PLANTING REMOVE ALL NURSERY TAGS AND STAKES FROM PLANTS. AT THE MANUFACTURER'S RECOMMENDED RATE. TRENCHING NEAR EXISTING TREES: GRADE AT THE TRUNK). ALL EXCAVATION WITHIN THE CRZ SHALL BE PERFORMED USING HAND TOOLS. NO MACHINE EXCAVATION OR TRENCHING OF ANY KIND SHALL BE ALLOWED WITHIN THE CRZ. ALTER ALIGNMENT OF PIPE TO AVOID TREE ROOTS 1-1/2" AND LARGER IN DIAMETER. WHERE TREE ROOTS 1-1/2" AND LARGER IN DIAMETER ARE ENCOUNTERED IN THE FIELD, TUNNEL UNDER SUCH ROOTS. WRAP EXPOSED ROOTS WITH SEVERAL LAYERS OF BURLAP AND KEEP MOIST. CLOSE ALL TRENCHES WITHIN THE CANOPY DRIP LINES WITHIN 24 HOURS. d. ALL SEVERED ROOTS SHALL BE HAND PRUNED WITH SHARP TOOLS AND ALLOWED TO AIR-DRY. DO NOT USE ANY SORT OF SEALERS OR WOUND PAINTS. TREE PLANTING TREE PLANTING HOLES SHALL BE EXCAVATED TO MINIMUM WIDTH OF TWO TIMES THE WIDTH OF THE ROOTBALL, AND TO A DEPTH EQUAL TO THE DEPTH OF THE ROOTBALL LESS TWO INCHES. SCARIFY THE SIDES AND BOTTOM OF THE PLANTING HOLE PRIOR TO THE PLACEMENT OF THE TREE. REMOVE ANY GLAZING THAT MAY HAVE BEEN CAUSED DURING THE EXCAVATION OF THE HOLE. FOR CONTAINER TREES, TO REMOVE ANY POTENTIALLY GIRDLING ROOTS AND OTHER ROOT DEFECTS, THE CONTRACTOR SHALL SHAVE A 1" LAYER OFF OF THE SIDES AND BOTTOM OF THE ROOTBALL OF ALL TREES JUST BEFORE PLACING INTO THE PLANTING PIT. DO NOT "TEASE" ROOTS OUT FROM THE ROOTBALL INSTALL THE TREE ON UNDISTURBED SUBGRADE SO THAT THE TOP OF THE ROOTBALL IS TWO TO 4. THREE INCHES ABOVE THE SURROUNDING GRADE. BACKFILL THE TREE HOLE UTILIZING THE EXISTING TOPSOIL FROM ON-SITE. ROCKS LARGER THAN 1" DIA. AND ALL OTHER DEBRIS SHALL BE REMOVED FROM THE SOIL PRIOR TO THE BACKFILL. SHOULD ADDITIONAL SOIL BE REQUIRED TO ACCOMPLISH THIS TASK, IMPORT ADDITIONAL TOPSOIL FROM OFF-SITE AT NO ADDITIONAL COST TO THE OWNER. THE TOTAL NUMBER OF TREE STAKES (BEYOND THE MINIMUMS LISTED BELOW) WILL BE LEFT TO THE LANDSCAPE CONTRACTOR'S DISCRETION. SHOULD ANY TREES FALL OR LEAN, THE LANDSCAPE CONTRACTOR SHALL STRAIGHTEN THE TREE, OR REPLACE IT SHOULD IT BECOME DAMAGED. TREE STAKING SHALL ADHERE TO THE FOLLOWING GUIDELINES: a. 15 - 30 GAL TREES TWO STAKES PER TREE THREE STAKES PER TREE b. 45 - 100 GAL TREES THREE STAKES PER TREE MINIMUM, POSITIONED AS NEEDED TO c. MULTI-TRUNK TREES STABILZE THE TREE UPON COMPLETION OF PLANTING, CONSTRUCT AN EARTH WATERING BASIN AROUND THE TREE. COVER THE INTERIOR OF THE TREE RING WITH THE WEED BARRIER CLOTH AND TOPDRESS WITH MULCH (TYPE AND DEPTH PER PLANS) SHRUB, PERENNIAL, AND GROUNDCOVER PLANTING DIG THE PLANTING HOLES TWICE AS WIDE AND 2" LESS DEEP THAN EACH PLANT'S ROOTBALL. INSTALL THE PLANT IN THE HOLE. BACKFILL AROUND THE PLANT WITH SOIL AMENDED PER SOIL TEST RECOMMENDATIONS. INSTALL THE WEED BARRIER CLOTH, OVERLAPPING IT AT THE ENDS. UTILIZE STEEL STAPLES TO KEEP 2 THE WEED BARRIER CLOTH IN PLACE. WHEN PLANTING IS COMPLETE, INSTALL MULCH (TYPE AND DEPTH PER PLANS) OVER ALL PLANTING BEDS, COVERING THE ENTIRE PLANTING AREA. SODDING SOD VARIETY TO BE AS SPECIFIED ON THE LANDSCAPE PLAN. LAY SOD WITHIN 24 HOURS FROM THE TIME OF STRIPPING. DO NOT LAY IF THE GROUND IS FROZEN. LAY THE SOD TO FORM A SOLID MASS WITH TIGHTLY FITTED JOINTS. BUTT ENDS AND SIDES OF SOD STRIPS - DO NOT OVERLAP. STAGGER STRIPS TO OFFSET JOINTS IN ADJACENT COURSES. ROLL THE SOD TO ENSURE GOOD CONTACT OF THE SOD'S ROOT SYSTEM WITH THE SOIL UNDERNEATH. WATER THE SOD THOROUGHLY WITH A FINE SPRAY IMMEDIATELY AFTER PLANTING TO OBTAIN AT LEAST SIX INCHES OF PENETRATION INTO THE SOIL BELOW THE SOD. HYDROMULCHING THE HYDROMULCH MIX (PER 1,000 SF) SHALL BE AS FOLLOWS: a. WINTER MIX (OCTOBER 1 - MARCH 31) 50# CELLULOSE FIBER MULCH 2# UNHULLED BERMUDA SEED 2# ANNUAL RYE SEED 15# 15-15-15 WATER SOLUBLE FERTILIZER SUMMER MIX (APRIL 1 - SEPTEMBER 30) 50# CELLULOSE FIBER MULCH 2# HULLED BERMUDA SEED 15# 15-15-15 WATER SOLUBLE FERTILIZER G. CLEAN UP DURING LANDSCAPE PREPARATION AND PLANTING, KEEP ALL PAVEMENT CLEAN AND ALL WORK AREAS 1. IN A NEAT, ORDERLY CONDITION. DISPOSED LEGALLY OF ALL EXCAVATED MATERIALS OFF THE PROJECT SITE. H. INSPECTION AND ACCEPTANCE UPON COMPLETION OF THE WORK, THE LANDSCAPE CONTRACTOR SHALL PROVIDE THE SITE CLEAN, FREE OF DEBRIS AND TRASH, AND SUITABLE FOR USE AS INTENDED. THE LANDSCAPE CONTRACTOR SHALL THEN REQUEST AN INSPECTION BY THE OWNER TO DETERMINE FINAL ACCEPTABILITY. WHEN THE INSPECTED PLANTING WORK DOES NOT COMPLY WITH THE CONTRACT DOCUMENTS, THE LANDSCAPE CONTRACTOR SHALL REPLACE AND/OR REPAIR THE REJECTED WORK TO THE OWNER'S SATISFACTION WITHIN 24 HOURS. THE LANDSCAPE MAINTENANCE PERIOD WILL NOT COMMENCE UNTIL THE LANDSCAPE WORK HAS 4. BEEN RE-INSPECTED BY THE OWNER AND FOUND TO BE ACCEPTABLE. AT THAT TIME, A WRITTEN NOTICE OF FINAL ACCEPTANCE WILL BE ISSUED BY THE OWNER, AND THE MAINTENANCE AND GUARANTEE PERIODS WILL COMMENCE. LANDSCAPE MAINTENANCE THE LANDSCAPE CONTRACTOR SHALL BE RESPONSIBLE FOR THE MAINTENANCE OF ALL WORK SHOWN ON THESE PLANS FOR 90 DAYS BEYOND FINAL ACCEPTANCE OF ALL LANDSCAPE WORK BY THE OWNER. LANDSCAPE MAINTENANCE SHALL INCLUDE WEEKLY SITE VISITS FOR THE FOLLOWING ACTIONS (AS APPROPRIATE): PROPER PRUNING, RESTAKING OF TREES, RESETTING OF PLANTS THAT HAVE SETTLED, MOWING AND AERATION OF LAWNS, WEEDING, RESEEDING AREAS WHICH HAVE NOT GERMINATED WELL, TREATING FOR INSECTS AND DISEASES, REPLACEMENT OF MULCH, REMOVAL OF LITTER, REPAIRS TO THE IRRIGATION SYSTEM DUE TO FAULTY PARTS AND/OR WORKMANSHIP, AND THE APPROPRIATE WATERING OF ALL PLANTINGS. THE LANDSCAPE CONTRACTOR SHALL MAINTAIN THE IRRIGATION SYSTEM IN PROPER WORKING ORDER, WITH SCHEDULING ADJUSTMENTS BY SEASON TO MAXIMIZE WATER CONSERVATION. SHOULD SEEDED AND/OR SODDED AREAS NOT BE COVERED BY AN AUTOMATIC IRRIGATION SYSTEM, CONDITIONS MUST OCCUR:

- NEATLY MOWED. WARRANTY PERIOD, PLANT GUARANTEE AND REPLACEMENTS THE LANDSCAPE CONTRACTOR SHALL GUARANTEE ALL TREES, SHRUBS, PERENNIALS, SOD,

EXCEPT IN AREAS TO BE PLANTED WITH ORNAMENTAL GRASSES, APPLY PRE-EMERGENT HERBICIDES

a. CONTRACTOR SHALL NOT DISTURB ROOTS 1-1/2" AND LARGER IN DIAMETER WITHIN THE CRITICAL ROOT ZONE (CRZ) OF EXISTING TREES, AND SHALL EXERCISE ALL POSSIBLE CARE AND

PRECAUTIONS TO AVOID INJURY TO TREE ROOTS, TRUNKS, AND BRANCHES. THE CRZ IS

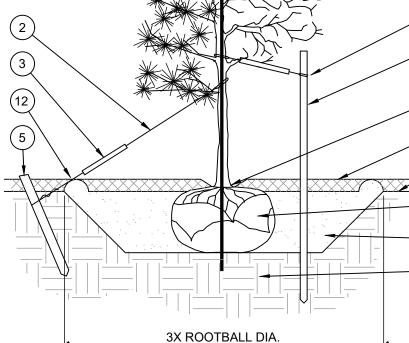
EQUAL TO 1' FOR EVERY 1" OF TRUNK DIAMETER-AT-BREAST-HEIGHT (4.5' ABOVE THE AVERAGE

DEFINED AS A CIRCULAR AREA EXTENDING OUTWARD FROM THE TREE TRUNK, WITH A RADIUS



CONIFEROUS

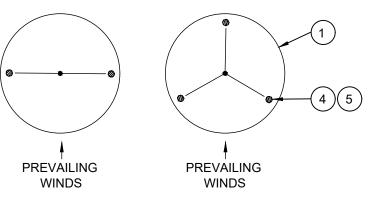
TREE



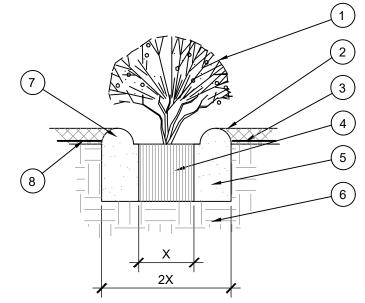
NON-CONIFEROUS

TRFF









(1) TREE CANOPY. (2) CINCH-TIES (24" BOX TREES AND SMALLER) OR 12

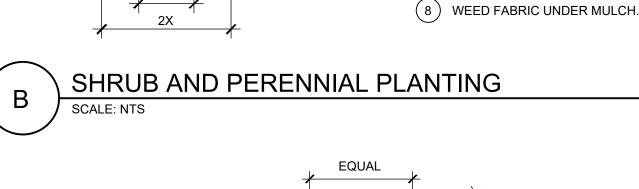
- SECURE TIES OR STRAPS TO TRUNK JUST ABOVE LOWEST MAJOR BRANCHES. (3) 24" X 3/4" P.V.C. MARKERS OVER WIRES.
- (4) GREEN STEEL T-POSTS. EXTEND POSTS 12" MIN. INTO UNDISTURBED SOIL.
- (5) PRESSURE-TREATED WOOD DEADMAN, TWO PER TREE (MIN.). BURY OUTSIDE OF PLANTING PIT AND 18" MIN. INTO UNDISTURBED SOIL
- (6) TRUNK FLARE.

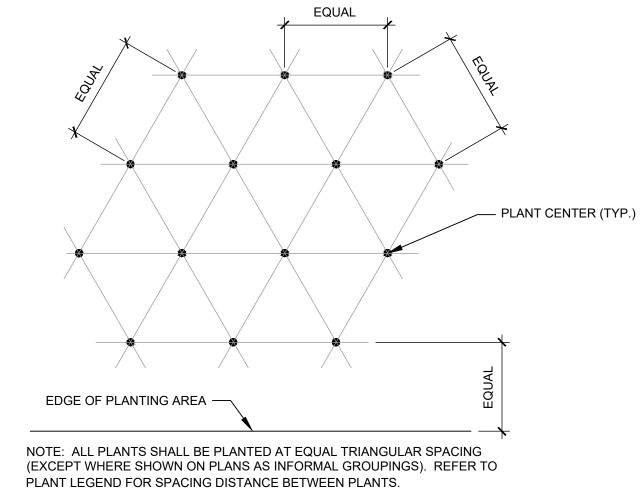
(4)

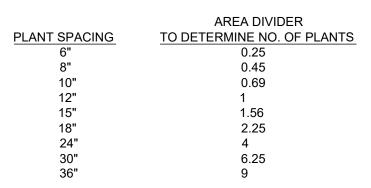
- 7) MULCH, TYPE AND DEPTH PER PLANS. DO NOT PLACE MULCH WITHIN 6" OF TRUNK.
- (8) FINISH GRADE
- 9) ROOT BALL.
- (10) BACKFILL. AMEND AND FERTILIZE ONLY AS RECOMMENDED IN SOIL FERTILITY ANALYSIS.
- (11) UNDISTURBED NATIVE SOIL.
- (12) 4" HIGH EARTHEN WATERING BASIN

. SCARIFY SIDES OF PLANTING PIT PRIOR TO SETTING TREE. 2. REMOVE EXCESS SOIL APPLIED ON TOP OF THE ROOTBALL THAT COVERS THE ROOT FLARE. THE PLANTING HOLE DEPTH SHALL BE SUCH THAT THE ROOTBALL RESTS ON UNDISTURBED SOIL, AND THE ROOT FLARE IS 3"-5" ABOVE FINISH GRADE. 3. FOR B&B TREES, CUT OFF BOTTOM 1/3 OF WIRE BASKET BEFORE

- PLACING TREE IN HOLE, CUT OFF AND REMOVE REMAINDER OF BASKET AFTER TREE IS SET IN HOLE, REMOVE ALL NYLON TIES, TWINE, ROPE, AND OTHER PACKING MATERIAL. REMOVE AS MUCH
- BURLAP FROM AROUND ROOTBALL AS IS PRACTICAL. REMOVE ALL NURSERY STAKES AFTER PLANTING. FOR TREES OVER 3" CALIPER AND TREES 36" BOX AND LARGER, USE THREE STAKES OR DEADMEN (AS APPROPRIATE), SPACED EVENLY AROUND TREE
- 6. STAKING SHALL BE TIGHT ENOUGH TO PREVENT TRUNK FROM BENDING, BUT LOOSE ENOUGH TO ALLOW SOME TRUNK MOVEMENT IN WIND
- (1) SHRUB, PERENNIAL, OR ORNAMENTAL GRASS.
- (2) MULCH, TYPE AND DEPTH PER PLANS. PLACE NO MORE THAN 1" OF MULCH WITHIN 6" OF PLANT CENTER.
- (3) FINISH GRADE
- (4) ROOT BALL.
- (5) BACKFILL. AMEND AND FERTILIZE ONLY AS RECOMMENDED IN SOIL FERTILITY ANALYSIS.
- (6) UNDISTURBED NATIVE SOIL
- (7) 3" HIGH EARTHEN WATERING BASIN







EXAMPLE: PLANTS AT 18" O.C. IN 100 SF OF PLANTING AREA = 100/2.25 = 44 PLANTS

PLANT SPACING

SCALE: NTS

RESEEDED (AS APPROPRIATE) PRIOR TO FINAL ACCEPTANCE. ALL SODDED TURF SHALL BE

SEEDED/HYDROMULCHED AREAS, AND IRRIGATION SYSTEMS FOR A PERIOD OFONE YEAR FROM THE DATE OF THE OWNER'S FINAL ACCEPTANCE (90 DAYS FOR ANNUAL PLANTS). THE CONTRACTOR SHALL REPLACE, AT HIS OWN EXPENSE AND TO THE SATISFACTION OF THE OWNER, ANY PLANTS WHICH DIE IN THAT TIME, OR REPAIR ANY PORTIONS OF THE IRRIGATION SYSTEM WHICH OPERATE IMPROPERLY. AFTER THE INITIAL MAINTENANCE PERIOD AND DURING THE GUARANTEE PERIOD, THE LANDSCAPE CONTRACTOR SHALL ONLY BE RESPONSIBLE FOR REPLACEMENT OF PLANTS WHEN PLANT DEATH CANNOT BE ATTRIBUTED DIRECTLY TO OVERWATERING OR OTHER DAMAGE BY HUMAN ACTIONS. PROVIDE A MINIMUM OF (2) COPIES OF RECORD DRAWINGS TO THE OWNER UPON COMPLETION OF WORK. A RECORD DRAWING IS A RECORD OF ALL CHANGES THAT OCCURRED IN THE FIELD AND THAT ARE DOCUMENTED THROUGH CHANGE ORDERS, ADDENDA, OR CONTRACTOR/CONSULTANT DRAWING MARKUPS.

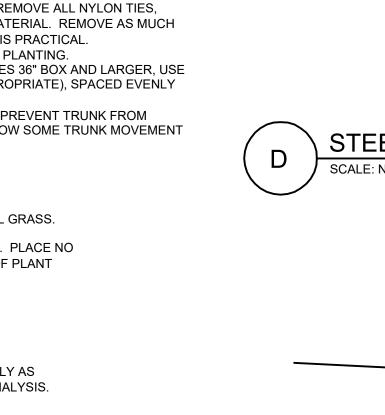
THE LANDSCAPE CONTRACTOR SHAL BE RESPONSIBLE FOR WATERING THESE AREAS AND OBTAINING A FULL, HEALTHY STAND OF GRASS AT NO ADDITIONAL COST TO THE OWNER. TO ACHIEVE FINAL ACCEPTANCE AT THE END OF THE MAINTENANCE PERIOD, ALL OF THE FOLLOWING

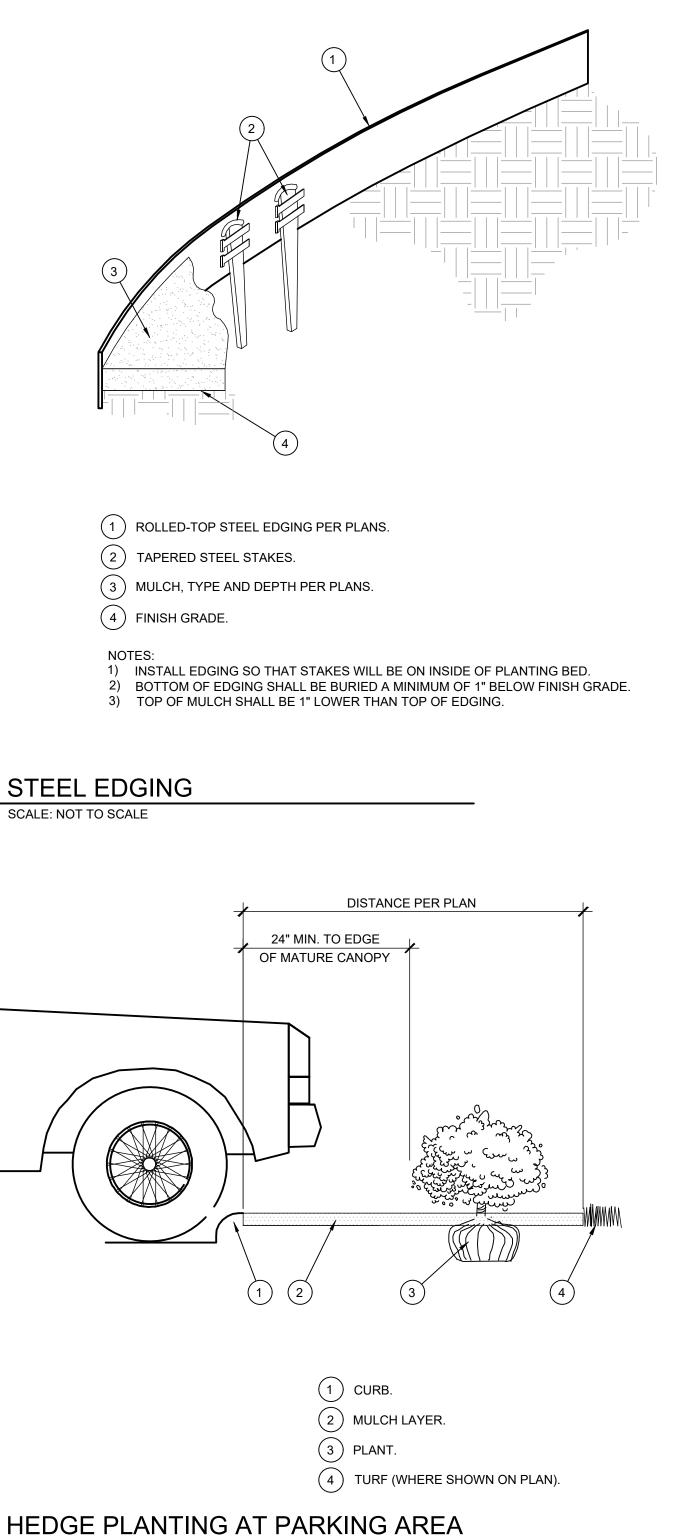
SEASONAL DORMANCY). ALL PLANTS NOT MEETING THIS CONDITION SHALL BE REJECTED AND


a. THE LANDSCAPE SHALL SHOW ACTIVE, HEALTHY GROWTH (WITH EXCEPTIONS MADE FOR REPLACED BY HEALTHY PLANT MATERIAL PRIOR TO FINAL ACCEPTANCE. ALL HARDSCAPE SHALL BE CLEANED PRIOR TO FINAL ACCEPTANCE.

SODDED AREAS MUST BE ACTIVELY GROWING AND MUST REACH A MINIMUM HEIGHT OF 1 1/2 INCHES BEFORE FIRST MOWING. HYDROMULCHED AREAS SHALL SHOW ACTIVE, HEALTHY GROWTH. BARE AREAS LARGER THAN TWELVE SQUARE INCHES MUST BE RESODDED OR

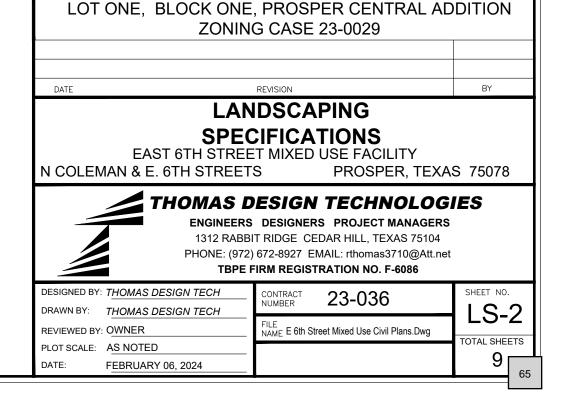
GAUGE GALVANIZED WIRE WITH NYLON TREE STRAPS AT TREE AND STAKE (36" BOX TREES AND LARGER).







SCALE: NOT TO SCALE



PLANNING

No. 5



То:	Planning & Zoning Commission	ltem
From:	Suzanne Porter, AICP, Planning Manager	
Through:	David Hoover, AICP, Director of Development Services	
Re:	Planning & Zoning Commission Meeting – March 5, 2024	

Agenda Item:

Conduct a Public Hearing and consider and act upon a request to amend the number of contiguous units that constitute a row of Townhomes in Planned Development-111 (PD-111), Ordinance No. 2021-52, located north of US 380 (University Drive) and west of Lakewood Drive. (ZONE-24-0003)

Future Land Use Plan:

The Future Land Use Plan recommends US 380 Highway District and Medium Density Residential.

Zoning:

The property is zoned Planned Development-111 (Single Family/Mixed Use).

Thoroughfare Plan:

This property has direct access to Lakewood Drive and the future extension of Richland Boulevard.

Parks Master Plan:

The Parks Master Plan does not indicate a park is needed on the subject property.

Legal Obligations and Review:

Notification was provided as required by the Zoning Ordinance and state law. Staff has not received any response to the proposed zoning request to date. Notify HOAs and check Planning Email Inbox and any letters.

Attached Documents:

- 1. Aerial & Zoning Maps
- 2. Exhibit A Preliminary Plat (D22-0003) Staff Report & Meeting Minutes

Description of Agenda Item:

Staff proposes a text amendment to the Townhome component of Planned Development-111. Currently, the Planned Development standards state that the maximum number of Townhome units in a row is seven (7) and is silent regarding the minimum number of attached units. When a Planned Development does not specifically address a standard, the Zoning Ordinance requirements are applied. In this case, the Zoning Ordinance states that the minimum number of units in a Townhome is three (3).

Zoning Ordinance, Chapter 3, Section 2 (Definitions)

Townhome (Single Family Dwelling, Attached) means a structure located on a lot with fee simple ownership and containing three to eight dwelling units with each unit designed for occupancy by one family and each unit attached to another by a common wall.

On March 1, 2022, the developer requested Planning & Zoning Commission consideration to approve a Preliminary Plat (D22-0003) for a 154-lot Townhome subdivision called The Dominion at Brookhollow. The lots were designed to accommodate two (2) attached units. The Staff Report for this project states, "townhome units in this development consist of two (2) attached units per building." The preliminary plat was approved on the Consent Agenda by a vote of 6-0.

Staff recommends the following modification to the language in the Planned Development so that it aligns with the intent of the development and the approved Preliminary Plat.

Current:

Maximum Adjoined Units: Buildings shall be a maximum of seven (7) connected residential units with a minimum of fourteen feet (14') of separation between buildings.

Proposed:

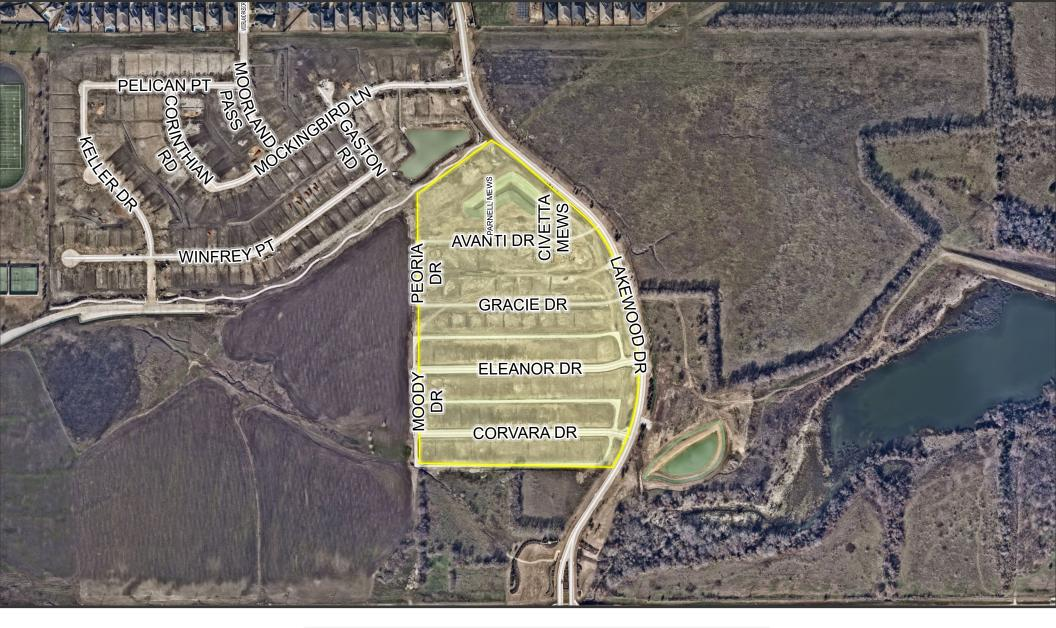
Minimum and Maximum Adjoined Units: Buildings shall be two (2) to seven (7) connected residential units with a minimum of fourteen feet (14') of separation between buildings.


Town Staff Recommendation:

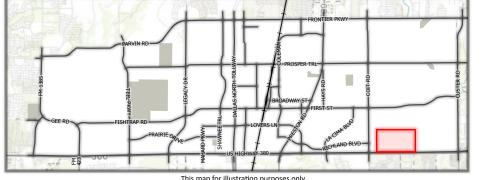
Town Staff recommends approval of the request to amend the number of contiguous units that constitute a row of Townhomes in Planned Development-111 (PD-111), Ordinance No. 2021-52, located north of US 380 (University Drive) and west of Lakewood Drive.

Town Council Public Hearing:

Upon a recommendation by the Planning & Zoning Commission, a Public Hearing for this item will be scheduled for the Town Council at their Regular meeting on March 12, 2024.





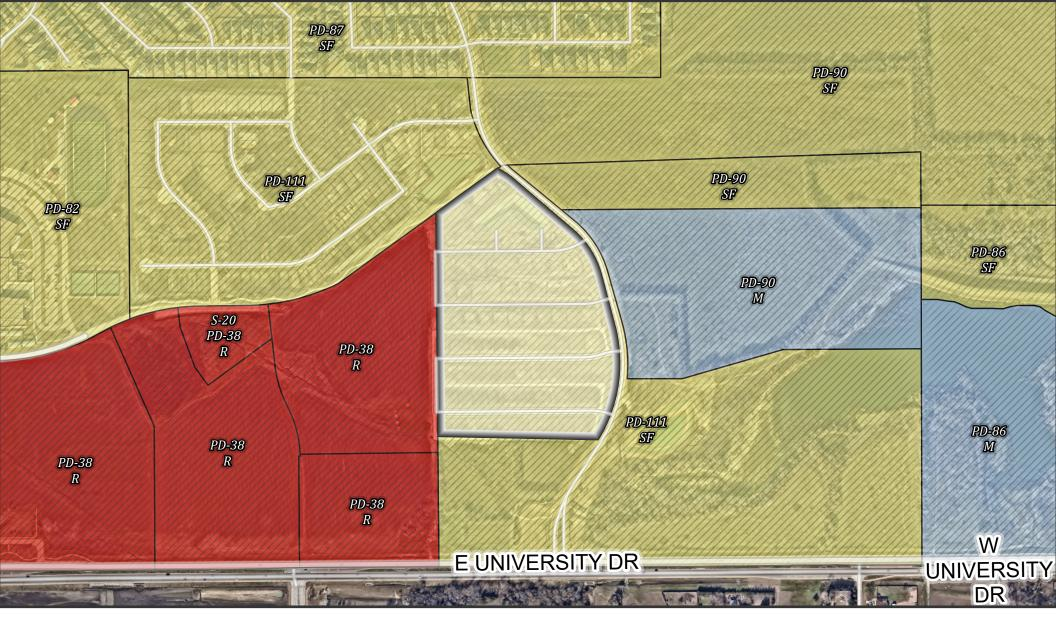



ZONE-24-0003

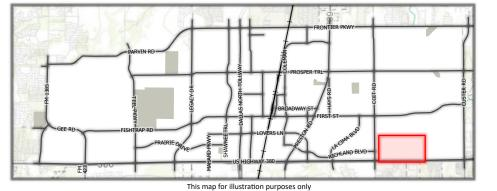
Dominion at Brookhollow

Planned Development

68







ZONE-24-0003

Dominion at Brookhollow

Planned Development

69



PLANNING

То:	Planning & Zoning Commission	Item No. 3b
From:	David Soto, Senior Planner	
Through:	Alex Glushko, AICP, Planning Manager	
Re:	Planning & Zoning Commission Meeting – March 1, 2022	

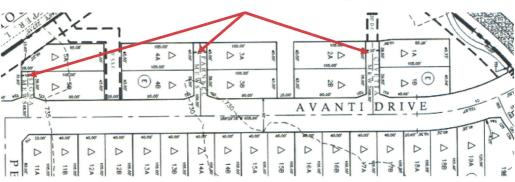
Agenda Item:

Consider and act upon a Preliminary Plat for Dominion at Brookhollow, for 154 townhome lots, and seven (7) HOA/open space lots, on 27.7± acres, located on the west side of Lakewood Drive, north of US 380. The property is zoned Planned Development-111 (PD-111). (D22-0003).

Description of Agenda Item:

Planned Development-111 was approved in September 2021, which allowed for the reallocation and reduction of total townhome lots to 225 located on the subject property. The proposed Preliminary Plat shows 154 townhomes lots and seven (7) HOA/open space lots. The townhome units in this development consist of two (2) attached units per building. Access is provided from Richland Boulevard and Lakewood Drive.

As shown below, ten (10) of the proposed townhome lots do not front on a public street, and instead front on a common area, also known as a mews, which is owned and maintained by the Homeowner's Association. The Subdivision Ordinance requires all lots to front on a public street; however, the ordinance also provides for a waiver to this requirement, either administratively or by Town Council. It is not uncommon for townhome lots to front onto a mews. The existing townhome development located in Windsong Ranch also includes the same condition. Staff is supportive of this request, and is recommending Planning & Zoning Commission approval of the plat, subject to approval of a waiver by the appropriately deemed authority.



HOA Common Area/Mews Frontage

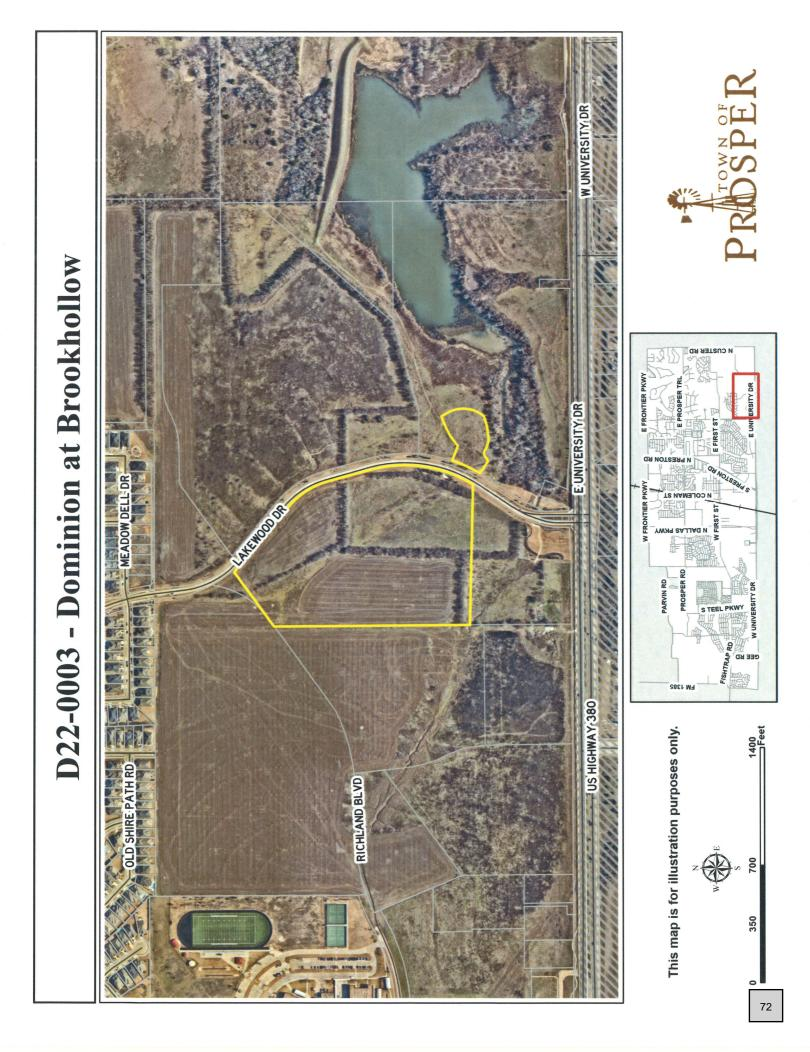
Attached Documents:

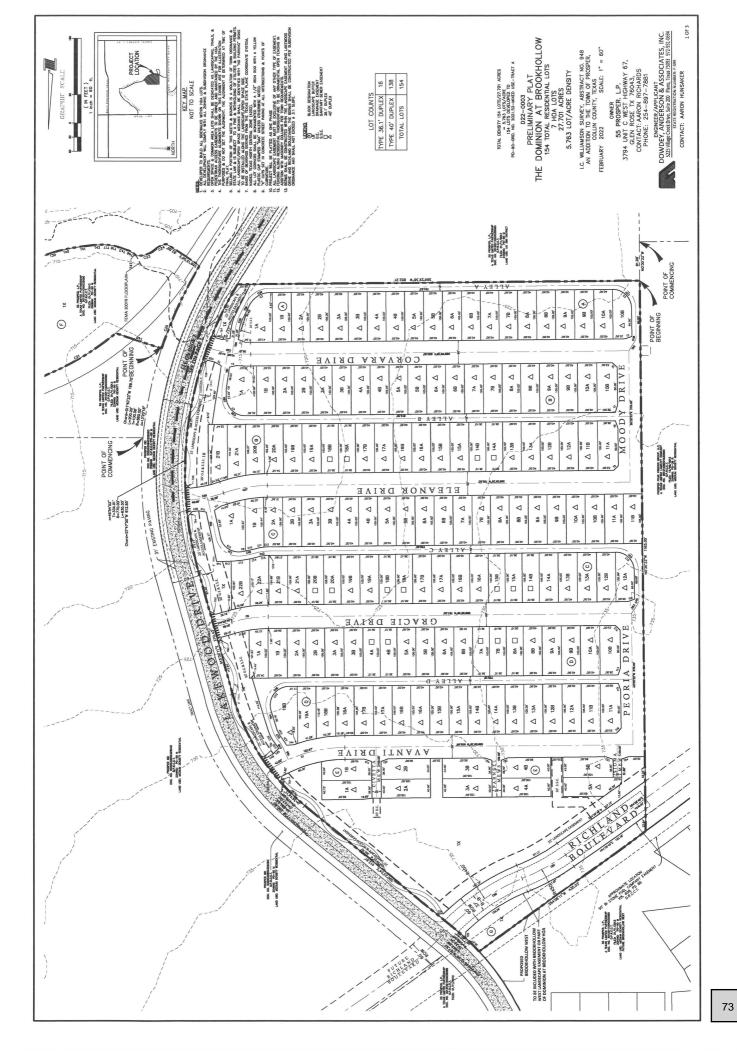
- 1. Location Map
- 2. Preliminary Plat

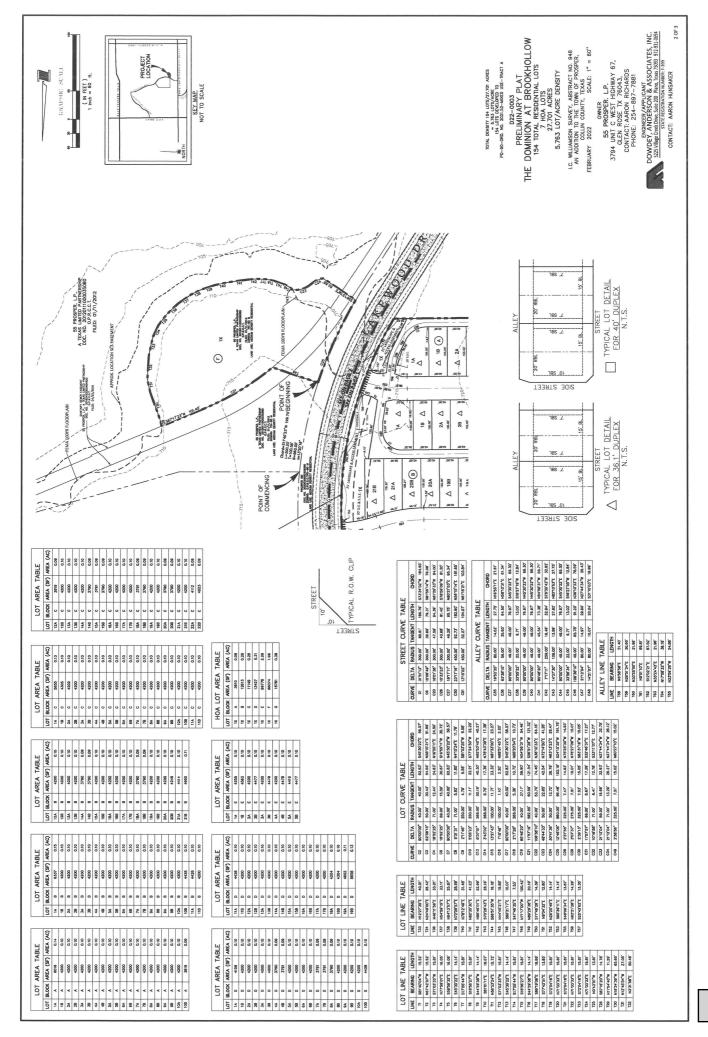
Staff Recommendation:

Staff recommends approval of the Preliminary Plat subject to:


- 1. Approval of a subdivision waiver to allow lots to front on a mews in lieu of a public street.
- 2. Staff approval of all additions and/or alterations to the easements and dedications on the Preliminary Plat, including hike and bike trail easements on open space lots.
- 3. Staff approval of all preliminary water, sewer, and drainage plans.







LIGUL DESERTING 27101 AGES 27101 AGES 27110 AGES 271	International Note: Preserve: No	SURVERIS CETIFIC.IT: NOW ALL MEN BY THESE PRESENTS The I
S 50 x 22 × L = dations of 12.01 (ref Lo s point) ve come to be applied of a curve to the right backy a certeria of 12.01 vert vert in the applied of a curve to the right backy a curve to the applied of a curve to the right backy a curve to the applied of a curve to the right backy a curve to the right back a cur	In concrete extension of opena lists the londonce estimate and envictions have net forth and on which hard on do having on the americal of the participant extension of the served of the participant extension of the p	SIVE of TOXE § CONTY of COLM § BETORE 4. But underlighted a Natury Philic is and for the State of Terms on this day permetly operand the Large More and the analysis when norms is autoritient (is the foregoing electronic and conclusion) that he acculate this some for the purpose and considerations threelin expressed and in the coscilly threen stated. CRUE under my head or of the purpose and considerations threelin expressed and in the coscilly threen stated.
Burger La, recent el las locans in the LC MULABOR STATIC PRISE No. Can Goorgi and a cell bayes of the Next of the Vert of the Vert of Las Darger La, recent el las locans in the LC MULABOR STATIC PRISE No. Can Goorgi and a cell bayes of the Vert of Las COMDITION C. It is another in correr of the Unit of and elements in the Rayes (and course) recent (20.7.C.C.T.) and there its), recent (20.7.C.C.T.) and there its), recent of the Vert of Las COMDITION C. It is another in correr of the Unit of and elements in the Rayes (and course) recent (20.7.C.C.T.) and there its), recent of the And the And the And the Course of the And the And the Course of the And the And the And the Course of the And the And the Course of the And the And the And the Course of the And the And the And the Course of the And the And the And the Course of the And the And the And the Course of the And the And the And the Course of the And	dong, upon, and across seld premises. An unser of the formula fragment, investment of those in a presentation of proper and and a seld the offer of the form of fragment. Taxas. The polic opproved subject to all polithing ordinances, rules, regulations and resolutions of the form of fragmen. Taxas. MMESS, mm fragment the the doy of 2020 20 20 20 20 20 20 20 20 20 20 202020202020	Notery Public in and for the State of Texas
Not necessary, and your cover and institution and and and and and and and and and an	Its General Factors Be Annual Annual	DETIRIATE OF APPROVAL Approval this day of20 by the Planking and Zahing Commission of the Tom of Prosper, Teace.
S 49° 11° 46° v. e dialese et 2300 find to spacific connect S 49° 11° 46° v. e dialese et 2300 find to spacific connect S 49° 11° 47° V. e dialese et 2300 find to spacific connect S 49° 12° 47° v. e dialese et 230° find to spacific connect S 78° 12° 4° v. e dialese et 230° find to spacific connect S 78° 12° 4° v. e dialese et 230° find to spacific connect S 78° 12° 4° v. e dialese et 230° find to spacific connect S 78° 12° 4° v. e dialese et 230° find to spacific connect S 78° 12° 4° v. e dialese et 230° find to spacific connect S 78° 12° 4° v. e dialese et 230° find to spacific connect S 78° 4° v. e dialese et 230° find to spacific connect S 78° 4° v. e dialese et 230° find to spacific connect S 4° v. e diales	strike Gr IEAS § countri Gr IEAS § Gountri Gr II (1996) and the second second second second in the second of the present of the present of the second of the	Toun Servicy Devicement Services Department
N 77 37 % is a diamone 10.10 fm bit to sphill recomm: N 77 47 % is a diamone 11.00 fm bit to sphill recomm: N 74 47 % is a diamone 11.00 fm bit to sphill recomm: N 74 47 % is a diamone 11.00 fm bit to sphill recomm: N 74 47 % is a diamone 11.00 fm bit to sphill recomm: N 74 47 % is a diamone 12.00 fm bit to sphill recomm: Submethy, data provide and N 72 ki 57 ki 57 ki 57 ki 50 km Submethy, data provide and N 72 ki 57 ki Submethy, data provide and N 70 ki bit to sphill recommend and N 72 ki 57 ki 57 ki 57 ki Submethy, data provide and N 70 ki bit to sphill recommend and N 72 ki 57 ki 57 ki 57 ki Submethy, data provide and N 70 ki bit to sphill recommend and S 51 ki 57 ki 57 ki Submethy, data provide and N 70 ki bit to sphill recommend and S 51 ki 57 ki Submethy, data provide and N 70 ki bit to sphill recommend and S 51 ki 57 ki Submethy, data provide and N 70 ki bit to sphill recommend and N 70 ki 10 ki bit to bit to sphill recommend and Submethy data provide and N 70 ki bit to sphill recommend and N 70 ki 10 ki bit to sphill recommend and N 70 ki 10 ki Submethy, data provide 12.00 ki ki to sphill recommend and S 51 ki 20 ki. To shall recommend and P 70 ki Submethy, data provide and S 20 ki ki 10 ki bit so recommend and S 51 ki 20 ki. To shall recommend and S 51 ki 20 ki 20 ki Submethy, data provide and S 20 ki 10 ki 10 ki 50 ki 20 ki 10 ki 10 ki 50 ki 10 ki 10 ki 50 ki 10	Notes Public is not for the State of Taxes	Engineerin Department
		TUTAL DESIGN FOR TAX LOT ACTION ADDRESS TO ADDRESS ADDRES
		CONTACT: AMON HUGANT ACTIVITIES FOR A A STOCKATES, INC. 3237 Mag teef mm, sine 200 Frans, last 7593 371-3312-694 STOTE STOCKATES AND HUMSAKER SOUTICT: AMON HUMSAKER 3 0 F3



MINUTES Regular Meeting of the Prosper Planning & Zoning Commission Prosper Town Hall Council Chambers 250 W. First Street, Prosper, Texas Tuesday, March 1, 2022, 6:00 p.m.

1. Call to Order/ Roll Call

The meeting was called to order at 6:00 p.m.

Commissioners present: Chair Brandon Daniel, Vice-Chair Sarah Peterson, Secretary Mike Pettis, Doug Charles, Sekou Harris (arrived at 6:04 p.m.), Damon Jackson, and Chris Kern.

Staff present: Alex Glushko, Planning Manager; David Soto, Senior Planner; and Evelyn Mendez, Planning Technician.

2. Recitation of the Pledge of Allegiance.

3. CONSENT AGENDA

- 3a. Consider and act upon minutes from the February 15, 2022, Planning & Zoning Commission Regular meeting.
- 3b. Consider and act upon a Preliminary Plat for Dominion at Brookhollow, for 154 townhome lots, and seven (7) HOA/open space lots, on 27.7± acres, located on the west side of Lakewood Drive, north of US 380. The property is zoned Planned Development-111 (PD-111). (D22-0003).
- 3c. Consider and act upon a Site Plan for a multitenant retail/medical office building (Preston Commons), on 1.6± acres, located on the northwest corner of Preston Road and Broadway Street. The property is zoned Retail (R). (D22-0007).
- 3d. Consider and act upon a Final Plat for Preston Commons, Block A, Lot 1, on 1.6± acres, located on the northwest corner of Preston Road and Broadway Street. The property is zoned Retail (R). (D22-0008).
- 3e. Consider and act upon a Site Plan for a Golf Bay at Prosper High School, on 103.0± acres, located on the southwest corner of Frontier Parkway and Victory Way. The property is zoned Planned Development-22 (PD-22). (D22-0012).

Commissioner Kern requested Items 3c. and 3d. be pulled from the Consent Agenda.

Motion by Peterson, second by Charles, to approve Items 3a., 3b., and 3e., subject to staff recommendations. Motion approved 6-0.

Soto: Provided details regarding the Items 3c. and 3d.

Motion by Kern, second by Pettis, to approve the Consent Agenda Items 3c. and 3d., subject to staff recommendations. Motion approved 7-0.

Page 1

REGULAR AGENDA

4. Consider and act upon a Site Plan, Landscape Plan, and Façade Plan for a restaurant with drive-through service (Salad and Go), in the Shops at Prosper Trail development, on 1.1± acres, located on the east side of Preston Road, north of Prosper Trail. The property is zoned Planned Development-68 (PD-68) and Specific Use Permit-39 (S-39). (D22-0011).

Soto: Summarized the request, presented exhibits, and recommended approval.

Motion by Peterson, second by Charles, to approve the Item 4, subject to staff recommendations. Motion approved 7-0.

5. Consider and act upon a Preliminary Site Plan for an office development (CHC Prosper Trail), including Solid Living Screening, on 4.0± acres, located on the north side of Prosper Trail, west of Shawnee Trail. The property is zoned Office (O). (D21-0136).

Soto: Summarized the request, presented exhibits, and recommended approval.

Matt Moore (Applicant): Provided information regarding the proposed development and solid living screening.

Motion by Peterson, second by Kern, to approve the Item 5, subject to staff recommendations. Motion approved 7-0.

6. Consider and act upon a Site Plan for a restaurant (Prosper Wine House), on 0.2± acres, located on the south side of Broadway Street, west of Main Street. The property is zoned Downtown Retail (DTR). (D22-0009).

Glushko: Summarized the request, presented exhibits, and recommended approval.

Michael Lopez (Applicant): Provided information regarding the proposed development and building design.

Motion by Pettis, second by Jackson, to approve the Item 6, subject to staff recommendations. Motion approved 7-0.

7. Conduct a Public Hearing and consider and act upon a request for a Specific Use Permit for a Restaurant with Drive-Through Service, in Victory at Frontier, on 1.6± acres, located on the south side of Frontier Parkway, west of Preston Road. The property is zoned Planned Development-10 (PD-10). (S22-0001).

Soto: Summarized the request, presented exhibits, and recommended approval.

Bobby Mendoza (Applicant): Provided information regarding the proposed request.

Commissioners expressed concern regarding traffic flow and the segmented development of the project overall.

Chair Daniel opened the Public Hearing.

There being no speakers, the Public Hearing was closed.

Motion by Kern, second by Charles, to deny Item 7. Motion failed 3-4. Commissioners Harris, Peterson, Pettis, and Jackson voted in opposition.

Motion by Harris, second by Peterson to approve Item 7. Motion failed 2-4. Commissioners Charles, Kern, Pettis, and Daniel voted in opposition.

Motion by Pettis, second by Daniel, to table Item 7 and continue the Public Hearing to the April 5, 2022 Planning & Zoning Commission meeting, requesting the proposed building be relocated within the development. Motion approved 5-2. Commissioners Peterson and Harris voted in opposition.

8. Conduct a Public Hearing, and consider and act upon a request to amend Planned Development-94 (PD-94), for the Westside Development, on 64.5± acres, northeast corner of US 380 and FM 1385, regarding hotel uses and development standards. (Z22-0001).

Glushko: Summarized the request, presented exhibits, and recommended approval.

Ronald Smith (Mays and Associates): Provided information regarding the proposed request.

Chair Daniel opened the Public Hearing.

There being no speakers, the Public Hearing was closed.

Motion by Pettis, second by Jackson, to approve Item 8, subject to staff recommendations. Motion approved 7-0.

9. Review actions taken by the Town Council and possibly direct Town Staff to schedule topic(s) for discussion at a future meeting.

Glushko: Provided a summary of recent action taken by Town Council.

10. Adjourn.

Motion by Pettis, second by Harris, to adjourn. Motion approved 7-0 at 7:33 p.m.

Evelyn Mendez, Planning Technician

Michael Pettis, Secretary

Page 3